

rova pit

AGROWTH STORY IN A HISTORIC GOLD DISTRICT

Sandstone Gold Project

Western Australia

Site Visit Presentation December 2020

Drilling at Lord Nelson - ongoing

ord Henry

Lord Nelson

www.altometals.com.au ASX | AME

Important Notice



Summary Information

This presentation has been prepared by Alto Metals Limited (the "Company"). This Presentation contains summary information about the Company and its activities which is current at the date of this Presentation. The information in this Presentation is of a general nature and does not purport to be complete nor does it contain all the information which a prospective investor may require in evaluating a possible investment in the Company or that would be required in a prospectus or product disclosure statement prepared in accordance with the requirements of the Corporations Act.

The historical information in this Presentation is, or is based upon, information that has been released to the Australian Securities Exchange (ASX). This Presentation should be read in conjunction with the Company's other periodic and continuous disclosure announcements lodged with the ASX, which are available at www.asx.com.au

Not an offer

This Presentation is not an offer or an invitation to acquire Shares or any other financial products and is not a prospectus, product disclosure statement or other offering document under Australian law (and will not be lodged with ASIC) or any other law. This Presentation is for information purposes only and is not an invitation or offer of securities for subscription, purchase or sale in any jurisdiction. It should not be considered as an inducement to make an invitation or offer with respect to the New Shares. No agreement to subscribe for securities in the Company will be entered into on the basis of this Presentation. This Presentation is provided on the basis that to the maximum extent permitted by law, neither the Company nor its officers, shareholders, related bodies corporate, partners, affiliates, employees, representatives and advisers make any representation or warranty (express or implied) as to the accuracy, reliability, relevance or completeness of the material contained in the document and nothing contained in the document is, or may be relied upon as a promise, representation or warranty, whether as to the past or the future. The Company hereby excludes all warranties that can be excluded by law. The information in this document does not take into account the objectives, financial situation or particular needs of any person. Nothing contained in this document constitutes investment, legal, tax or other advice.

Forward-looking statements

This document may contain certain forward-looking statements. Such statements are only predictions, based on certain assumptions and involve known and unknown risks, uncertainties and other factors, many of which are beyond the Company's control. Actual events or results may differ materially from the events or results expected or implied in any forward-looking statement. The inclusion of such statements should not be regarded as a representation, warranty or prediction with respect to the accuracy of the underlying assumptions or that any forward looking statements will be or are likely to be fulfilled. The Company undertakes no obligation to update any forward-looking statement to reflect events or circumstances after the date of this document (subject to legal disclosure requirements).

Mineral Resources

The references in this Presentation to Mineral Resource estimates for the Sandstone Gold Project were reported in accordance with Listing Rule 5.8 in the following announcements:

(a) Lord Nelson: announcement titled "Alto increases Lord Nelson Resource by 60% to 109,000 ounces at 1.9 g/t Gold" dated 27 May 2020;

(b) Lord Henry: announcement titled: "Maiden Lord Henry JORC 2012 Mineral Resource of 69,000oz." dated 16 May 2017;

(c) Indomitable & Vanguard Camps, Sandstone WA" dated 25 September 2018; and

(d) Havilah & Ladybird: announcement titled: "Alto increases Total Mineral Resource Estimate to 290,000oz, Sandstone Gold Project" dated 11 June 2019.

The Company confirms that it is not aware of any new information or data that materially affects the information included in the previous market announcement noted above and that all material assumptions and technical parameters underpinning the Mineral Resource estimates in the previous market announcement continue to apply and have not materially changed.

Exploration Results

The references in this Presentation to Exploration Results for the Sandstone Gold Project were reported in accordance with Listing Rule 5.7 in the following announcements: 17 Jan-19, 4 Jul-19, 22 Jul-19, 16 Mar-20, 2 Apr-20, 22 Apr-20, 27 May-20, 29 July-20, 29 July-20, 18 Aug-20, 31 Aug-20, 29 Sep-20 and 2 Oct-20.

The Company confirms that it is not aware of any new information or data that materially affects the information included in the previous market announcement noted above.



Alto pursues "ZERO HARM" to employees, contractors, visitors, local community and the natural environment

Mines Safety and Inspection Act (1994) & Mines Safety and Inspection Regulations (1995):

- Alto's Responsibility:
 - To ensure all personnel working with us remain safe and healthy, and ensure all personnel are not exposed to unnecessary risks.

• Your Responsibility:

- Always pay attention to your health and safety
- Always pay attention to the health and safety of others
- Always comply with Alto's health and safety instructions

Follow our instructions at all times
Identify and report any potential hazards at all times
Wear required PPE at all times

No entry if not fit for work (Zero tolerance on alcohol and drugs)

Project Highlights



Sandstone Gold Project (100%), Western Australia

- East Murchison of Western Australia a world class gold province
- Strategic land position of +800km², covering the majority of the Sandstone Greenstone Belt
- Surrounded by multi million ounce gold deposits and producing mines
- Mineral Resource Estimate 6.2Mt @ 1.7 g/t gold for 331,000 ounces
- Excellent recoveries, avg. up to 96% from preliminary testwork
- Multiple high-grade gold results outside the current resource
- Significant exploration upside with limited drilling below 100m
- Well funded and a **30,000m drill program underway**
- Numerous greenfield and brownfield exploration prospects
- Strong corporate interest with a number of recent takeover offers

Sandstone Gold Project has produced over 1.3 Moz gold since the 1890's

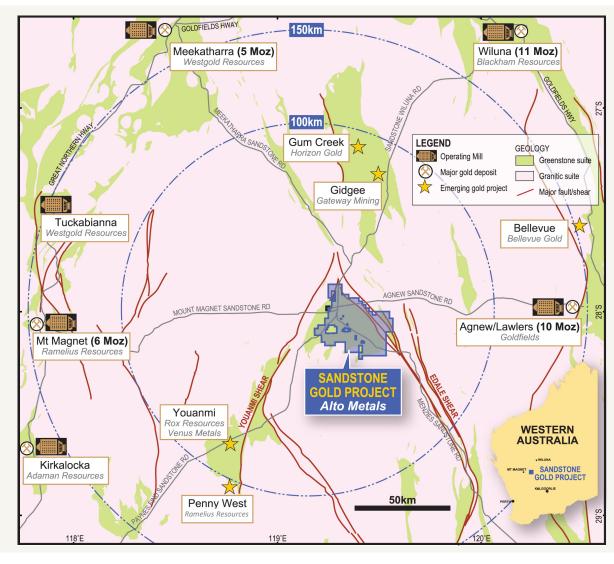
Historical focus was on near surface oxide material

Very little drilling below 100m depth

Indicated & Inferred Mineral Resource Estimate of 331,000 oz @ 1.7 g/t gold

World class address

Surrounded by multi-million ounce deposits and operating mills





• Western Australia – globally one of the best mining jurisdictions

• World class gold field

- Orogenic gold
- +800 km² Greenstone Belt
- 100% tenement ownership

Major Producing Mines

- Agnew (Goldfields)
- Mt Magnet (Ramelius)
- Big Bell (Westgold)

Excellent infrastructure

- Sealed highway to project
- Grid power, water
- Mobile coverage
- Flights to Mt Magnet
- Located between the Youanmi and Edale Shear Zones

Site Visit – Excellent Accessibility

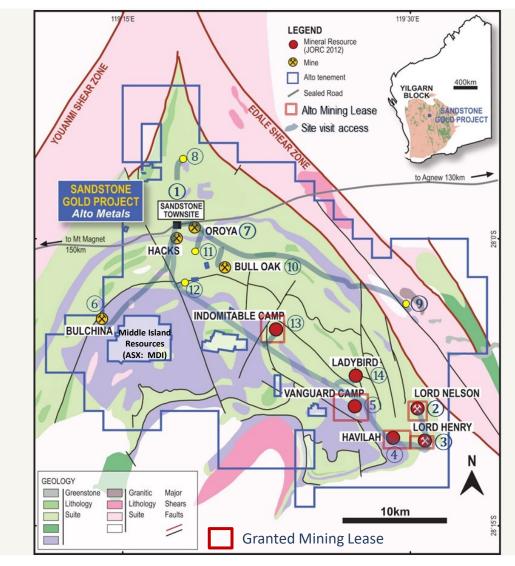


DAY 1

- WELCOME AND SITE INDUCTION
- \circ TOWN OF SANDSTONE (1)
- LD NELSON PIT 2
- LD HENRY PIT ③
- HAVILAH PIT ④
- VANGUARD CAMP (5)
- BULCHINA PIT 6
- OROYA PIT ⑦

DAY 2

- SANDSTONE NTH (8)
- CHANCE (9)
- BULL OAK PIT 🔟
- LONDON BRIDGE (11)
- STATE BATTERY (12)
- INDOMITABLE CAMP 13
- LADYBIRD (14)



Lord Nelson




- Current pit down to ~90m below surface
- 207koz gold produced (4.6g/t Au) Troy 2005-2007, 2009-2010)
- ~ 5.0 :1 Strip Ratio (3.8Million m³)
- Mineral Resource 109koz Gold (1,820kt @ 1.9g/t Au)
- EDALE SHEAR ZONE and related splays / cross cuts

OLD MINE SITE AREA, STAY SAFE !

- Granodiorite / Ultramafic contact
- High grade Orion Lode Discovery
- Oxide & Transitional zone, incl.
 - SRC191 29m @ 3.5g/t Au from 49m
- Primary zone, incl.

SRC176 16m @ 5.2g/t Au from 240m Incl. 3m @ 13.5g/t Au from 240m

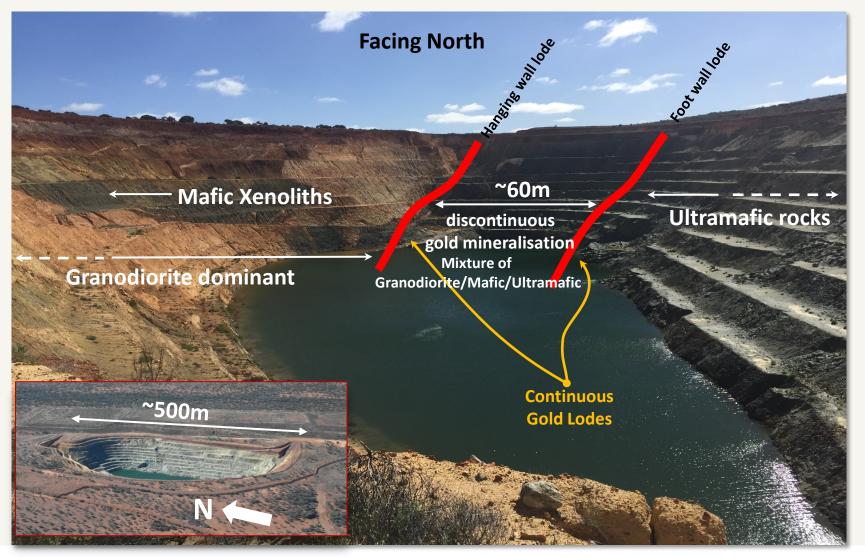




LOOKING EAST

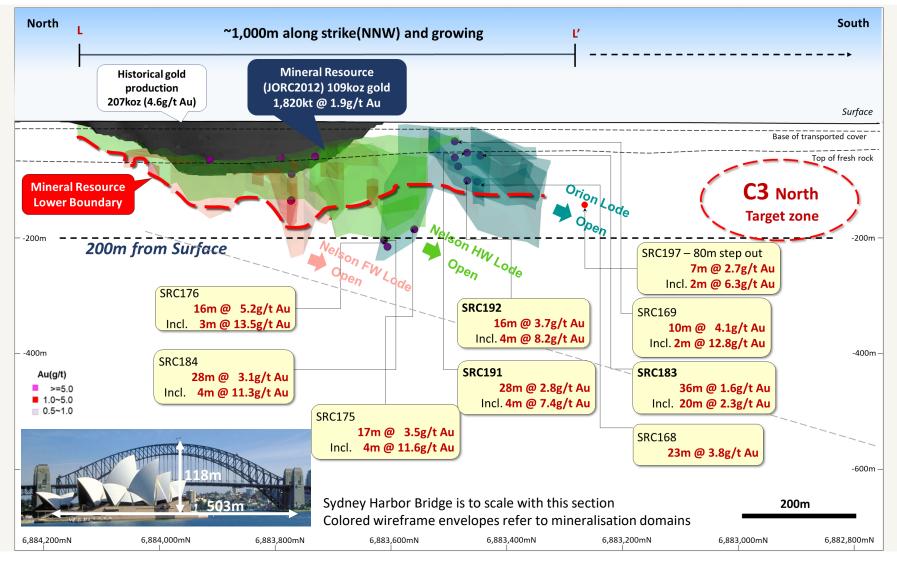
Lord Nelson Open Pit





Lord Nelson Long Section (+/-200m window)

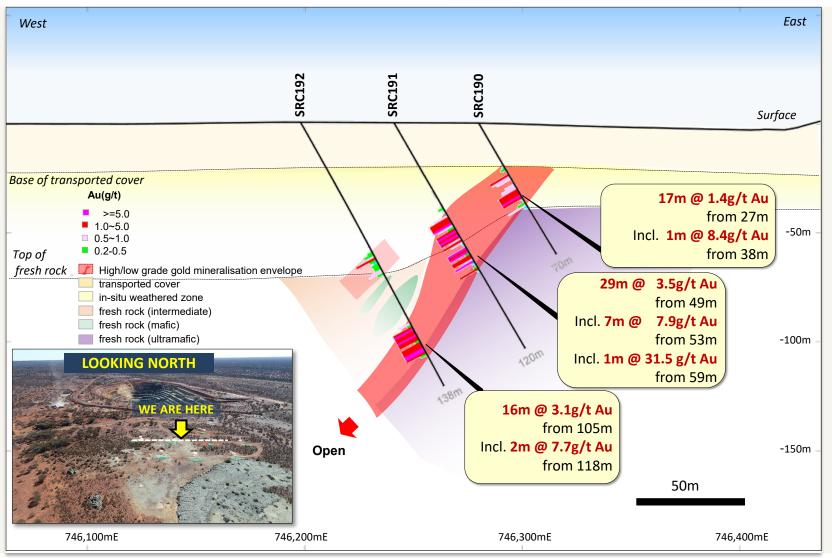




Orion Lode Section 6,883,470mN



Shallow mineralisation



Lord Henry



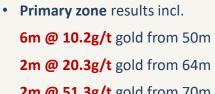
LEGEND

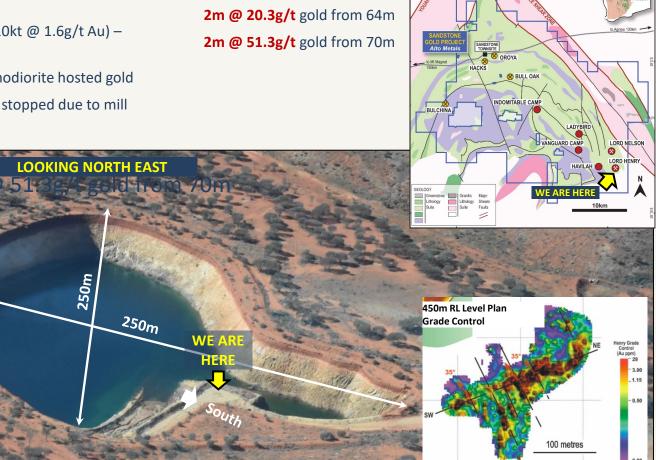
 Mineral Resour (JORC 2012)
Mine
Alto tenement

Sealed Road

- Current pit down to ~50m below surface
- 48koz gold produced (3.6g/t Au) Troy (2005-2007), Strip Ratio ~ 3.8:1
- Mineral Resource 69koz Gold (1,310kt @ 1.6g/t Au) Alto (Refer to Table 1)
- NE- NW structure intersection, granodiorite hosted gold
- Shallow weathering profile (mining stopped due to mill capacity)
 OLD MINESITE AREA, STAY SAFE !

SE





Refer to Troy Resources ASX release dated 21 May 2007

~180m

I OOKING NORTH FAST

NW

Site Visit Presentation – December 2020 |

ASX release dated 21 May 2007

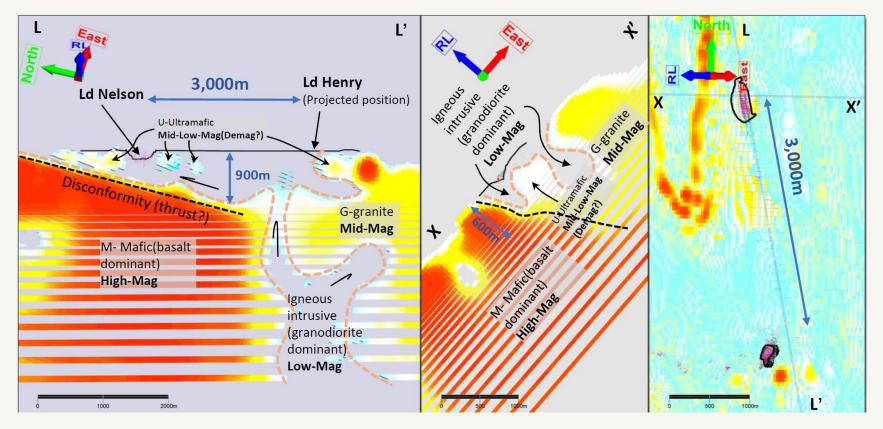
Refer to TRY

Lords' corridor - exploration model



Sandstone – an underexplored greenstone belt

The Lord Nelson and Lord Henry deposits are hosted predominantly within a granodiorite intrusion with sheared remnant ultramafic layers (deposition of high grade gold plates on the contact zone (granite / ultramafic). The Granodiorite intruded preexisting disconformity (contract/thrust which represents the contact zone between the high-mag basaltic package and the Archean granite (Diemals Dome) in the southern part of the Sandstone Gold Project. High-grade, shallowly plunging shoots are interpreted to be controlled by the pre-existing disconformity (thrust).

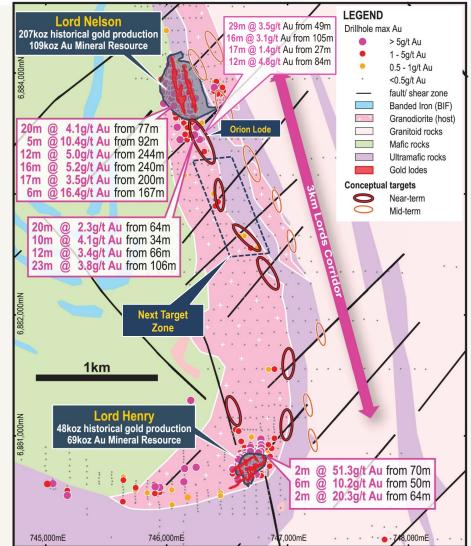


Much bigger system... How many more Lords?



Potential multiple lode system along a 3km corridor

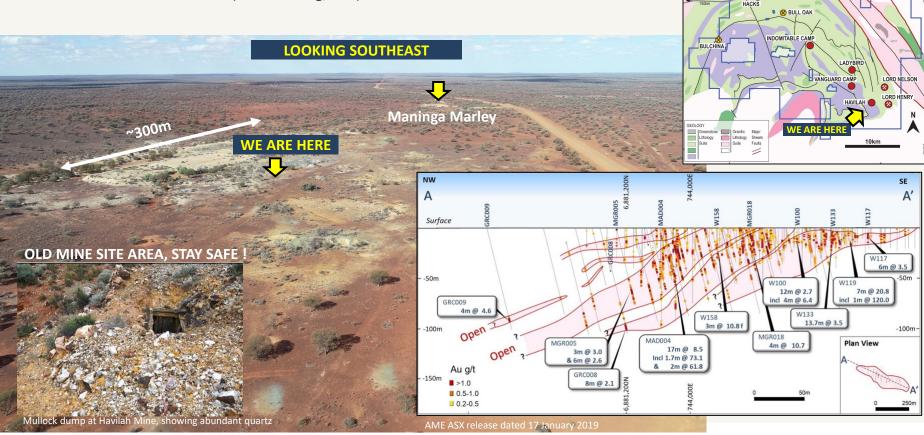
- Initial phase of 5,000m of RC drill program underway to the 'Next Target Zone' south of the new Orion discovery
- Alto intends to test for potential 'Lord's style' repeat targets along the entire +3km of the Lords' Corridor
- Overall 30,000m RC program planned to test
 - Lords' Corridor
 - Primary high-grade mineralisation beneath Lord Nelson and Orion Lode
 - Numerous regional targets within the Alpha Domain target area



Havilah

High-grade gold mineralisation

- Old underground workings (~ 120m below surface, between 1904-1929)
- Havilah produced 34koz gold (21.8g/t Au)¹ largely focused on the high-grade footwall zone
- Mineral Resource 20koz Gold (371kt @ 1.7g/t Au)



Refer – Dept Mines & Petroleum Report 1954
AME ASX release dated 17 January 2019



 Mineral Resources (JORC 2012)

Alto tenemer

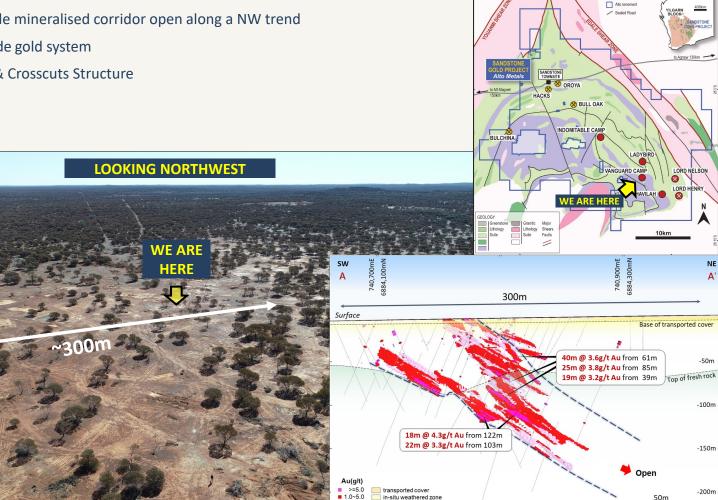
OROYA

Sealed Road

Vanguard Camp

High-grade gold system

- Mineral Resource 50koz Gold (856kt @ 1.8g/t Au) ٠
- 1.2km long x 600m wide mineralised corridor open along a NW trend ٠
- Multiple lode high-grade gold system ٠
- Sill dolerite package & Crosscuts Structure ٠
- Late intrusions? ٠



0.5~1.0

fresh rock



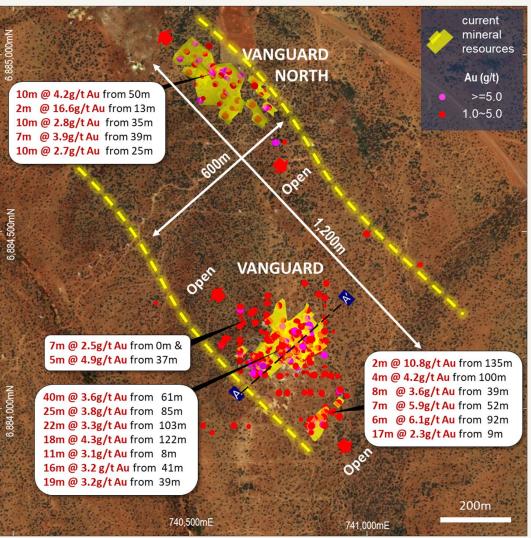
LEGEND Mineral Resource (JORC 2012)

🛞 Mine

Vanguard Camp

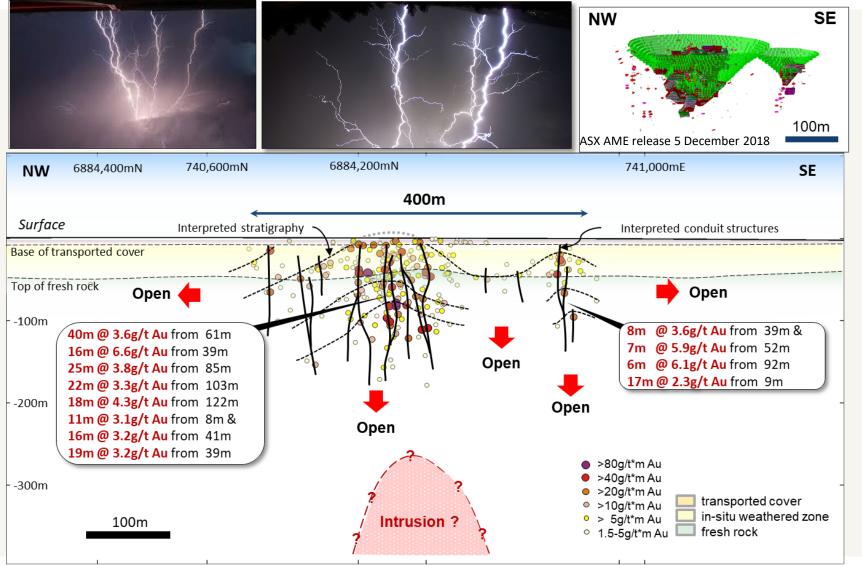


- Mineral Resource Estimate (JORC 2012) 856kt @ 1.8g/t gold for 50,000oz
- 1,200m long x 600m wide gold corridor
- Mineralisation <u>open</u> along NW trend
- Drill results include:
 - 11m @ 3.1g/t gold from 8m
 - 16m @ 3.2g/t gold from 41m
 - 10m @ 4.2g/t gold from 50m
 - 40m @ 3.6 g/t gold from 61m
 - 25m @ 3.8 g/t gold from 85m
 - 22m @ 3.3g/t gold from 103m
 - 18m @ 4.3 g/t gold from 122m



Vanguard Geological Model (Schematic)





Bulchina

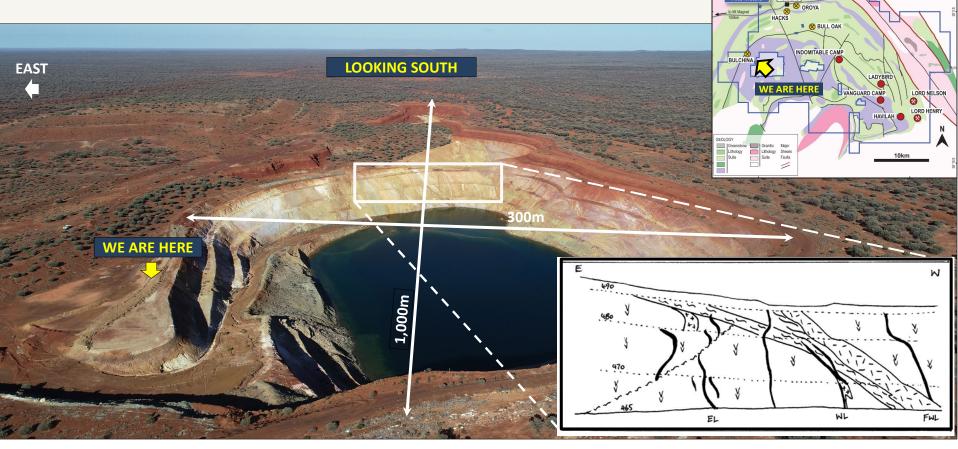


LEGEND

 Mineral Reso (JORC 2012)
Mine
Alto tenemeni

Multiple lode high-grade gold deposit

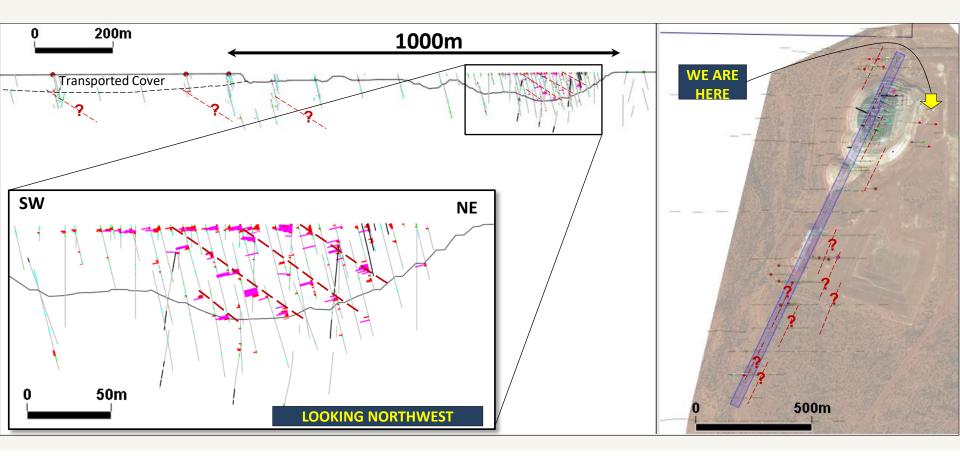
- Current pit down to ~100m below surface (Oxide Zone)
- ~250koz gold produced (3.4g/t Au) Troy 1999-2005) (TRY ASX 10/12/2007)
- 1.98Mt material processed (TRY ASX 10/12/2007)
- YOUANMI SHEAR ZONE
- Multiple lode high-grade gold deposit
- Mafic Ultramafic contact zone ?
- Porphyritic Intrusions ?



Bulchina



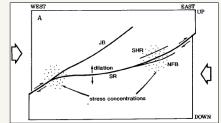
- Targeting
 - NORTH-EAST TRENDING and PLUNGING for targeting (south of the pit area with transported cover)
 - NE trending parallel zones

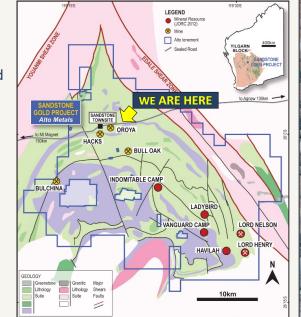


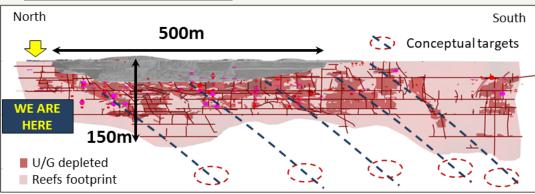
Oroya



- Current pit down to ~60m below surface (Oxide Zone)
- Pre-1918, ~223koz gold produced (16.5g/t Au) , Underground mined to +150m below surface.
- 1994-1996 ~25koz gold produced (2.3g/t Au), Herald Open pit N-S trending and west dipping Thrust
- Quartz reefs style mineralisation
- South plunge shoots to target









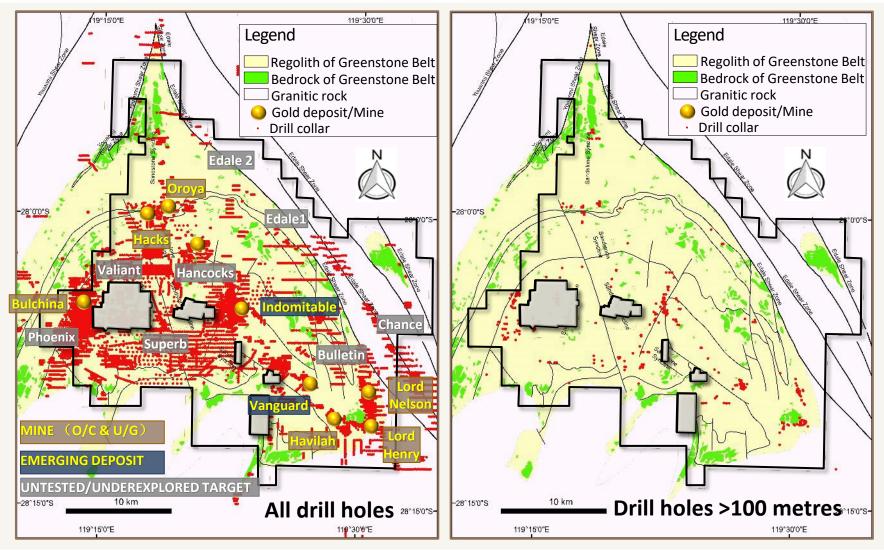
Site Visit Presentation – December 2020 | 20

Refer AME ASX release 13 June 2018 titled 'Alto reviewing Oroya Black Range Mine, Sanstone, WA' for further details

Historical drilling just scratched the surface...



Multiple targets - Majority of historic drilling was less than 100m vertical depth



Resource Estimate Sandstone Gold Project



Independent JORC 2012 Resource Estimate

Deposit	Category	Reporting cut-off (g/t Au)	Tonnage (kt)	Grade (g/t Au)	Contained Gold (oz)
Lord Henry	Indicated	0.8	1,200	1.6	65,000
TOTAL INDICATED			1,200	1.6	65,000
Lord Henry	Inferred	0.8	110	1.3	4,000
Lord Nelson	Inferred	0.8	1,820	1.9	109,000
Indomitable Camp Vanguard Camp	Inferred	0.3 - 0.5	2,580	1.5	124,000
Havilah & Ladybird	Inferred	0.5	510	1.8	29,000
TOTAL INFERRED			5,020	1.7	266,000
TOTAL INDICATED & INFERRED			6,220	1.7	331,000

For reporting purposes at a high level, totals have been rounded. Rounding may result in some slight discrepancies in totals reported.

There is a low level of geological confidence associated with Inferred Mineral Resources and there is no certainty that further exploration work will result in the conversion of all Inferred Mineral Resources to Indicated Mineral Resources.

All material assumptions and technical parameters underpinning the 2017, 2018, 2019 and 2020 JORC (2012) Mineral Resource estimates continue to apply and have not materially changed since last reported.



Thanks for visiting



Site Visit Presentation – December 2020