

30 October 2013

SEPTEMBER 2013 QUARTERLY ACTIVITIES REPORT

ASX Symbol: ENT

Level 1, 640 Murray Street PO Box 992 West Perth 6872 Western Australia

Phone: +61 8 9436 9200 Facsimile: +61 8 9436 9220 www.enterprisemetals.com.au

BOARD OF DIRECTORS

Dr Jingbin Wang Chairman

Mr Dermot Ryan Managing Director

Ms Anna Mao
Non-Executive Director

Mr Paul Hallam
Non-Executive Director

Dr Allan Trench Non-Executive Director

Mr Damian Delaney CFO/Company Secretary

PROJECTS

Copper/Gold

Doolgunna

Wattagee

Nickel/Copper

Fraser Range Burracoppin

Gold

Darlot

Yalgoo

Wattagee

Iron Ore

Earaheedy

Burracoppin

CURRENT ISSUED CAPITAL

Shares on Issue 213,220,776
Shares Quoted 213,220,776
Listed Options Nil
Unlisted Options 43,600,000

HIGHLIGHTS

Fraser Range Nickel Project

- Awaiting Department of Mines and Petroleum approval for Program of Work (POW) for RC drilling at Plato, Heart, Highway and McPhersons prospects.
- ➤ Native Title heritage clearance surveys planned for above proposed drill areas.

Doolgunna Gold/Base Metals Project

- Follow up gravity surveys planned over ground EM/geochemical anomalies to finalise location of RC drillholes.
- Geochemical analysis of previously collected regional maglag samples highlights areas prospective for copper-gold within Doolgunna Graben sediments and along Southern Boundary Fault.

Other

- Review of projects and tenement expenditure commitments in progress.
- Farm-out and JV opportunities identified for several non-core projects.

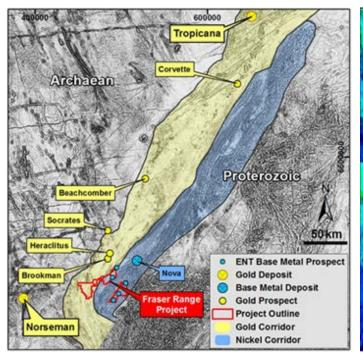
CORPORATE

- > \$1.2M cash at 30 September 2013.
- ➤ Excludes \$450,000 awarded to the Company under the Royalties for Regions Co-funded Government Industry Drilling Program. Doolgunna, Earaheedy and Wattagee Projects each awarded up to \$150,000 for co-funded drilling.

SUMMARY OF EXPLORATION ACTIVITIES

FRASER RANGE PROJECT

The Fraser Range Project covers 594km² and is considered prospective for gold and copper/nickel/PGE mineralisation. The gravity images below clearly distinguish the prospective "nickel corridor" from the "gold corridor", and suggest that the southern portion of the Fraser Range Orogenic Complex hosts significantly more mafic/ultramafic material.



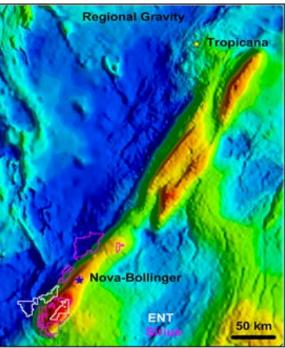


Figure 1. Fraser Range Location Plan

Figure 2. Regional Gravity Image

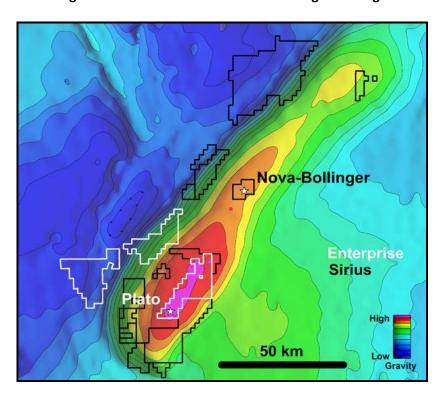


Figure 3. Detail - Gravity Image over southern Fraser Orogenic Complex

During the Quarter, planning advanced for RC drilling programs at Plato, Heart, Highway and McPhersons prospects.

The Company is still awaiting approval from Department of Mines and Petroleum for a Program of Work (POW) for RC drilling at Plato, Heart, Highway and McPhersons prospects.

DOOLGUNNA PROJECT

The Doolgunna Project covers 1,100km² and is located approximately 110km northeast of Meekatharra. The Company is searching for copper/gold rich massive sulfide ore deposits within the Narracoota Formation volcanics, approximately 13 km southwest of Sandfire Resources NL's DeGrussa copper mine, and is also searching for sediment hosted (SEDEX) copper deposits within the Proterozoic sediments flanking the Archaean Goodin Dome.

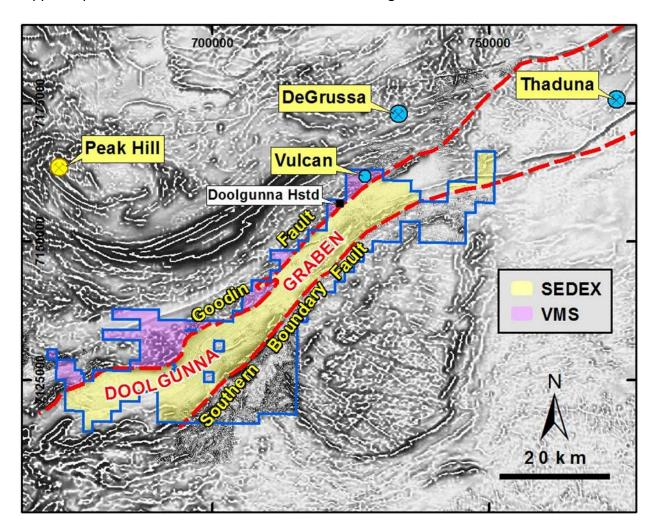


Figure 4. Magnetic Image showing Areas Prospective for SEDEX and VMS Mineralisation

The key parameters of the SEDEX style economic model are:

- Ore-controlling factors: Structural control, NW striking cross-cutting intersection of NEstriking Goodin and SBF faults.
- Mineralisation source and fluids: Cu sourced from mafic volcanic, fluids medium-low temperature hot brine, heated by Archaean granite due to decay of radioactive elements.

• **Prospecting indicators**: NE-striking Goodin and SBF faults, with major NW-striking cross cutting faults, associated with geochemical anomalies (W, Sn, Mo, Bi, Sb, Te) enrichment on surface and Cu(Zn) depletion at surface.

Ground EM surveys, following up the Spectrem ²⁰⁰⁰ airborne EM anomalies, located two high priority bedrock conductors (A & B).

The Company has re-analysed historical 1km x 1km spaced "mag-lag" pulp samples for a wide range of base metals and pathfinders. The image processed multi-element geochemical data highlights areas prospective for copper-gold within Doolgunna Graben sediments and along the Southern Boundary Fault. EM anomalies A & B are associated with anomalous W, Sn, Mo, Bi, Te & Sb in mag-lag samples. The tellurium and bismuth images (refer Figures 5 & 6) are examples of this association.

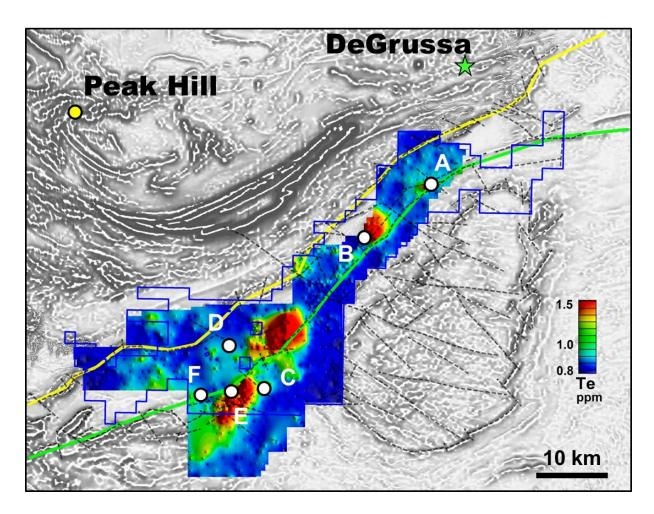


Figure 5. Magnetic Image showing EM targets A to F and Associated Tellurium Geochemistry

Note: Details of the mag-lag sampling methodology and analysis are contained in the back of this report in Appendix 1.

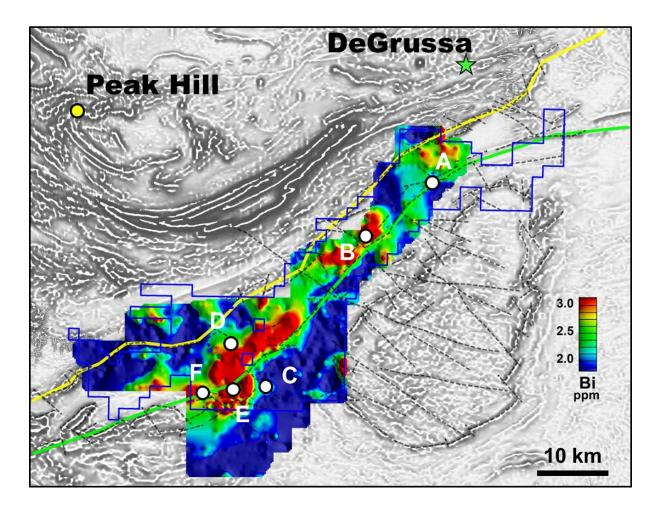


Figure 6. Magnetic Image showing EM targets A to F and Associated Bismuth Geochemistry

The Company has plans to follow up these anomalies with further geochemistry and gravity surveys in late 2013 in order to prioritise RC drill targets.

CORPORATE

No significant corporate activity during the Quarter.

Note, that the Company is the registered holder of 13,500,000 ordinary shares in Enterprise Uranium Limited (ASX:ENU) which represents a 19.77% interest in Enterprise Uranium.

CASH POSITION

Cash position at 30 September 2013 was \$1.2 million.

Dermot Ryan Managing Director

Contact: Telephone: 08 9436 9200 Facsimile: 08 9436 9220 Email: admin@enterprisemetals.com.au

Competent Persons Statements

The information in this report that relates to Exploration Results and Mineral Resources is based on information compiled by Mr Dermot Ryan, who is employed as the Managing Director of the Company through geological consultancy Xserv Pty Ltd. Mr Ryan is a Fellow of the Australasian Institute of Mining & Metallurgy, a Fellow of the Australian Institute of Geoscientists and has sufficient experience of relevance to the styles of mineralisation and the types of deposits under consideration, and to the activities undertaken, to qualify as a Competent Person as defined in the 2004 Edition of the Joint Ore Reserves Committee (JORC) Australasian Code for Reporting of Exploration Results, Mineral Resources and Ore Reserves. Mr Ryan consents to the inclusion in this report of the matters based on information in the form and context in which it appears.

The information in this report that relates to Geophysical Exploration Results is based on information compiled by Mr Bill Robertson, who is the Principal of geophysical consultancy Value Adding Resources Pty Ltd. Mr Robertson is a Member of the Australian Institute of Geoscientists and has sufficient experience of relevance to the styles of mineralisation and the types of deposits under consideration, and to the activities undertaken, to qualify as a Competent Person as defined in the 2004 Edition of the Joint Ore Reserves Committee (JORC) Australasian Code for Reporting of Exploration Results, Mineral Resources and Ore Reserves. Mr Robertson consents to the inclusion in this report of the matters based on information in the form and context in which it appears.

APPENDIX 1

Mag-lag Geochemical Analysis

During the period 2001 – 2003, regional 1km x 1km spaced "mag-lag sampling" was carried out over the project area. The samples were submitted to Ultra Trace Pty Ltd of Canning Vale, W.A. and after sorting and drying, samples were pulverized and then exposed to concentrated hydrochloric acid to extract moderately bound elements (partial extraction methodology) and analysed for a limited range of elements by ICPMS and ICPOES methods. (Au, Ag, As, Pt, Ta, Ba, Cr, Cu, Fe, Zn, Hg)

Subsequently, the pulps from these samples were retrieved from storage and submitted to Actlabs Pacific Pty Ltd, Redcliffe W.A. for analysis of an expanded suite of 61 elements. Samples were pulverized prior to a total digest (four-acid) and determination of the elements listed below using ICP-MS and ICP-OES methods. Analysed elements were: Ag, Al, As, Ba, Be, Bi, Ca, Cd, Ce, Co, Cr, Cs, Cu, Dy, Er, Eu, Fe, Ga, Gd, Ge, Hf, Hg, Ho, In, K, La, Li, Lu, Mg, Mn, Mo, Na, Nb, Nd, Ni, P, Pb, Pd, Pr, Pt, Rb, Re, S, Sb, Sc, Se, Sm, Sn, Sr, Ta, Tb, Te, Th, Ti, Tl, Tm, U, V, W, Y, Yb, Zn, Zr.

Mag-lag Sampling Methodology

- Sample sites were planned on a square 1km x 1km grid, and then located with GPS receiver.
- The regolith landform setting was recorded.
- The proportions of the main lag types, Eg. highly ferruginous (including magnetic and non magnetic); ferruginised lithic; lithic; quartz; calcrete; other, and grain size were recorded.
- Lag was swept up with a plastic dust pan and brush over about a 5 m diameter area. (for ~ 2 kg sample).
- Coarse pebbles, sticks, etc (greater than 1 or 2 cm) were swept out on to a plastic sheet and any
 organic material was removed.
- Two magnetic susceptibility readings were recorded.
- A hand held magnet inside a plastic bag was used to collect the magnetic fraction (between 50-100gms).

PROJECT LOCATIONS WESTERN AUSTRALIA 30 SEPTEMBER 2013

