

**ABN** 96 095 684 389

WEBSITE www.lanthanein.com

14 December 2022

# High Grade REE and Niobium Confirmed at Lyons

- Over 1km strike length of economic TREO mineralisation intersected and remains open
- Extremely high Neodymium and Praseodymium grades make up to 55% of Total Rare Earth Oxides (TREO), more than 3 times the world average<sup>1</sup>
- Significant Niobium intersections on margins of Lyons Magnetic Intrusive Complex, related to carbonatites under cover to be drill tested in Q1, 2023
- Widths of main ironstone REE mineralisation intersected at Lyons prospects are 1 – 5m thick, analogous to Hastings Technology Metals main REE deposits Simons Find, Frasers and Bald Hill ~2.5km away<sup>1</sup>. Significant intercepts include;
  - LYRC047: 5m at 0.69% TREO from 20m, <u>including 2m at 1.06% TREO</u> (41% NdPr:TREO) from 21m
  - LYRC036: 3m at 0.82% TREO from 30m, <u>including 1m at 1.67% TREO</u> (55% NdPr:TREO) from 31m
  - LYRC018: 3m at 0.57% TREO from 6m, <u>including 1m at 1.11% TREO (51%</u> <u>NdPr:TREO) and 0.79% Nb<sub>2</sub>O<sub>5</sub> from 8m</u>
  - LYRC039: <u>1m at 1.01% TREO (53% NdPr: TREO) from 49m</u>
  - LYRC025: <u>1m at 0.71% TREO (47% NdPr:TREO) and 1.20% Nb<sub>2</sub>O<sub>5</sub> from 34m
    </u>
- Carbonatite targets and kilometre scale potential ironstones undercover still to be drill tested
- Further assay results expected over December and January

Mr Brian Thomas, Lanthanein Technical Director commented "The high grade REE results returned in drilling has exceeded our expectations, demonstrating economic REE mineralisation from outcrop extending over 1km strike at Lyons 12 and 13, with high grade REE mineralisation remaining open at depth and along strike. We are extremely pleased with the exceptionally high NdPr component, more than 3 times the world average, giving these ironstones of significant economic value."

"In under a year since acquiring the Lyons project we have discovered multiple outcropping ironstones and completed the first ever drill program on the tenement, confirming that outcropping ironstones are mineralised with REE at multiple prospects and remain open at depth and along strike. With significant drill programs planned for 2023, we are well positioned to continue to build on our discoveries made to date and hopefully add further new discoveries. We are yet to drill test



**ABN** 96 095 684 389

WEBSITE www.lanthanein.com

multiple targets such as the large-scale ferrocarbonatite targets. We were recently awarded a \$200,000 government EIS funding support, and plan to test the very interesting geophysical targets under shallow cover that extend over multiple kilometres mirroring Dreadnought Resources ironstone and carbonatite discoveries at Yin and Sabre."

"The encouraging results from Lyons 27 opens up the northwest area of the tenement, with recent field sampling identifying additional outcropping ironstones along strike. There are an exciting pipeline of drill targets for 2023 and we look forward to continuing to prove up the Gascoyne region's significance as a major Australian REE producing region alongside Dreadnought and Hastings Technology Metals."

**Lanthanein Resources Ltd** (ASX: LNR) (**Lanthanein** or the **Company**) is pleased to announce assay results from the recent drilling completed at the Lyons Rare Earths Project in Western Australia (**Lyons Project**). The drill program targeted high-grade rare earth mineralisation discovered at the outcropping ironstones at Lyons 11, 12, 13 and 27 (Figures 6 and 7).

Significant drill programs are planned for 2023 to step out and infill known REE mineralisation for resource estimation in H2, 2023. Geophysical review of magnetic and radiometric surveys flown by the Company has highlighted multiple areas of interest under shallow cover, yet to be tested. The highest priority targets are the high magnetic curvilinear trends which show a similarity to Dreadnought Resources Yin and Sabre discoveries. The Company recently received \$200,000 in funding from the Department of Mines Industry Regulation and Safety (DMIRS) to investigate potential for large tonnage REE carbonatites similar to Lynas Corporation's Mount Weld deposit in Western Australia.

Assay results will continue to be received over December and January with approximately 70% of results received at present.

# RC Drilling Assay Results (LYRC001 to LYRC053):

The Company's recent maiden drilling program (refer to ASX Announcement dated 21 October 2022) completed a total of 53 Reverse Circulation drillholes (Table 2) for 3,510m drilled, at an average depth of 66m.

Significant intersections (Table 1) at the Lyons 12 and 13 prospects (Figure 1) include:

- LYRC036: 3m at 0.82% TREO from 30m, including 1m at 1.67% TREO (55% NdPr:TREO) from 31m (Figure 2)
- LYRC018: 3m at 0.57% TREO from 6m, including 1m at 1.11% TREO (51% NdPr:TREO) and 0.79% Nb<sub>2</sub>O<sub>5</sub> from 8m (Figure 3)
- LYRC039: 1m at 1.01% TREO (53% NdPr: TREO) from 49m (Figure 4)
- LYRC025: 1m at 0.71% TREO (47% NdPr:TREO) and 1.20%  $Nb_2O_5$  from 34m

Significant intersections (Table 1) at the Lyons 27 prospect (Figure 7 and 8) include:

- LYRC047: 5m at 0.69% TREO from 20m, including 2m at 1.06% TREO (41% NdPr:TREO) from 21m (Figure 6)
- LYRC048: 2m at 0.22% TREO (43% NdPr:TREO)
- LYRC045: 1m at 0.21% TREO (38% NdPr:TREO)
- Assay results are still pending for 5 of the six holes drilled at Lyons 27 (Table 2)

Potential remains for further discoveries of ironstones and carbonatites (Figures 5, 6) within the Company's tenure where no historical REE exploration has occurred.

NEIN

**ABN** 96 095 684 389

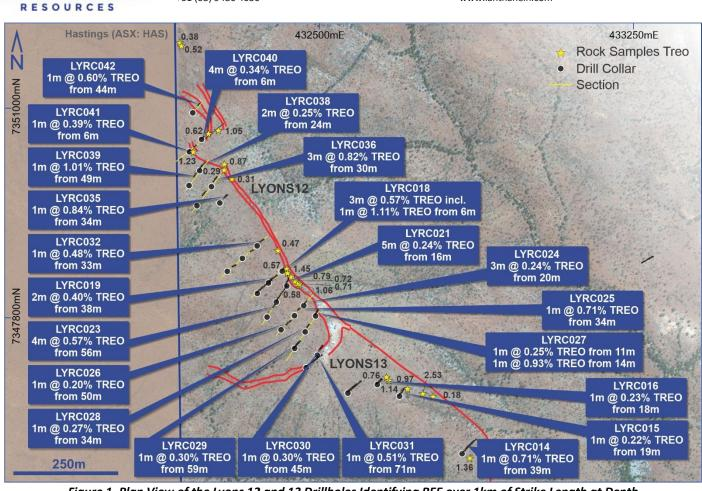


Figure 1. Plan View of the Lyons 12 and 13 Drillholes Identifying REE over 1km of Strike Length at Depth

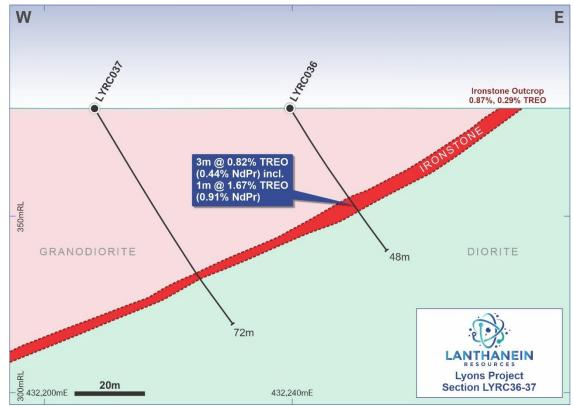


Figure 2. Cross Section LYRC36-37 at Lyons13 Project (NB: assays pending for LYRC037)

NEIN

RESOURCES

**ABN** 96 095 684 389

WEBSITE

www.lanthanein.com

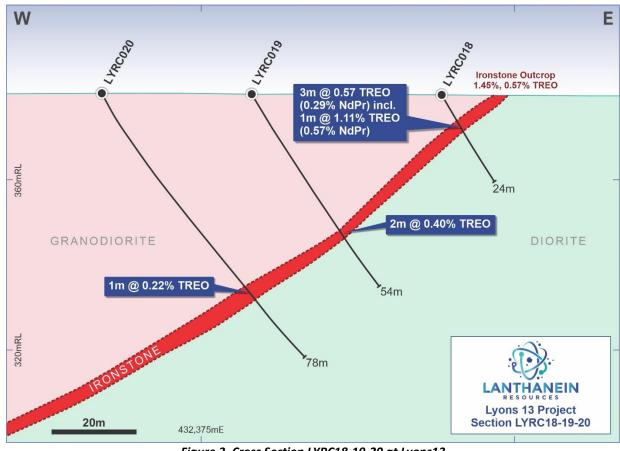


Figure 3. Cross Section LYRC18-19-20 at Lyons13

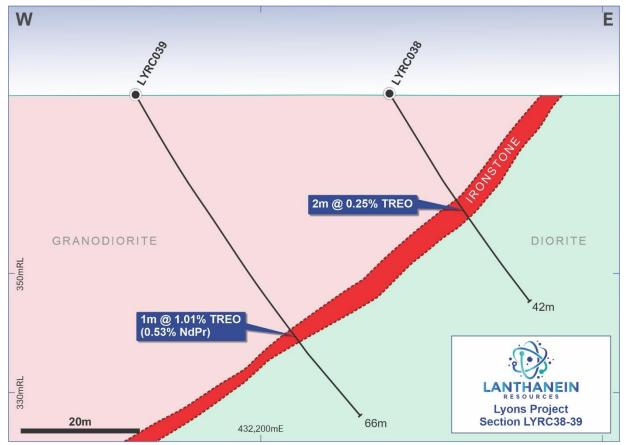


Figure 4. Cross Section LYRC38-39 at the Intersection at Lyons12



**ABN** 96 095 684 389

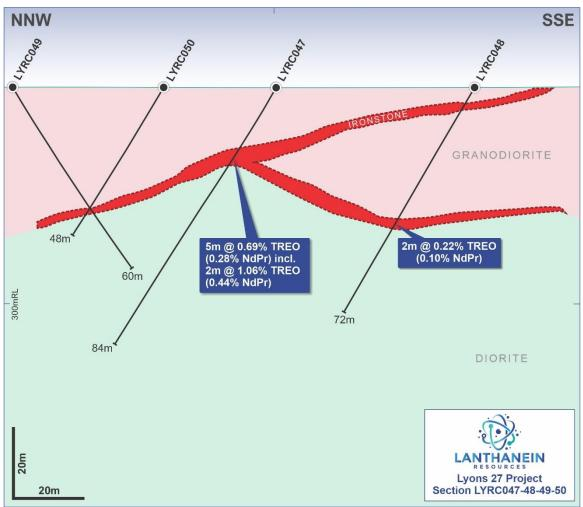


Figure 5. Cross Section LYRC47-48-49-50 at Lyons27



ABN

96 095 684 389

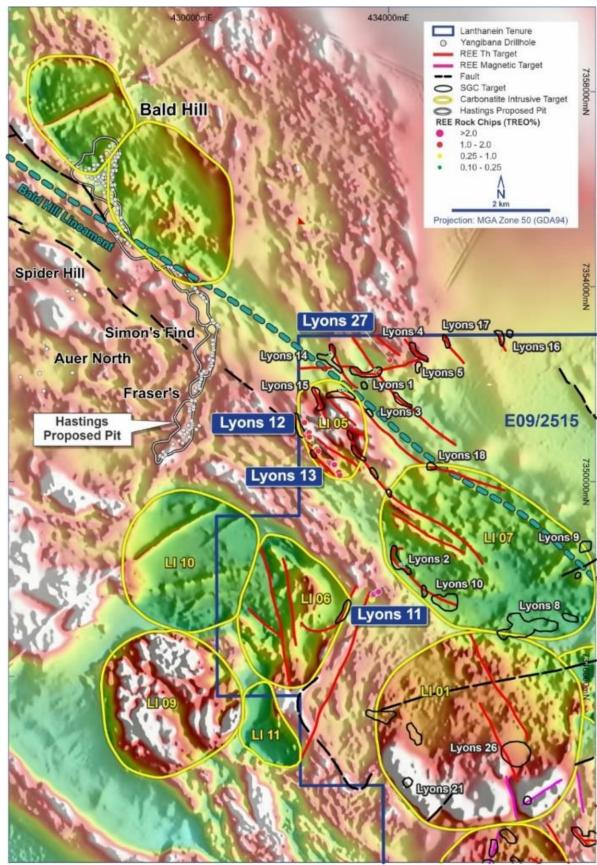


Figure 6. Interpreted intrusives with RTPVD1 filtered magnetics imagery, highlighting relationship with rare earth mineralisation at Hastings, and target areas on Lanthanein's Lyons Project.



**ABN** 96 095 684 389

WEBSITE www.lanthanein.com

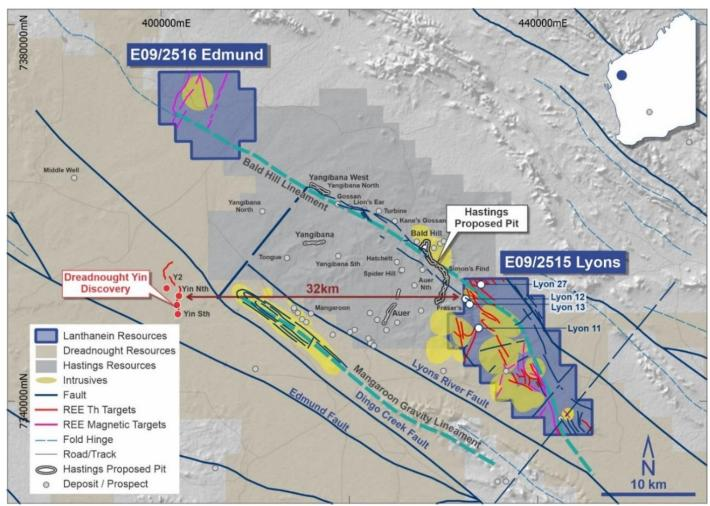


Figure 7. Lanthanein Resources Lyons and Edmund Projects located within close proximity of Dreadnought Resources Yin discovery and Hastings Technology Metals Yangibana REE mine.

## Niobium Overview<sup>4</sup>

Niobium (Nb) is a ductile refractory metal that is highly resistant to heat and wear. Like tantalum, it is resistant to corrosion owing to the formation of a surface oxide layer.

Approximately 90% of niobium use is attributed to the steel industry, predominantly as a micro alloy with iron. The addition of small, relatively cheap, amounts of niobium (much less than 1%) significantly increases the strength and decreases the weight of steel products. This results in more economic, beneficial products for use in the construction industry, in gas and oil pipelines, and in the automotive industry where weight savings result in increased performance and fuel reduction.

Niobium, along with other refractory elements such as tantalum, is also used in nickel and nickeliron superalloys, particularly for applications requiring strength and heat resistance. Uses for such superalloys include turbine blades in jet engines within the aeronautic industry, and gas turbines in the energy industry.

Niobium becomes a superconductor at very low temperatures. When alloyed with titanium (NbTi) or tin (Nb3Sn), it produces the superconducting magnets used in magnetic resonance imaging (MRI) scanners, nuclear magnetic resonance (NMR) equipment and particle accelerators such as the Large Hadron Collider at CERN (The European Organization for Nuclear Research).



**ABN** 96 095 684 389

WEBSITE www.lanthanein.com

Niobium is one of a suite of commodities identified by the Australian Government as critical minerals, i.e., minerals (or elements) considered vital for the well-being of the world's economies, yet whose supply may be at risk of disruption. Niobium is essential for advanced technology.

## -ENDS-

This announcement has been authorised for release by the Directors of the Company.

For additional information please visit our website at www.lanthanein.com

## LANTHANEIN RESOURCES LTD

The information referred to in this announcement relates to the following sources:

<sup>1</sup> Hastings Technology Metals Ltd, COMBINED GROUP REPORT C265/2008 For the period: 1st December 2014 to the 30th November 2015 YANGIBANA PROJECT (WAMEX A107803)
 ASX.HAS: 5 May 2021 "Yangibana Project updated Measured and Indicated Resource tonnes up by 54%"
 <u>b07ebf9d-03c.pdf (investi.com.au)</u>. The HAS Resource estimate comprises 4.9Mt @1.01% TREO in the Measured category, 16.24Mt
 @0.95% TREO Indicated and 6.27Mt @0.99% TREO Inferred.
 ASX.DRE: 28 July 2022 "Assays Confirm Yin as a High Grade Rare Earth Discovery"
 <u>5a699d6e-eab.pdf (investi.com.au)</u>

<sup>4</sup> Geoscience Australia, https://www.ga.gov.au/scientific-topics/minerals/mineral-resources-and-advice/australian-resource-reviews/niobium

The Company confirms that it is not aware of any new information or data that materially affects the information in the original reports, and that the format and context in which the Competent Person's findings are presented have not been materially modified from the original reports.

#### **Competent Person's Statement**

The information in this document that relates to Exploration Results, Mineral Resources or Ore Reserves is based on information compiled by Mr. Thomas Langley who is a member of the Australian Institute of Geoscientists (MAIG) and a member of the Australasian Institute of Mining and Metallurgy (MAusIMM). Mr. Thomas Langley is a consultant of Lanthanein Resources Limited, and is a shareholder, however Mr. Thomas Langley believes this shareholding does not create a conflict of interest, and Mr. Langley has sufficient experience which is relevant to the style of mineralisation and type of deposit under consideration and to the activity which he is undertaking to qualify as a Competent Person as defined in the 2012 Edition of the "Australasian Code for Reporting of Exploration Results, Mineral Resources and Ore Reserves". Mr. Langley consents to the inclusion in this presentation of the matters based on his information in the form and context in which it appears.

#### **Competent Person's Statement**

The information in this report that relates to Geophysical Exploration Results is based on information compiled by Peter Swiridiuk - Member of the Aust. Inst. of Geoscientists. Peter Swiridiuk is a Technical Consultant and Non-Executive Director for Lanthanein Resources. Peter Swiridiuk has sufficient experience which is relevant to the type of mineralisation and type of deposit under consideration to qualify as Competent Person as defined in the 2012 Edition of the Australasian Code of Reporting Exploration Results, Mineral Resources and Ore Resources. Peter Swiridiuk consents to the inclusion in the report of the matters based on the information in the form and context in which it appears. Additionally, Mr Swiridiuk confirms that the entity is not aware of any new information or data that materially affects the information contained in the ASX releases referred to in this report.



ABN

96 095 684 389

WEBSITE www.lanthanein.com

## Table 1: Significant Intersections > 0.2% TREO with highlighted > 1% TREO, > 1% Nb<sub>2</sub>O<sub>5</sub>

Table 1: Significant Intersections > 0.2% TREO with highlighted > 1% TREO, > 1% Nb <sub>2</sub> O <sub>5</sub>								
Hole ID	From (m)	To (m)	Interval (m)	TREO (%)	Nd2O3+Pr6O11 (%)	NdPr:TREO (%)	Nb₂O₅ (%)	ZrO <sub>2</sub>
LYRC001				No Significant Intersection		35		
LYRC002	7	9	2	0.38	0.13	35		
LYRC003				No Significant Intersection				
LYRC004	7	10	3	0.40	0.14	35		
Incl.	7	8	1	0.80	0.29	36		
LYRC005				No Significant Intersection				
LYRC006 Incl.	115 115	117 116	2 1	0.75 1.23	0.29 0.48	38 39		
LYRC007	15	17	2	0.40	0.14	33		
LYRC008	48	50	2	0.66	0.23	35	0.18	0.11
LYRC009	90	91	1	0.26	0.08	31		-
LYRC010		-		No Significant Intersection				+
LYRC011				No Significant Intersection				+
LYRC012	10	11	1	0.46	0.17	37		+
LYRC013				No Significant Intersection				
LYRC014	39	40	1	0.71	0.24	34		
LYRC015	19	20	1	0.22	0.10	46	0.25	+
LYRC016	18	19	1	0.23	0.09	39	0.20	-
LYRC017	10	10		No Significant Intersection	0.00	00		-
LYRC018	6	9	3	0.57	0.29	48	0.51	1.20
Incl.	8	9	1	1.11	0.57	51	0.79	0.47
LYRC019	38	40	2	0.40	0.18	45	0.56	0.17
LYRC020	58	59	1	0.22	0.10	46	0.88	0.24
LYRC021 Incl.	16 17	21 18	5 1	0.24 0.59	0.10 0.28	38 48	0.10 0.15	0.17 0.09
LYRC022				No Significant Intersection				+
LYRC023 Incl.	56 57	60 59	4 2	0.57 0.98 Part Assays Pending	0.28 0.49	44 48	0.40 0.64	
LYRC024	20	23	3	0.24 Part Assays Pending	0.11	44	0.11	0.40
LYRC025	34	35	1	0.71 Part Assays Pending	0.33	47	1.20	0.14
LYRC026	50	51	1	0.20 Part Assays Pending	0.08	40	0.41	0.33
LYRC027	11	12	1	0.25	0.12	48		
And.	14	15	1	0.93	0.42	45	0.55	0.67
LYRC028	34	35	1	0.27 Part Assays Pending	0.11	41	0.24	0.16
LYRC029	59	60	1	0.3	0.14	47	0.81	0.37
LYRC030	45	46	1	0.3 Part Assays Pending	0.13	43	0.08	0.17
LYRC031	71	72	1	0.51	0.22	43	0.83	1
LYRC032	33	34	1	0.48 Part Assays Pending	0.24	50	0.41	1.01



ABN

96 095 684 389

WEBSITE www.lanthanein.com

LYRC033				Part Assays Pending				
LYRC034				Part Assays Pending				
LYRC035	34	35	1	0.84 Part Assays Pending	0.43	51	0.71	0.21
LYRC036 Incl.	30 31	33 32	3 1	0.82 1.67 Part Assays Pending	0.44 0.91	53 55	0.21	0.31
LYRC037				Part Assays Pending				
LYRC038	24	26	2	0.25	0.12	49	0.19	0.28
LYRC039	49	50	1	1.01 Part Assays Pending	0.53	53	0.43	
LYRC040	6	10	4	0.34 Part Assays Pending	0.17	46	0.38	1.12
LYRC041	6	7	1	0.39 Part Assays Pending	0.21	54	0.16	1.24
LYRC042	44	45	1	0.60 Part Assays Pending	0.32	54	0.79	2.06
LYRC043				Assays Pending				
LYRC044				Assays Pending				
LYRC045	30	31	1	0.21 Part Assays Pending	0.08	38		
LYRC046				No Significant Intersection Part Assays Pending				
LYRC047 Incl.	20 21	25 23	5 2	0.69 1.06 Part Assays Pending	0.28 0.44	40 41		
LYRC048	42	44	2	0.22 Part Assays Pending	0.10	43		
LYRC049				Assays Pending				
LYRC050				No Significant Intersection				
LYRC051				No Significant Intersection				
LYRC052				No Significant Intersection				
LYRC053				No Significant Intersection				

# Table 2: Drill Collar Data (GDA94 MGAz50)

Hole ID	Easting	Northing	Dip	Azimuth	EOH	Туре	Prospect
LYRC001	433562	7347720	-60	130	132	RC	
LYRC002	433589	7347700	-60	128	84	RC	
LYRC003	433600	7347773	-60	134	138	RC	
LYRC004	433642	7347745	-60	132	42	RC	
LYRC005	433582	7347798	-60	134	162	RC	
LYRC006	433546	7347830	-60	131	162	RC	
LYRC007	433670	7347762	-60	148	42	RC	Lyons 11
LYRC008	433655	7347799	-60	148	72	RC	
LYRC009	433631	7347783	-60	148	102	RC	
LYRC010	433779	7347784	-60	164	36	RC	
LYRC011	433764	7347819	-60	164	60	RC	
LYRC012	433862	7347802	-60	160	36	RC	
LYRC013	433842	7347849	-60	160	84	RC	



ABN

96 095 684 389

WEBSITE

www.lanthanein.com

Hole ID	Easting	Northing	Dip	Azimuth	EOH	Туре	Prospect
LYRC014	432841	7350177	-60	45	84	RC	
LYRC015	432691	7350314	-60	36	48	RC	Lyons 13
LYRC016	432637	7350341	-60	43	36	RC	
LYRC017	432567	7350322	-60	50	78	RC	
LYRC018	432410	7350613	-60	60	24	RC	
LYRC019	432377	7350583	-60	50	54	RC	
LYRC020	432351	7350559	-60	50	78	RC	
LYRC021	432420	7350578	-60	26	36	RC	
LYRC022	432398	7350539	-60	32	78	RC	
LYRC023	432373	7350502	-60	36	72	RC	
LYRC024	432461	7350529	-60	42	36	RC	
LYRC025	432439	7350506	-60	42	48	RC	
LYRC026	432406	7350471	-60	50	66	RC	
LYRC027	432490	7350506	-60	34	30	RC	
LYRC028	432464	7350466	-60	35	42	RC	Lyong 13
LYRC029	432439	7350426	-60	40	78	RC	Lyons 12
LYRC030	432493	7350411	-60	35	66	RC	
LYRC031	432468	7350381	-60	50	84	RC	
LYRC032	432349	7350671	-60	48	48	RC	
LYRC033	432314	7350642	-60	54	66	RC	
LYRC034	432278	7350611	-80	50	108	RC	
LYRC035	432262	7350776	-60	50	48	RC	
LYRC036	432241	7350815	-60	34	48	RC	
LYRC037	432207	7350771	-60	36	72	RC	
LYRC038	432213	7350852	-60	36	42	RC	
LYRC039	432187	7350818	-60	36	66	RC	
LYRC040	432217	7350926	-60	53	48	RC	
LYRC041	432187	7350896	-60	52	60	RC	Lyons 12
LYRC042	432197	7350991	-60	40	54	RC	
LYRC043	433463	7351984	-60	66	84	RC	Lyons 3
LYRC044	433704	7352230	-60	211	54	RC	Lyons 5
LYRC045	434034	7352497	-60	245	42	RC	
LYRC046	434021	7352435	-60	243	84	RC	
LYRC047	433891	7352593	-60	228	84	RC	Lyons 27
LYRC048	433930	7352632	-60	228	72	RC	Lyons 27
LYRC049	433835	7352546	-60	45	60	RC	
LYRC050	433864	7352576	-60	225	48	RC	
LYRC051	433700	7350034	-60	74	42	RC	Lyon_P2
LYRC052	433269	7350630	-60	62	60	RC	Lyon_P3
LYRC053	435602	7348619	-60	35	30	RC	Lyons 28



# JORC Code, 2012 Edition – Table 1 report template

# Section 1 Sampling Techniques and Data

(Criteria in this section apply to all succeeding sections.)

**ABN** 96 095 684 389

Criteria	JORC Code explanation	Commentary
Sampling	Nature and quality of sampling (eg cut channels, random chips, or specific	Reverse Circulation (RC) drilling was undertaken to produce samples for assaying.
techniques	specialised industry standard	
	measurement tools appropriate to the minerals under investigation, such as	Two sampling techniques were utilised for this program, 1m metre splits directly from the rig
	down hole gamma sondes, or	sampling system for each metre and 3m composite
	handheld XRF instruments, etc). These examples should not be taken as	sampling from the spoil piles. Samples submitted to the laboratory were determined by the site
	limiting the broad meaning of	geologist.
	sampling.	1m Splits
	Include reference to measures taken to     ensure sample representivity and the	
	appropriate calibration of any	From every metre drilled a 2-3km samples (split) was
	measurement tools or systems used.	sub-sampled into a calico bag via a Metzke cone splitter from each metre of drilling.
	Aspects of the determination of mineralisation that are Material to the	
	Public Report.	3m Composites
	In cases where 'industry standard' work     has been done this would be relatively	All remaining spoil from the sampling system was
	simple (eg 'reverse circulation drilling	collected in buckets in rows adjacent to the rig. An aluminium scoop was used to then sub-sample each
	was used to obtain 1 m samples from which 3 kg was pulverised to produce	spoil pile to create a 2-3kg 3m composite sample in
	a 30 g charge for fire assay'). In other	a calico bag. Only at Lyons 11 prospect as a 3m composite collected.
	cases more explanation may be required, such as where there is coarse	
	gold that has inherent sampling	All samples are submitted to ALS Laboratories in Perth for determination of Rare Earth Oxides
	problems. Unusual commodities or mineralisation types (eg submarine	by Lithium Borate Fusion XRF (ALS Method
	nodules) may warrant disclosure of	ME-XRF30).
	detailed information.	
		Rock Chips
		Rock Chips were collected by Gascoyne
		Geological Services Geologist and submitted for analysis. Rock chips are random, subject to bias and
		often unrepresentative for the typical widths required
		for economic consideration. They are by nature difficult to duplicate with any acceptable form of
		precision or accuracy.
		<ul> <li>Rock chips have been collected by Gascoyne Geological Services to assist in</li> </ul>
		characterising different lithologies, alterations and
		expressions of mineralisation. In many instances, several rock chips were collected from a single
		location to assist with characterising and
		understanding the different lithologies, alterations and expressions of mineralisation present at the
		locality.
		Rock chips were submitted to ALS Laboratories in Perth for determination of Rare Earth Oxides



### **ABN** 96 095 684 389

Criteria	JORC Code explanation	Commentary
		by Lithium Borate Fusion XRF (ALS Method ME-XRF30).
Drilling techniques	<ul> <li>Drill type (eg core, reverse circulation, open-hole hammer, rotary air blast, auger, Bangka, sonic, etc) and details (eg core diameter, triple or standard tube, depth of diamond tails, face- sampling bit or other type, whether core is oriented and if so, by what method, etc).</li> </ul>	RC Drilling Topdrill undertook the program utlising a Drill Rigs Australia track mounted Schramm T685WS drill rig with additional air from an auxillary compressor and booster. Bit size was 5 <sup>9</sup> / <sub>4</sub> inch.
Drill sample recovery	<ul> <li>Method of recording and assessing core and chip sample recoveries and results assessed.</li> <li>Measures taken to maximise sample recovery and ensure representative nature of the samples.</li> <li>Whether a relationship exists between sample recovery and grade and whether sample bias may have occurred due to preferential loss/gain of fine/coarse material.</li> </ul>	RC Drilling Drilling was undertaken using a 'best practise' approach to achieve maximum sample recovery and quality through the mineralised zones. Best practise sampling procedure included: suitable usage of dust suppression, suitable shroud, lifting off bottom between each metre, cleaning of sampling equipment, ensuring a dry sample and suitable supervision by the supervising geologist to ensure good sample quality.
Logging	<ul> <li>Whether core and chip samples have been geologically and geotechnically logged to a level of detail to support appropriate Mineral Resource estimation, mining studies and metallurgical studies.</li> <li>Whether logging is qualitative or quantitative in nature. Core (or costean, channel, etc) photography.</li> <li>The total length and percentage of the relevant intersections logged.</li> </ul>	At this stage, no known bias occurs between sample recovery and grade. RC chips were logged by a qualified geologist with sufficient experience in the geological terrane and relevant styles of mineralisation using an industry standard logging system which could eventually be utilised within a Mineral Resource Estimation. Lithology, mineralisation, alteration, veining, weathering and structure were all recorded digitally. Chips were washed each metre and stored in chip trays for preservation and future reference. RC pulp material is also analysed on the rig by pXRF, scintillometer and magnetic susceptibility meter to assist with logging and the identification of mineralisation. Logging is qualitative, quantitative or semi- quantitative in nature.
Sub- sampling techniques and sample preparation	<ul> <li>If core, whether cut or sawn and whether quarter, half or all core taken.</li> <li>If non-core, whether riffled, tube sampled, rotary split, etc and whether sampled wet or dry.</li> <li>For all sample types, the nature, quality</li> </ul>	<b>RC Drilling</b> From every metre drilled, a 2-3kg sample (split) was sub-sampled into a calico bag via a Metzke cone splitter.



### **ABN** 96 095 684 389

Criteria	JORC Code explanation	Commentary
	<ul> <li>and appropriateness of the sample preparation technique.</li> <li>Quality control procedures adopted for all sub-sampling stages to maximise representivity of samples.</li> <li>Measures taken to ensure that the sampling is representative of the in situ material collected, including for instance results for field duplicate/second-half sampling.</li> <li>Whether sample sizes are appropriate to the grain size of the material being sampled.</li> </ul>	QAQC in the form of duplicates and CRM's (OREAS Standards) were inserted through the ore zones at a rate of 1:50 samples. Additionally, within mineralised zones, a standard and a blank were inserted. 2-3kg samples are submitted to ALS Laboratories (Perth), oven dried to 105°C and pulverised to 85% passing 75um to produce a 0.66g charge for determination of Rare Earth Oxides by Lithium Borate Fusion XRF (ALS Method ME-XRF30). Standard laboratory QAQC is undertaken and monitored.
		Rock Chips
		Entire rock chips were submitted to the lab for
		sample prep and analysis.
Quality of	The nature, quality and	Laboratory Analysis
assay data and laboratory tests	appropriateness of the assaying and laboratory procedures used and whether the technique is considered partial or total.	Lithium Borate fusion is considered a total digest and Method ME-XRF30 is appropriate for REE determination.
10313	For geophysical tools, spectrometers, handheld XRF instruments, etc, the parameters used in determining the analysis including instrument make and	Standard laboratory QAQC is undertaken and monitored by the laboratory and by the company upon assay result receival.
	model, reading times, calibrations factors applied and their derivation, etc.	Rock Chips
	<ul> <li>Nature of quality control procedures adopted (eg standards, blanks, duplicates, external laboratory checks) and whether acceptable levels of</li> </ul>	• All samples were submitted to ALS Laboratories in Wangara, Perth where 1-3kg rock chips samples were crushed so that >70% of material
	accuracy (ie lack of bias) and precision	passes through -6mm, the sample is then pulverised to >85% passing 75 micron.
	have been established.	<ul> <li>A 66-gram aliquot of pulverised sample is fused</li> </ul>
		with 12:22 lithium borate flux containing an
		oxidizing agent, and poured to form a fused
		disk. The resultant disk is then analysed by
		XRF spectrometry specifically for Rare Earths
		(ALS Method ME-XRF30)
		Lithium borate fusion is considered a total
		digest and Method ME-XRF30 is appropriate
		for REE determination.
		• No standards, duplicates or blanks submitted
		with rock chips.
		Airborne geophysical data including magnetics and radiometrics (eK, eTh, eU) were collected by



### **ABN** 96 095 684 389

Criteria	JORC Code explanation	Commentary
		MagSpec Airborne Surveys. The survey was flown with a Cessna 206 aircraft. Magnetic data was collected from a G-823A cesium vapour magnetometer using a 50m line spacing and 30m sensor height. Radiometric data was collected from an RSI RS-500 gamma-ray spectrometer of 32L Crystal Volume flown at 30m sensor height and 50m line spacing. All readings (X,Y,Z) were within a 2m accuracy. Traverse Line Direction was East-West.
Verification of sampling and assaying	<ul> <li>The verification of significant intersections by either independent or alternative company personnel.</li> <li>The use of twinned holes.</li> <li>Documentation of primary data, data entry procedures, data verification, data storage (physical and electronic) protocols.</li> <li>Discuss any adjustment to assay data.</li> </ul>	Logging and SamplingLogging and sampling were recorded directly into a digital logging system, verified and eventually stored in an offsite database.Significant intersections are inspected by senior company personnel.No twinned holes have been drilled at this time.No adjustments to any assay data have been undertaken.Rock Chips• Rock chip and geological information is written
		<ul> <li>in field books and coordinates and track data</li> <li>saved from handheld GPSs used in the field.</li> <li>Gascoyne Geological Services geologist inspected and logged all rock chips.</li> <li>Field data is entered into excel spreadsheets to be loaded into a database.</li> </ul>
Location of data points	<ul> <li>Accuracy and quality of surveys used to locate drill holes (collar and down- hole surveys), trenches, mine workings and other locations used in Mineral Resource estimation.</li> <li>Specification of the grid system used.</li> <li>Quality and adequacy of topographic control.</li> </ul>	<ul> <li>Collar position was recorded using a Garmin handheld GPS which has an accuracy of +/- 5m.</li> <li>GDA94 Z50s is the grid format for all xyz data reported.</li> <li>Azimuth and dip of the drill hole was recorded after the completion of the hole using a Reflec Sprint IQ Gyro. A reading was undertaken every 10<sup>th</sup> metre with an accuracy of +/- 1° azimuth and +/- 0.3° dip.</li> </ul>
Data spacing and distribution	<ul> <li>Data spacing for reporting of Exploration Results.</li> <li>Whether the data spacing and distribution is sufficient to establish the degree of geological and grade continuity appropriate for the Mineral Resource and Ore Reserve estimation</li> </ul>	See drill table for hole positions. Data spacing at this stage is not suitable for Mineral Resource Estimation.



**ABN** 96 095 684 389

WEBSITE www.lanthanein.com

Criteria	JORC Code explanation	Commentary
	<ul> <li>procedure(s) and classifications applied.</li> <li>Whether sample compositing has been applied.</li> </ul>	
Orientation of data in relation to geological structure	<ul> <li>Whether the orientation of sampling achieves unbiased sampling of possible structures and the extent to which this is known, considering the deposit type.</li> <li>If the relationship between the drilling</li> </ul>	Drilling was undertaken at a near perpendicular angle to the interpretated strike and dip of the ironstone outcrops and modelled magnetic data. No sample bias is known at this time.
	orientation and the orientation of key mineralised structures is considered to have introduced a sampling bias, this should be assessed and reported if material.	
Sample	The measures taken to ensure sample	All geochemical samples were collected,
security	security.	bagged, and sealed by Gascoyne Geological Services staff and delivered to Bishops Transport in Carnarvon.
		Samples were delivered directly to ALS
		Laboratories in Wangara, Perth by Bishops Transport ex Carnarvon.
Audits or reviews	The results of any audits or reviews of sampling techniques and data.	The program is continuously reviewed by senior company personnel.

# Section 2 Reporting of Exploration Results

(Criteria in this section apply to all succeeding sections.)

Criteria	JORC Code explanation	Commentary
Mineral tenement and land tenure status	<ul> <li>Type, reference name/number, location and ownership including agreements or material issues with third parties such as joint ventures, partnerships, overriding royalties, native title interests, historical sites, wilderness or national park and environmental settings.</li> <li>The security of the tenure held at the time of reporting along with any known impediments to obtaining a licence to operate in the area.</li> </ul>	Lanthanein Resources Ltd entered into a conditional agreement to acquire all of the shares in Dalkeith Capital Pty Ltd (Dalkeith) which holds two granted exploration licences in the Gascoyne Region of Western Australia. The acquisition was completed on 4 January 2022. • The Gascoyne Project consists of 2 granted Exploration Licenses (E09/2515 and E09/2516). • All tenements are 100% owned by Dalkeith Capital. • The Gascoyne Project covers 2 Native Title Determinations including the Thudgari (WAD6212/1998) and the Combined Thiin-Mah, Warriyangka, Tharrkari and Jiwarli (WAD464/2016). • The Gascoyne Project is located over the following pastoral leases; Edmund, Gifford Creek, and Wanna.
Exploration	Acknowledgment and appraisal of	Historical exploration of a sufficiently high standard



### **ABN** 96 095 684 389

Criteria	JORC Code explanation	Commentary
Cillena		Commentary
done by other parties	exploration by other parties.	was carried out in the region by a few parties including:
		Hurlston Pty Ltd 1986-1987: WAMEX Report A23584
		Newmont 1990: WAMEX Report A32886
		Newcrest 1990: WAMEX Report A36887
		Desert Energy 2006-2007: WAMEX Reports A78056, A80879
Geology	Deposit type, geological setting and style of mineralisation.	• The Gascoyne Project is located within the Gascoyne Province of the greater Capricorn Orogen – the region that records the collision of the Pilbara- Glenburgh Terrane at 2215–2145 Ma (Ophthalmian Orogeny) and eventual collision of Pilbara/Glenburgh and Yilgarn at 2005–1950 Ma (Glenburgh Orogeny), the Gifford Creek Carbonatite Complex (GCCC) intrudes the Durlacher Supersuite (including Yangibana and Pimbyana Granites) and the Pooranoo Metamorphics.
		<ul> <li>The c.1360 Ma GCCC is composed of;</li> <li>~NW striking Lyons River Sills (calcio-, magnesio- and ferrocarbonatites)</li> <li>~NE striking fenite (alteration) veins</li> <li>Yangibana Ironstones (REE ore bodies)</li> <li>Magnetite-biotite dykes</li> </ul>
		<ul> <li>Carbonatites in the region are thought to have been generated from melting of the Glenburgh Orogen-fertilized mantle during reactivation of structures (e.g. Lyons River Fault) at c. 1370 Ma followed by magma ascent along the same structures.</li> <li>The Gascoyne Project is prospective for Ferrocarbonatite hosted REEs.</li> </ul>
Drill hole Information	<ul> <li>A summary of all information material to the understanding of the exploration results including a tabulation of the following information for all Material drill holes:         <ul> <li>easting and northing of the drill hole collar</li> <li>elevation or RL (Reduced Level – elevation above sea level in metres) of the drill hole collar</li> <li>dip and azimuth of the hole</li> <li>down hole length and interception depth</li> <li>hole length.</li> </ul> </li> </ul>	An overview of the drilling program is given within the text within this document.



ABN

96 095 684 389

Criteria	JORC Code explanation	Commentary
	justified on the basis that the information is not Material and this exclusion does not detract from the understanding of the report, the Competent Person should clearly explain why this is the case.	
Data aggregation methods	<ul> <li>In reporting Exploration Results, weighting averaging techniques, maximum and/or minimum grade truncations (eg cutting of high grades) and cut-off grades are usually Material and should be stated.</li> <li>Where aggregate intercepts incorporate short lengths of high grade results and longer lengths of low grade results, the procedure used for such aggregation should be stated and some typical examples of such aggregations should be shown in detail.</li> <li>The assumptions used for any reporting of metal equivalent values should be clearly stated.</li> </ul>	No pXRF readings or metal equivalents are reported.
Relationship between mineralisatio n widths and intercept lengths	<ul> <li>These relationships are particularly important in the reporting of Exploration Results.</li> <li>If the geometry of the mineralisation with respect to the drill hole angle is known, its nature should be reported.</li> <li>If it is not known and only the down hole lengths are reported, there should be a clear statement to this effect (eg 'down hole length, true width not known').</li> </ul>	Drilling is undertaken close to perpendicular to the dip and strike of the mineralisation. The true thickness of the mineralisation intersected in drill holes cannot currently be calculated.
Diagrams	Appropriate maps and sections (with scales) and tabulations of intercepts should be included for any significant discovery being reported These should include, but not be limited to a plan view of drill hole collar locations and appropriate sectional views.	• Refer to figures within this report.
Balanced reporting	Where comprehensive reporting of all Exploration Results is not practicable, representative reporting of both low and high grades and/or widths should be practiced to avoid misleading reporting of Exploration Results.	• The accompanying document is a balanced report with a suitable cautionary note.
Other substantive exploration data	<ul> <li>Other exploration data, if meaningful and material, should be reported including (but not limited to): geological observations; geophysical survey results; geochemical survey</li> </ul>	• Suitable commentary of the geology encountered are given within the text of this document.



**ABN** 96 095 684 389

Criteria	JORC Code explanation	Commentary
	results; bulk samples – size and method of treatment; metallurgical test results; bulk density, groundwater, geotechnical and rock characteristics; potential deleterious or contaminating substances.	
Further work	<ul> <li>The nature and scale of planned further work (eg tests for lateral extensions or depth extensions or large-scale step-out drilling).</li> <li>Diagrams clearly highlighting the areas of possible extensions, including the main geological interpretations and future drilling areas, provided this information is not commercially sensitive.</li> </ul>	Additional RC drilling Diamond Drilling Metallurgical test work Resource Modelling