

Significant Gold Intersected at Duketon Regional Targets

Highlights

- Significant bedrock gold mineralisation intersected at all four regional targets tested at the Duketon Gold Project.
- This highlights the gold endowment of the newly acquired tenements in an underexplored portion of the Duketon Belt which hosts million-ounce deposits.
- Standout intersections at each target include:
 - o 8m @ 2.1 g/t Au from 32m including 4m @ 3.7 g/t Au at Ogilvie's
 - o 5m @ 3.3 g/t Au from 49m including 1m @ 12.3 g/t Au at Golden Boulder
 - o 7m @ 1.5 g/t Au including 3m @ 2.5 g/t Au at One Weight Wonder
 - o 7m @ 1.2 g/t Au from 121m including 2m @ 3.3 g/t Au at Erlistoun
- Target areas will now be re-evaluated in light of these positive results with further work being planned.
- Further RC drilling results from the Southern Star Gold Deposit are expected shortly.

Great Southern Mining Limited (ASX: GSN) ("**GSN**" or the "**Company**") is pleased to announce the results of a 4,754m Reverse Circulation (RC) program at four regional targets in the Duketon Belt named One Weight Wonder, Golden Boulder, Ogilvies, and Erlistoun located 60km north of Laverton, Western Australia (see Figure 1).

GSN's Chief Executive Officer, Sean Gregory, commented:

"These latest results of significant gold mineralisation at multiple targets, highlights the potential of the newly acquired tenements in the Duketon Belt. These four target areas were developed from an extensive review and development of our exploration strategy to progress multiple projects concurrently within our exploration pipeline. Intersecting high grades at all four target areas demonstrates that our strategy is working and we are focusing our exploration in areas with high potential for success."

Suite 4, 213 Balcatta Road, Balcatta, WA 6021 Australia

T (08) 9240 4111 E admin@gsml.com.au www.gsml.com.au

ACN: 148 168 825 ABN: 37 148 168 825



Target Generation

Following the acquisition of E38/3518 in July 2020 and E35/3501 in February 2021, Company geologists collated an expansive regional dataset incorporating more than 12,000 drill holes and 24,000 soil samples. The exploration team then set about analyzing and ranking the targets to provide a clear strategic exploration pipeline of regional targets which would complement the focused drill program at Southern Star (refer ASX announcement 27/4/2021).

Geochemistry programs were designed to test for further anomalism with drill programs then designed over One Weight Wonder, Golden Boulder, Ogilvie's and Erlistoun (Figure 1).

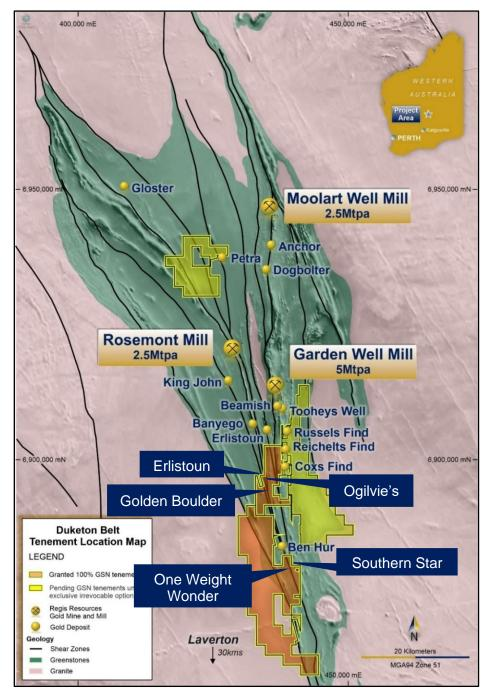


Figure 1 - Plan view highlighting GSN tenure and the regional targets and Southern Star Project.



One Weight Wonder

A ten-hole 1,130m Reverse Circulation (RC) drill program was completed at One Weight Wonder.

Significant intersections of:

- 7m @ 1.5 g/t Au incl 3m @ 2.5 g/t Au in 21SSRC0030.
- 2m @ 2.2 g/t Au incl 1m @ 4.1 g/t Au in 21SSRC0027
- 7m @ 0.6 g/t Au incl 2m @ 1.2 g/t Au in 21SSRC0029
- 6m @ 0.7 g/t Au incl 1m @ 1.6 g/t Au and 1m @ 1.7 g/t Au in 21SSRC0025

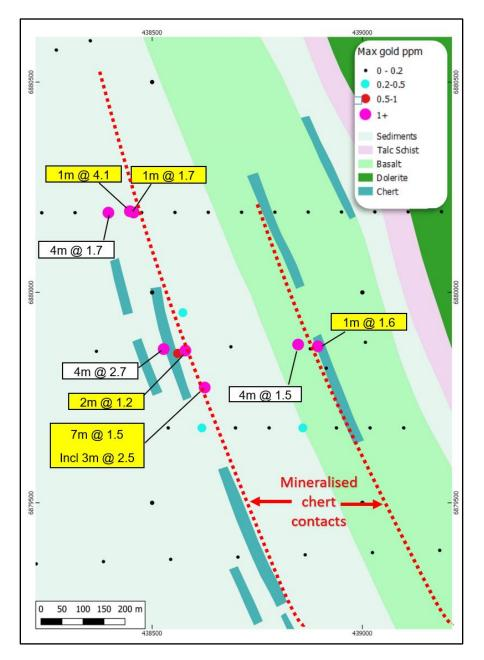


Figure 2 - Plan view of One Weight Wonder highlighting recent significant drill intersections (yellow) and anomalous historic RAB intersections.



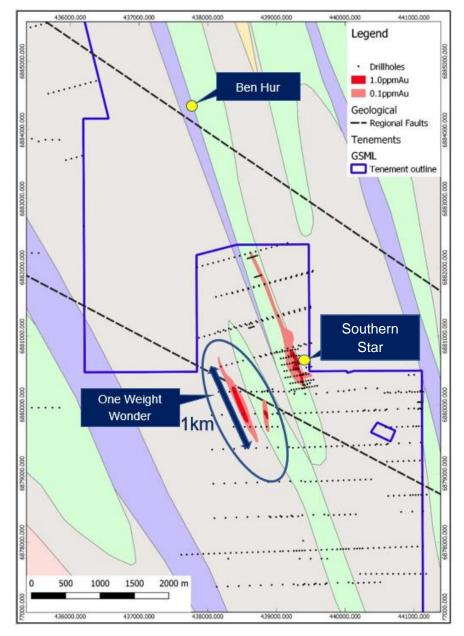


Figure 3 - Plan view of historic RAB holes highlighting the very limited exploration undertaken at the One Weight Wonder target.

High grade intersections correlate to a chert rich lithology within a sediment package which is similar to that seen at Garden Well (Figure 2). These significant intersections also corelate to the orientation of the regional mineralised structures (~310°) that hosts all major deposits in the Duketon Belt. The drilling successfully intersected bedrock mineralisation at four separate locations indicating that mineralisation is primary in nature and open at depth and along strike (Figure 3).

Further assessment of the results is underway and a selection of samples will be sent for multi-element analysis to build on the understanding of mineralisation pathfinders. Initial results are very encouraging considering the early stage of exploration and further work will be designed following the multi-element analysis. Very limited drilling has been completed at One Weight Wonder and the mineralisation tends to be widening to the south where no drilling has taken place along the mineralised chert contact.



Golden Boulder

The Golden Boulder target was identified by a 100ppm down hole arsenic anomaly and 100ppb gold anomaly that strikes directly adjacent to the regional mineralised structure. Gold mineralisation is interpreted to extend south along-strike from a set of old workings into GSN tenements where it is obscured by cover.

Limited exploration had been completed on this known line of mineralisation with only two lines of shallow RAB drilled at 600m spacings south of the drill area at Golden Boulder.

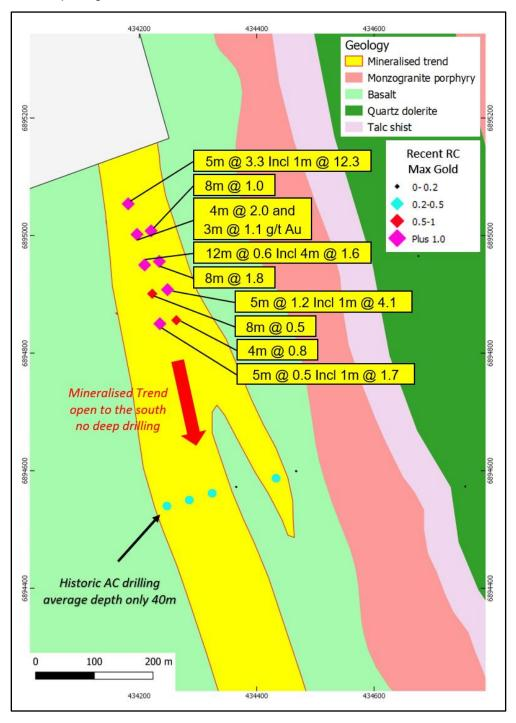


Figure 4 – Gold drilling results at Golden Boulder.



GSN drilled nine RC holes for 987m, to investigate if mineralisation persisted along strike from the historical workings to the north. Results indicate that high-grade mineralisation persists south onto GSN tenement and mineralisation can be traced for 300m which is the extent of GSN's RC drilling to date (Figure 4). Significant intersections were intersected in all nine holes drilled:

- 5m @ 3.3 g/t Au from 49m including 1m @ 12.3 g/t Au and 1m @ 1.2 g/t Au from 73m in 21GBRC0001
- 4m @ 2.0 g/t Au from 16m and 3m @ 1.1 g/t Au from 67m including 1m @ 2.5 g/t Au in 21GBRC0002
- 8m @ 1.0 g/t Au from 40m in 21GBRC0003
- 12m @ 0.6 g/t Au from 53m including 4m @ 1.6 g/t Au in 21GBRC0004
- 4m @ 1.8 g/t Au from 32m in 21GBRC0005
- 5m @ 1.2 g/t Au from 103m including 1m @ 4.1 g/t Au in 21GBRC0007
- 8m @ 0.5 g/t Au from 40m in 21GBRC0006
- 4m @ 0.8 g/t Au from 52m in 21GBRC0009
- 5m @ 0.5 g/t Au from 74m including 1m 1.7 g/t Au in 21GBRC0008

The standout intersection of **5m** @ **3.3** g/t Au from 49m including **1m** @ **12.3** g/t Au in 21GBRC0001 is typical of the style of mineralisation seen in the mapped workings along strike and in the other recent drillholes. Chlorite altered sheared basalt with a smokey quartz vein appears to host the high-grade gold (Figure 5), the quartz lode is interpreted to be the same high-grade lode that was mined in the early 1900's.



Figure 5 – RC Drill Chips at Golden Boulder indicating mineralised zone.

Ogilvie's

The Ogilvie's target is defined by historical drilling of 41 shallow holes at Ogilvie's in 1986 with 14 holes intersecting plus 1.0 g/t gold intersections, with higher grades of **4m @ 5.0 g/t Au** (OL 11) and **2m @ 4.9 g/t Au** (OL 06) encountered (WAMEX report A20627).

Recent drilling of fourteen RC holes for 1,790m confirmed a coherent mineralised gold trend over a 500m strike length (Figure 6 and Figure 7). Mineralisation occurs within gold bearing quartz veins in sheared mafic and high magnesium content basalt.

Standout new drill intersections include:

- 8m @ 2.1 g/t Au from 32m including 4m @ 3.7 g/t Au in 21OGRC0006
- 8m @ 1.1 g/t Au from 50m including 1m @ 2.0 g/t Au in 21OGRC0009
- 8m @ 1.0 g/t Au from 24m including 4m @ 1.7 g/t Au in 210GRC0007
- 7m @ 1.1 g/t Au from 101m including 2m @ 2.5 g/t Au in 210GRC0012



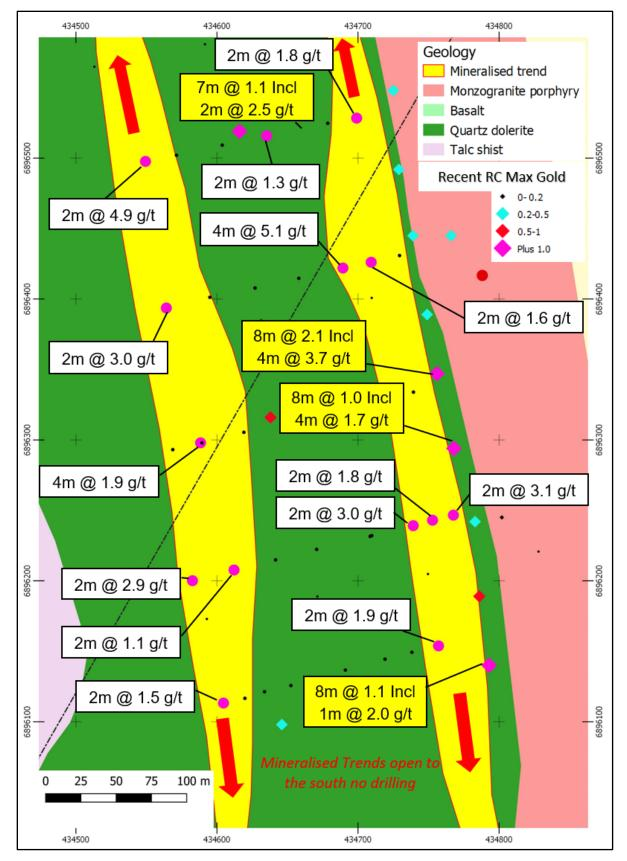


Figure 6 - Plan view of Ogilvie's highlighting the recent significant intersections (yellow) and mineralised gold trends projected to surface.






Figure 7 - Drone photograph looking south illustrating historical workings at Ogilvie's.

Erlistoun

A seven-hole 871m program was designed at the Erlistoun target area. The program was exploratory in nature at two areas, the Erlistoun Main line and Erilstoun East line. The program was designed to follow up on historic shallow RAB and Aircore intersections in close proximity to two parallel lines of workings. The main line of workings can be traced down to Golden Boulder. Standout intersection of **7m** @ **1.2 g/t** Au from 121m including **2m** @ **3.3 g/t Au** was intersected at the northern extent of the Main line of workings. (Figure 8)



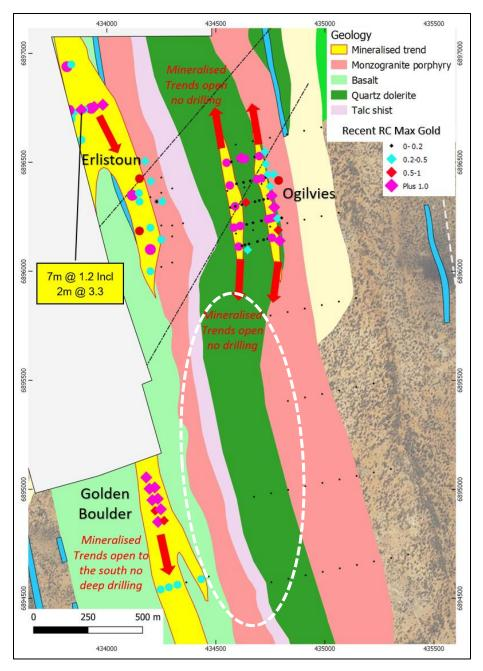


Figure 8 - Drilling results at Erlistoun, also showing other targets.

Next Steps

GSN plans to input all the recent RC drill results and evaluate all four regional targets in light of the new data, with the intention to progress them through the exploration pipeline. Significant intersections at all four targets is highly encouraging and re-ranking of the targets is underway to determine the appropriate follow-up exploration program for each target.

This regional RC drill campaign enables a kilometer long cross section of the bedrock lithology to be generated which aids GSN to identify new targets and brings a deeper understanding of the Duketon Belt. Multi-element analysis of these holes is underway to assist in identifying alteration signatures and consolidate the geology of the district.



A four-day field workshop evaluating the structural architecture of the Laverton district and the implications on GSN's project portfolio is planned for early October, led by Marcus Willson from Outcrop Exploration. It is anticipated that this workshop will aid in target evaluation and the identification of additional targets.

Once the review is complete the next regional exploration program will be announced, at this stage follow up drill programs are recommended at all four targets.

Furthermore, the Company anticipates announcing more RC drill results from the Southern Star Gold Deposit very soon.

This announcement is authorised by the Executive Chairman of GSN.

For Further Information Contact:

John Terpu, Executive Chairman; or

Sean Gregory, CEO

+61 8 9240 4111

About Great Southern Mining

Great Southern Mining Limited is a leading Australian listed gold exploration company. With significant land holdings in the world-renowned gold districts of Laverton in Western Australia and Mt Carlton in North Queensland, all projects are located within 25km of operating gold mills and major operations.

The Company's focus is on creating shareholder wealth through efficient exploration programs and strategic acquisitions of projects that complement the Company's existing portfolio of quality assets.

For further information regarding Great Southern Mining Limited please visit the ASX platform (ASX:GSN) or the Company's website <u>www.gsml.com.au</u>.

Competent Person's Statement

The information in this report that relates to Exploration Results is based on information compiled or reviewed by Simon Buswell-Smith, a Competent Person who is a Member of the Australian Institute of Geoscientists. Mr. Buswell-Smith is a full-time employee of the Great Southern Mining Limited. Mr. Buswell-Smith has sufficient experience that is relevant to the style of mineralisation and type of deposit under consideration and to the activity being undertaken to qualify as a Competent Person as defined in the 2012 Edition of the 'Australasian Code for Reporting of Exploration Results, Mineral Resources and Ore Reserves'. Mr. Buswell-Smith consents to the inclusion in the report of the matters based on his information in the form and context in which it appears.

Forward Looking Statements

Forward-looking statements are only predictions and are not guaranteed. They are subject to known and unknown risks, uncertainties and assumptions, some of which are outside the control of the Company. Past performance is not necessarily a guide to future performance and no representation or warranty is made as to the likelihood of achievement or reasonableness of any forward-looking statements or other forecast. The occurrence of events in the future are subject to risks, uncertainties and other factors that may cause the Company's actual results, performance or achievements to differ from those referred to in this announcement. Given these uncertainties, recipients are cautioned not to place reliance on forward looking statements. Any forward-looking statements in this announcement speak only at the date of issue of this announcement. Subject to any continuing obligations under applicable law and the ASX Listing Rules, the Company, its directors, officers, employees and agents do not give any assurance or guarantee that the occurrence of the events referred to in this announcement will occur as contemplated.



Drillhole	Prospect/Target	Easting	Northing	Dip	Azimuth	Depth
21ERRC0001	Erlistoun	434229	6896320	-60	270	115
21ERRC0002	Erlistoun	434255	6896321	-60	270	139
21ERRC0003	Erlistoun	434203	6896413	-60	270	103
21ERRC0004	Erlistoun	434176	6896505	-60	270	97
21ERRC0005	Erlistoun	433883	6896741	-60	270	139
21ERRC0006	Erlistoun	433942	6896754	-60	270	139
21ERRC0007	Erlistoun	433982	6896764	-60	270	139
21GBRC0001	Golden Boulder	434181	6895054	-60	250	109
21GBRC0002	Golden Boulder	434196	6895002	-60	250	91
21GBRC0003	Golden Boulder	434220	6895008	-60	250	115
21GBRC0004	Golden Boulder	434234	6894956	-60	250	91
21GBRC0005	Golden Boulder	434209	6894950	-60	250	121
21GBRC0006	Golden Boulder	434222	6894901	-60	250	91
21GBRC0007	Golden Boulder	434248	6894908	-60	250	127
21GBRC0008	Golden Boulder	434235	6894850	-60	250	97
21GBRC0009	Golden Boulder	434263	6894856	-60	250	133
210GRC0001	Ogilvies	434783	6896242	-60	270	139
210GRC0002	Ogilvies	434802	6896245	-60	270	91
210GRC0003	Ogilvies	434739	6896445	-60	250	103
210GRC0004	Ogilvies	434766	6896445	-60	270	157
210GRC0005	Ogilvies	434749	6896389	-60	270	102
210GRC0006	Ogilvies	434756	6896347	-60	270	115
210GRC0007	Ogilvies	434768	6896294	-60	270	109
210GRC0008	Ogilvies	434786	6896189	-60	270	127
210GRC0009	Ogilvies	434793	6896140	-60	270	133
210GRC0010	Ogilvies	434729	6896492	-60	270	151
210GRC0011	Ogilvies	434725	6896548	-60	270	157
210GRC0012	Ogilvies	434616	6896519	-60	270	115
210GRC0013	Ogilvies	434638	6896316	-60	270	145
210GRC0014	Ogilvies	434646	6896098	-60	270	127
21SSRC0025	OWW	438447	6880193	-60	270	102
21SSRC0026	OWW	438452	6880192	-60	270	90
21SSRC0027	OWW	438456	6880190	-60	270	139
21SSRC0028	OWW	438561	6879855	-60	270	103
21SSRC0029	OWW	438579	6879862	-60	270	115
21SSRC0030	OWW	438625	6879774	-60	270	139
21SSRC0031	OWW	438573	6879952	-60	270	127
21SSRC0032	OWW	438876	6879866	-60	270	103
21SSRC0033	OWW	438894	6879872	-60	270	127
21SSRC0034	OWW	438914	6879820	-60	270	85

Table 1 - Recent drillhole locations



Table 2 - Significant Intersections for One Weight Wonder (Significant Intercepts are >1m @ 0.1g/t Au with a maximum internal dilution of 2 metre for intervals. * Indicates portion or all of the intersection contains 4m composites).

Hole ID	Depth From	Depth To	Interval Width	Au g/t
21SSRC0025	30	36	6	0.7
incl	30	31	1	1.6
	73	75	2	0.3
	79	80	1	1.7
	98	99	1	0.2
21SSRC0026	aband			
21SSRC0027	78	83	5	0.2
	115	117	2	2.2
incl	115	116	1	4.1
21SSRC0028	37	43	6	0.5
	44	48	4	0.1*
	51	55	4	0.1
	85	87	2	0.4
21SSRC0029	76	83	7	0.6
incl	79	81	2	1.2
21SSRC0030	86	90	4	0.2
	99	106	7	1.5
incl	99	102	3	2.5
	124	125	1	0.4
21SSRC0031	63	64	1	0.1
	67	69	2	0.2
	104	107	3	0.2
	111	112	1	0.2
21SSRC0032	59	61	2	0.2
21SSRC0033	80	83	3	0.7
incl	80	81	1	1.6
21SSRC0034	aband			

 Table 3 - Significant Intersections for Golden Boulder (Significant Intercepts are >1m @ 0.1g/t Au with a maximum internal dilution of 2 metre for intervals. * Indicates portion or all of the intersection contains 4m composites).

Hole ID	Depth From	Depth To	Interval Width	Au g/t
21GBRC0001	16	20	4	0.1*
	49	54	5	3.3
incl	50	51	1	12.3
	73	74	1	1.2



85 86 1 0.1 21GBRC0002 16 32 16 0.8* incl 16 20 4 2.0* 36 44 8 0.1 48 49 1 0.1 48 49 1 0.1 48 49 1 0.1 48 49 1 0.1 48 69 1 2.5 21GBRC0003 24 32 8 0.5* incl 68 69 1 0.2 40 48 8 1.0* 0.2 59 60 1 0.2 0.6 incl 82 83 1 2 98 99 1 0.1 1.2 161 55 59 4 0.6* incl 32 36 12 0.6 incl 32 36 4 0.2* 90 91 1 0.3 1.6 incl 32	Hole ID	Depth From	Depth To	Interval Width	Au g/t
incl 16 20 4 2.0* 36 44 8 0.1 48 49 1 0.1 37 43 6 0.5 67 70 3 1.1 incl 68 69 1 2.5 21GBRC0003 24 32 8 0.5* incl 24 28 4 1.0* 40 48 8 1.0* 1.0* 40 48 8 1.0* 1.0* 59 60 1 0.2 1.6 1.6 165 66 1 0.5 1.6 1.6 incl 82 83 1 2 1.6 161 55 59 4 1.6 162 32 36 4 1.8* 162 16 0.2* 0.6 1.6 162 32 36 4 0.3*		85	86	1	0.1
36 44 8 0.1 48 49 1 0.1 37 43 6 0.5 67 70 3 1.1 incl 68 69 1 2.5 21GBRC0003 24 32 8 0.5* incl 24 28 4 1.0* 40 48 8 1.0* 40 48 8 1.0* 59 60 1 0.2 65 66 1 0.5 82 86 4 0.6 incl 82 83 1 2 98 99 1 0.1 1 21GBRC0004 48 52 4 0.1* 161 55 59 4 1.6 1101 32 36 4 1.8* 1101 32 36 4 1.8* 1101 1.3	21GBRC0002	16	32	16	0.8*
A8 A9 1 0.1 37 43 6 0.5 67 70 3 1.1 incl 68 69 1 2.5 21GBRC0003 24 32 8 0.5* incl 24 28 4 1.0* 40 48 8 1.0* 40 48 8 1.0* 65 66 1 0.2 65 66 1 0.5 82 86 4 0.6 incl 82 83 1 2 98 99 1 0.1 1 21GBRC0004 48 52 4 0.1* 53 65 12 0.6 16 incl 55 59 4 1.6 21GBRC0005 28 44 16 0.6* incl 32 36 4 .8* 90	incl	16	20	4	2.0*
37 43 6 0.5 67 70 3 1.1 incl 68 69 1 2.5 21GBRC0003 24 32 8 0.5* incl 24 28 4 1.0* 40 48 8 1.0* 59 60 1 0.2 65 66 1 0.5 82 86 4 0.6 incl 82 83 1 2 98 99 1 0.1 1 21GBRC0004 48 52 4 0.1* 53 65 12 0.6 1 incl 55 59 4 1.6 21GBRC0005 28 44 16 0.6* incl 32 36 4 1.8* 90 91 1 0.3 3 21GBRC0006 4 8 4 <t< td=""><td></td><td>36</td><td>44</td><td>8</td><td>0.1</td></t<>		36	44	8	0.1
67 70 3 1.1 incl 68 69 1 2.5 21GBRC0003 24 32 8 0.5* incl 24 28 4 1.0* 40 48 8 1.0* 40 48 8 1.0* 59 60 1 0.2 65 66 1 0.5* 82 86 4 0.6 incl 82 83 1 2 98 99 1 0.1 21 21GBRC0004 48 52 4 0.1* 53 65 12 0.6 16 incl 55 59 4 1.6 21GBRC0005 28 44 16 0.6* incl 32 36 4 1.8* 64 76 16 0.2* 0 90 91 1 0.3 <		48	49	1	0.1
incl 68 69 1 2.5 21GBRC0003 24 32 8 0.5* incl 24 28 4 1.0* 40 48 8 1.0* 59 60 1 0.2 65 66 1 0.5 82 86 4 0.6 incl 82 83 1 2 98 99 1 0.1 1 21GBRC0004 48 52 4 0.1* 53 65 12 0.6 16 incl 55 59 4 1.6 21GBRC0005 28 44 16 0.6* incl 32 36 4 1.8* 90 91 1 0.3 3 21GBRC0005 28 44 16 0.2* 90 91 1 0.3 3 21GBRC0006 4 <td></td> <td>37</td> <td>43</td> <td>6</td> <td>0.5</td>		37	43	6	0.5
21GBRC0003 24 32 8 0.5* incl 24 28 4 1.0* 40 48 8 1.0* 59 60 1 0.2 65 66 1 0.5 82 86 4 0.6 incl 82 83 1 2 98 99 1 0.1 1 21GBRC0004 48 52 4 0.1* 53 65 12 0.6 16 incl 55 59 4 1.6 21GBRC0005 28 44 16 0.6* incl 32 36 4 1.8* 90 91 1 0.3 3 21GBRC0005 28 44 16 0.2* 90 91 1 0.3 3 21GBRC0006 4 8 4 0.3* 40 48 8 0.5* 4 56 64 8 0.4*		67	70	3	1.1
incl 24 28 4 1.0* 40 48 8 1.0* 59 60 1 0.2 65 66 1 0.5 82 86 4 0.6 incl 82 83 1 2 98 99 1 0.1 21GBRC0004 48 52 4 0.1* 53 65 12 0.6 16 incl 55 59 4 1.6 21GBRC0005 28 44 16 0.6* incl 32 36 4 1.8* 64 76 16 0.2* 0 90 91 1 0.3 1 21GBRC0006 4 8 4 0.3* 40 48 8 0.5* 1 56 64 8 0.4* 0.4* 75 77 2 0.6 1 88 91 3 0.3 3 <	incl	68	69	1	2.5
40 48 8 1.0* 59 60 1 0.2 65 66 1 0.5 82 86 4 0.6 incl 82 83 1 2 98 99 1 0.1 21GBRC0004 48 52 4 0.1* 53 65 12 0.6 incl 55 59 4 1.6 21GBRC0005 28 44 16 0.6* incl 32 36 4 1.8* 90 91 1 0.3 2 21GBRC0006 4 8 4 0.3* 90 91 1 0.3 3 21GBRC0006 4 8 0.5* 3 103 75 77 2 0.6 81 82 1 0.1 3 88 91 3 0.3 3 21GBRC0007 60 61 1 1.0 88	21GBRC0003	24	32	8	0.5*
59 60 1 0.2 65 66 1 0.5 82 86 4 0.6 incl 82 83 1 2 98 99 1 0.1 21GBRC0004 48 52 4 0.1* 53 65 12 0.6 incl 55 59 4 1.6 21GBRC0005 28 44 16 0.6* incl 32 36 4 1.8* 64 76 16 0.2* 90 91 1 0.3 21GBRC0006 4 8 4 0.3* 90 91 1 0.3 1 21GBRC0006 4 8 0.5* 5 66 64 8 0.4* 0.4* 75 777 2 0.6 3 88 91 3 0.3 3	incl	24	28	4	1.0*
65 66 1 0.5 82 86 4 0.6 incl 82 83 1 2 98 99 1 0.1 21GBRC0004 48 52 4 0.1* 53 65 12 0.6 incl 55 59 4 1.6 21GBRC0005 28 44 16 0.6* incl 32 36 4 1.8* 64 76 16 0.2* 90 91 1 0.3 21GBRC0006 4 8 4 0.3* 90 91 1 0.3 1 21GBRC0006 4 8 0.5* 1 81 82 1 0.1 1 82 91 3 0.3 3 21GBRC0007 60 61 1 1.0 88 91 3 0.3		40	48	8	1.0*
82 86 4 0.6 incl 82 83 1 2 98 99 1 0.1 21GBRC0004 48 52 4 0.1* 53 65 12 0.6 incl 55 59 4 1.6 21GBRC0005 28 44 16 0.6* incl 32 36 4 1.8* 64 76 16 0.2* 90 91 1 0.3 21GBRC0006 4 8 4 0.3* 90 91 1 0.3 1 21GBRC0006 4 8 4 0.3* 21GBRC0006 4 8 0.5* 1 81 82 1 0.1 1 88 91 3 0.3 3 21GBRC0007 60 61 1 1.0 67 69 2		59	60	1	0.2
incl 82 83 1 2 98 99 1 0.1 21GBRC0004 48 52 4 0.1* 53 65 12 0.6 incl 55 59 4 1.6 21GBRC0005 28 44 16 0.6* incl 32 36 4 1.8* 64 76 16 0.2* 90 91 1 0.3 21GBRC0006 4 8 4 0.3* 106 75 77 2 0.6 81 82 1 0.1 1 88 91 3 0.3 3 21GBRC0007 60 61 1 1.0 67 69 2 0.7 3 93 94 1 0.2 3 93 94 1 0.2 103		65	66	1	0.5
98 99 1 0.1 21GBRC0004 48 52 4 0.1* 53 65 12 0.6 incl 55 59 4 1.6 21GBRC0005 28 44 16 0.6* incl 32 36 4 1.8* incl 32 36 4 1.8* 90 91 1 0.3 3 21GBRC0006 4 8 4 0.3* 90 91 1 0.3 3 21GBRC0006 4 8 4.5* 3 90 91 1 0.3 3 21GBRC0006 4 8 4.5* 3 40 48 8 0.5* 3 56 644 8 0.4* 3 81 82 1 0.1 3 88 91 3 0.3 3 21GBRC0007 60 61 1 1.0 67 69		82	86	4	0.6
21GBRC0004 48 52 4 0.1* 53 65 12 0.6 incl 55 59 4 1.6 21GBRC0005 28 44 16 0.6* incl 32 36 4 1.8* 64 76 16 0.2* 90 91 1 0.3 21GBRC0006 4 8 4 0.3* 90 91 1 0.3 1 21GBRC0006 4 8 0.5* 0.6 81 82 1 0.1 0.1 88 91 3 0.3 0.3 21GBRC0007 60 61 1 1.0 67 69 2 0.7 0.5 75 76 1 0.3 0.3 93 94 1 0.2 103 108 5 1.2	incl	82	83	1	2
53 65 12 0.6 incl 55 59 4 1.6 21GBRC0005 28 44 16 0.6* incl 32 36 4 1.8* 64 76 16 0.2* 90 91 1 0.3 21GBRC0006 4 8 4 0.3* 90 91 1 0.3 21 90 91 1 0.3 21 21GBRC0006 4 8 4 0.3* 40 48 8 0.5* 3 40 48 8 0.5* 3 56 64 8 0.4* 3 0.3 81 82 1 0.1 3 0.3 21GBRC0007 60 61 1 1.0 3 67 69 2 0.7 3 3 3 93 94 1<		98	99	1	0.1
incl 55 59 4 1.6 21GBRC0005 28 44 16 0.6* incl 32 36 4 1.8* 64 76 16 0.2* 90 91 1 0.3 21GBRC0006 4 8 4 0.3* 21GBRC0006 4 8 4 0.3* 21GBRC0006 4 8 0.5* 64 40 48 8 0.5* 56 644 8 0.4* 75 777 2 0.6 81 82 1 0.1 88 91 3 0.3 21GBRC0007 60 61 1 1.0 67 69 2 0.7 2 93 94 1 0.2 3 93 94 1 0.2 103	21GBRC0004	48	52	4	0.1*
21GBRC0005 28 44 16 0.6* incl 32 36 4 1.8* 64 76 16 0.2* 90 91 1 0.3 21GBRC0006 4 8 4 0.3* 21GBRC0006 4 8 4 0.3* 40 48 8 0.5* 56 64 8 0.4* 75 77 2 0.6 81 82 1 0.1 88 91 3 0.3 21GBRC0007 60 61 1 1.0 67 69 2 0.7 2 93 94 1 0.2 1 103 108 5 1.2 103		53	65	12	0.6
incl 32 36 4 1.8* 64 76 16 0.2* 90 91 1 0.3 21GBRC0006 4 8 4 0.3* 40 48 8 0.5* 56 64 8 0.4* 75 77 2 0.6 81 82 1 0.1 88 91 3 0.3 21GBRC0007 60 61 1 1.0 67 69 2 0.7 75 76 1 0.3 93 94 1 0.2 103 108 5 1.2	incl	55	59	4	1.6
64 76 16 0.2* 90 91 1 0.3 21GBRC0006 4 8 4 0.3* 40 48 8 0.5* 56 64 8 0.4* 75 77 2 0.6 81 82 1 0.1 88 91 3 0.3 21GBRC0007 60 61 1 1.0 67 69 2 0.7 0.3 93 94 1 0.2 0.3 103 108 5 1.2 0.3	21GBRC0005	28	44	16	0.6*
90 91 1 0.3 21GBRC0006 4 8 4 0.3* 40 48 8 0.5* 56 64 8 0.4* 75 77 2 0.6 81 82 1 0.1 88 91 3 0.3 21GBRC0007 60 61 1 1.0 67 69 2 0.7 75 76 1 0.3 93 94 1 0.2 103 108 5 1.2	incl	32	36	4	1.8*
21GBRC0006 4 8 4 0.3* 40 48 8 0.5* 56 64 8 0.4* 75 77 2 0.6 81 82 1 0.1 88 91 3 0.3 21GBRC0007 60 61 1 1.0 67 69 2 0.7 75 76 1 0.3 93 94 1 0.2 103 108 5 1.2		64	76	16	0.2*
40 48 8 0.5^* 56 64 8 0.4^* 75 77 2 0.6 81 82 1 0.1 88 91 3 0.3 21GBRC0007 60 61 1 1.0 67 69 2 0.7 75 76 1 0.3 93 94 1 0.2 103 108 5 1.2		90	91	1	0.3
56 64 8 0.4* 75 77 2 0.6 81 82 1 0.1 88 91 3 0.3 21GBRC0007 60 61 1 1.0 67 69 2 0.7 75 76 1 0.3 93 94 1 0.2 103 108 5 1.2	21GBRC0006	4	8	4	0.3*
75 77 2 0.6 81 82 1 0.1 88 91 3 0.3 21GBRC0007 60 61 1 1.0 67 69 2 0.7 75 76 1 0.3 93 94 1 0.2 103 108 5 1.2		40	48	8	0.5*
81 82 1 0.1 88 91 3 0.3 21GBRC0007 60 61 1 1.0 67 69 2 0.7 75 76 1 0.3 93 94 1 0.2 103 108 5 1.2		56	64	8	0.4*
88 91 3 0.3 21GBRC0007 60 61 1 1.0 67 69 2 0.7 75 76 1 0.3 93 94 1 0.2 103 108 5 1.2		75	77	2	0.6
21GBRC0007606111.0676920.7757610.3939410.210310851.2		81	82	1	0.1
67 69 2 0.7 75 76 1 0.3 93 94 1 0.2 103 108 5 1.2		88	91	3	0.3
75 76 1 0.3 93 94 1 0.2 103 108 5 1.2	21GBRC0007	60	61	1	1.0
93 94 1 0.2 103 108 5 1.2		67	69	2	0.7
103 108 5 1.2		75	76	1	0.3
		93	94	1	0.2
inal 107 109 4 44		103	108	5	1.2
	incl	107	108	1	4.1
117 118 1 0.2		117	118	1	0.2
120 121 1 0.6		120	121	1	0.6
21GBRC0008 24 28 8 0.4*	21GBRC0008	24	28	8	0.4*



Hole ID	Depth From	Depth To	Interval Width	Au g/t
	36	40	4	0.5*
	48	52	4	0.1*
	60	63	3	0.5
	65	66	1	0.9
	69	70	1	1.0
	74	79	5	0.5
incl	77	78	1	1.7
	80	82	2	0.2
21GBRC0009	52	56	4	0.8*
	60	64	4	0.2*
	100	104	4	0.5*
	116	120	4	0.2*
	128	132	4	0.3*

Table 4 - Significant Intersections for Oglivies (Significant Intercepts are >1m @ 0.1g/t Au with a maximum internal dilution of2 metre for intervals. * Indicates portion or all of the intersection contains 4m composites).

Hole ID	Depth From	Depth To	Interval Width	Au g/t
210GRC0001	45	46	1	0.5
210GRC0003	44	48	4	0.2*
	74	75	1	0.1
210GRC0004	43	49	6	0.2
	54	56	2	0.3
	74	75	1	0.1
210GRC0005	38	39	1	0.2
210GRC0006	32	40	8	2.1*
incl	32	36	4	3.7*
210GRC0007	24	32	8	1.0*
incl	24	28	4	1.7*
210GRC0008	47	54	8	0.3
	101	102	1	0.2
210GRC0009	50	58	8	1.1
incl	50	51	1	2.0
210GRC0010	16	20	4	0.2*
210GRC0011	20	32	12	0.3*
210GRC0012	101	108	7	1.1
incl	102	104	2	2.5
210GRC0013	144	145	1	0.7
210GRC0014	113	116	3	0.1



Hole ID	Depth From	Depth To	Interval Width	Au g/t
21ERRC0002	123	124	1	0.2
21ERRC0003	94	95	1	0.2
21ERRC0004	91	92	1	0.2
21ERRC0005	40	41	1	0.1
	50	51	1	0.2
	59	64	5	0.4
incl	59	60	1	1.4
	88	89	1	0.2
	121	128	7	1.2
incl	121	123	2	3.3
	131	138	7	0.5
	133	134	1	2.2
21ERRC0006	32	36	4	1.9*
	44	48	4	0.1*
	68	72	4	0.4*
	83	84	1	0.1
	114	116	2	1.0
incl	114	115	1	1.9
21ERRC0007	80	88	8	1.1*
incl	80	84	4	2.0

 Table 5 - Significant Intersections for Erlistoun (Significant Intercepts are >1m @ 0.1g/t Au with a maximum internal dilution of 2 metre for intervals. * Indicates portion or all of the intersection contains 4m composites).

JORC Code 2012 Edition – Table 1

Section 1 Sampling Techniques and Data

Criteria	Commentary
Sampling techniques	 RC drill cuttings were collected over 1m intervals via cyclone into plastic bags (15-35 kg of sample material): For RC assay sampling, 1-3kg of sample was split from each 1meter sample length via a cone splitter. The cyclone was manually cleaned at the completion of each rod and thoroughly cleaned at the completion of each hole. The 1-3kg samples were pulverised to produce 50g charge for fire assay. 4-meter comps via spear method and have been taken for the portion of the hole that is interpreted to not be within the main zone of mineralisation. The anomalous 4m samples may be assayed in 1m intervals. No reassays have been taken to date. No QAQC has been apply to 4m portion of sampling. RC samples were collected and submitted for analysis at Bureau Vertas in Perth for Fire assay analysis. Field QC procedures for 1m sampling involved the use of Certified Reference Materials (CRM's) as assay standards, and blanks.



Criteria	Commentary
Drilling techniques	 The drilling operation was undertaken by experienced drilling contractor PXD Drilling. Reverse Circulation (RC) drilling was conducted with a modern truck mounted Schramm. RC samples were obtained utilising high pressure and high-volume compressed air using RC 143mm diameter face bit. Holes orientations were surveyed using a Reflex-multi at 30m intervals.
Drill sample recovery	 RC sample recoveries of less than approximately 80% are noted in the geological/sampling log with a visual estimate of the actual recovery. Very few samples were recorded with recoveries of less than 80%. Wet RC samples are recorded in logs with only a small portion (5%) detected
Logging	 All RC drilling was logged at the rig by an experienced geologist. Lithology, veining, mineralisation, alteration, weathering and oxidation were recorded; Evidence for structural features is noted. RC logging is qualitative and descriptive in nature representative portions of samples were retained in chip trays for future reference. All data was recorded/logged in the field in Log Chief deposit and subsequently transferred to the electronic drillhole database (DataShed5).
Sub-sampling techniques and sample preparation	 RC samples (nominal 15-35 kg weight) were split through a cyclone splitter, and a 2-3 kg sub-sample submitted as the primary sample for assay. 4-meter comps have been taken for the portions of the drilling. The anomalous 4m samples may be assayed in 1m intervals. 4m assays have been received to date and are anomolus values have been highlighted in Table. Field duplicates were taken every 50 samples (1m samples) as a control on sample representivity. Sample size is regarded as appropriate.
Quality of assay data and laboratory tests	 Assay technique is Fire assay and is regarded as total Assaying of the RC drilling samples are being conducted by Bureau Veritas, Perth. Field QC procedures involved the use of Certified Reference Materials (CRM's) as assay standards, in conjunction with duplicates and blanks. The results of this analysis are reviewed when results are received. The fire assay gold analyses undertaken are considered a total assay method and is an appropriate assay method for the target-style mineralisation. Standard lab QC was also implemented as part of the geochemical testing protocol. No geophysical tools have been applied to the samples, or down hole, at this stage.
Verification of sampling and assaying	Results are verified by the geologist before importing into Datashed. No twin holes have been conducted Data is collected by tablet in the field and is imported into Datashed5. RC Field QC procedures involved the use of Certified Reference Materials (CRM's) as assay standards and blanks. Field duplicates were collected also undertaken. Assay data is reviewed prior to importing into Datashed no adjustments are made to raw assay files.
Location of data points	 All data location points referred to in this report are in: Datum: Geodetic Datum of Australia 94 (GDA94) Projection: Map Grid of Australia (MGA) Zone: Zone 51 All collar surveys were completed using handheld GPS (+/- 5m accuracy). Drill rig alignment was attained using a handheld compass and verified with downhole surveys collected near-surface followed by approximately every 30m.



Criteria	Commentary
	 Downhole surveys were routinely carried out, generally on continuous measure, conducted using Reflex-multishot. The 3D location of individual samples is considered to be adequately established and in line with industry standards for this stage of exploration. Topography is nominal at this stage holes will be picked up using a DGPS in the future
Data spacing and distribution	 The drill hole spacing ranges is not systematic; however most holes are drilled at 250° across the regional strike. Drill hole collar positions are based solely on the drilling of specific exploration targets. The RC drill holes were planned to test the extension or down plunge extension of the ore body. Other RC drilling holes were designed over areas of interest from field mapping activities. Sampling of RC cuttings has been undertaken at 1m intervals at areas of interest, appropriate high-grade mineralisation. The current drill hole spacing and distribution is not sufficient to establish the degree of geological and grade continuity appropriate for the Mineral Resource and Ore Reserve estimation procedure and classification. 4m sampling compositing has been applied to areas of less interest and for regional exploration holes.
Orientation of data in relation to geological structure	 The drill holes have been designed to cross cut the main lithology at 250° or 270° in most cases. No drilling orientation and/or sampling bias has been recognised at this time.
Sample security	 Logging has been carried out by GSN and contract personal who were always on-site during drilling. No third parties have been allowed access to the samples. Samples were shipped directly from site to a secure stored site in Laverton to undergo evaluation. Select samples for geochemical analysis were transported from Laverton to Bureau Veritas in Perth where upon receipt the samples are officially checked in and appropriate chain of custody documentation received. All sample information is kept in paper and digital form. Digital data is backed up onto the Company server regularly and then externally backed up daily.
Audits or reviews	No audits or reviews have been conducted.

Section 2 Reporting of Exploration Results

Criteria	Commentary
Mineral tenement and land tenure status	The tenement E38/3501 and E38/3518are in good standing and was granted on February 17 2021 and July 27 2020 respectively. Great Southern Mining is the holder of both tenements.
Exploration done by other parties	Relevant exploration done by other parties are outlined in the body of this report or previous GSN ASX announcements.
Geology	The Duketon Greenstone Belt is comprised of mafic and ultramafic rocks, felsic volcanic and volcaniclastic rocks, and associated clastic sedimentary rocks. The contacts with bounding granitic rocks are typically intensely deformed. Axial surfaces of folds typically trend north-northwest with limbs commonly sheared by major structures. The major regional scale structures are a key element for large scale gold deposition and three of these mineralised structures strike through the new tenements and are highly prospective areas for gold accumulation. The Erlistoun Queen trend is defined by a multi-lined set of historic workings that consists of over 50 shallow shafts that strike north-northwest, parallel to a major mineralised structure. Other Targets geology are described in the body of the report



Criteria	Commentary
Drill hole Information	All the drill holes reported in this report are summarized in in the report
	Easting and northing are given in MGA94 – Zone 51 coordinates.
	RL is AHD
	Dip is the inclination of the hole from the horizontal. Azimuth is reported in magnetic degrees as the direction the hole is drilled.
	Down hole length is the distance measured along the drill hole trace. Intersection length is the thickness of an anomalous gold intersection measured along the drill hole trace.
	Hole length is the distance from the surface to the end of the hole measured along the drill hole trace.
Data aggregation methods	Significant assay intervals are recorded above 0.1g/t Au with a maximum internal dilution of 2m. no top cuts applied.
	A breakdown of the high-grade Interval is shown in the body of the report.
Relationship between mineralisation widths	All significant intersections are quoted as downhole widths. The mineralisation has a near vertical orientation most holes are drilled at a -60-degree dip which is industry standard.
and intercept lengths	All lengths are reported as downhole and the section in the body of the report displays the relationship between drill hole angle and mineralisation interpretation.
Diagrams	Relevant Diagrams are included in the body of this report.
Balanced reporting	All matters of importance have been included.
Other substantive exploration data	All relevant information has been included.
Further work	Future exploration includes assessment of recent drill results. Mineralisation is open along strike and at depth. Diagrams highlight potential area of interest for follow up work.