ASX:LEG



Paydirt Nickel Conference



This is not a disclosure document. Any material used in this presentation is a summary of selected data, and any investor in Legend Mining Limited should refer to all Legend Mining Limited ASX releases and statutory reports before considering to invest in the company.

Any forward looking information in this presentation has been prepared on the basis of a number of assumptions that may prove not to be correct. Neither Legend Mining Limited, nor its officers, employees and advisors make or give any representation, warranty or guarantee in relation to this presentation.

Legend Mining Limited reserves the right to update, amend or supplement the Information in this presentation at any time in its absolute discretion without incurring any obligation to do so.

The information in this presentation that relates to exploration results is based on information compiled by Mr Derek Waterfield who is a member of the Australian Institute of Geoscientists and is a full time employee of Legend Mining Limited.

Mr Derek Waterfield has sufficient experience which is relevant to the style of mineralisation and type of deposit under consideration and to the activity which he is undertaking to qualify as a Competent Person as defined in the 2012 Edition of the "Australasian Code for Reporting of Exploration Results, Mineral Resources and Ore Reserves" (the JORC Code).

Mr Derek Waterfield consents to the inclusion in this presentation of the matters that relate to exploration results in the form and context in which it appears.

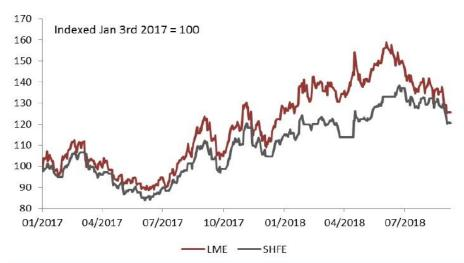


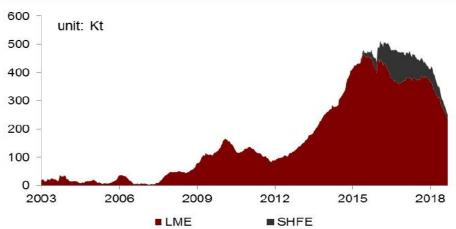


- I. Nickel Market Commentary
- 2. About Legend
 - Investment Case
 - Rockford Project Location
 - Rockford Project Activities
- 3. Summary

NICKEL MARKET COMMENTARY – ABOUT NICKEL







Nickel Prices and Inventory

- Balance in deficit since 2016, predicted to continue
- Stockpiles diminishing from peak 900Kt (2015)*
- Price increase from US\$3.80/lb to US\$5.70/lb (\$7.13 max 19/4/18)
- Tariff and trade-war talk uncertainty
 - negative sentiment stronger than expected
- Price stubbornly low
 - defies fundamentals
- Promising electric vehicle battery demand outlook

Source: BOCI Global Commodities, Reuters – Asia Nickel Conference, Jakarta, September 2018

^{*}Glencore Nov 2017



- ASX listed exploration company
- Market capitalisation ~\$70M (2B shares @ 3.5cps)
- Cash and liquids ~\$6.5M as at 30 September 2018 (includes \$3M receivable from Jindal)
- Fraser Range Rockford Project



Chairman Michael Atkins



Managing Director Mark Wilson



Exec. Director - Technical Derek Waterfield



Company Secretary Tony Walsh



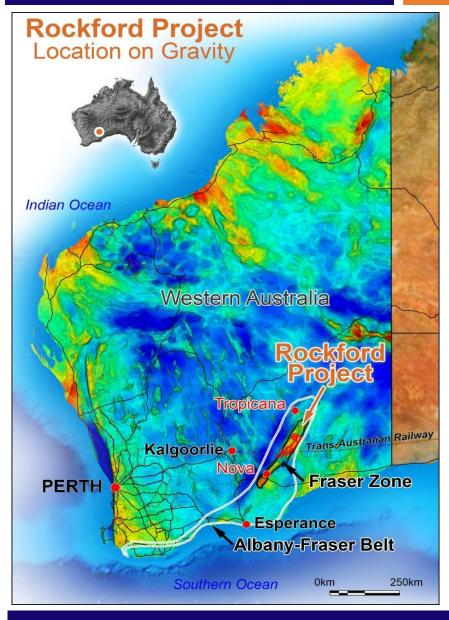
Fundamentals

- Right People
 - Experienced corporate and technical team
 - ✓ JV Partner and major shareholder
 - Creasy Group (regional experience)
- Biggest block on best street (2,621km² in Fraser Zone)
- Main Commodity Nickel (stockpiles diminishing – price rising)
- Cashed up (several years exploration funds)
- Positive aircore drilling results (December 17 June 18)
- Systematic exploration approach ongoing



PROJECT LOCATION



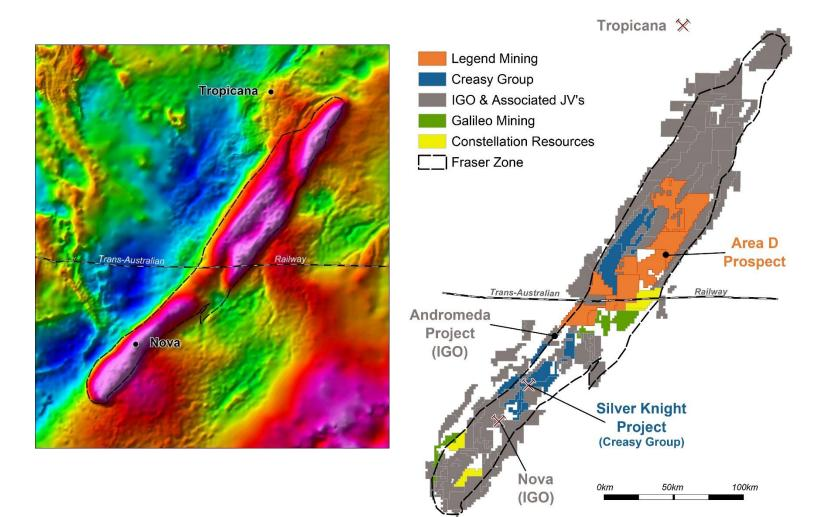


Rockford Project

- Located in northern Fraser Range district
- 120km NE of Nova / 100km S of Tropicana
- 100% within Fraser Zone (18% of total area)
- Project potential for
 - Nova style Nickel-Copper
 - Tropicana style Gold
- Infrastructure access transport, power



FRASER ZONE - MAIN PLAYERS



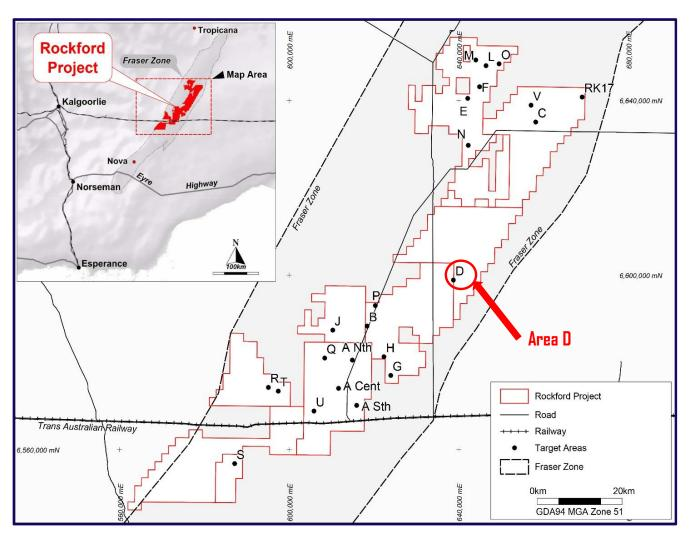
MAIN PLAYERS

- Legend
 Active & Funded
- Creasy Group
 Active & Private
- Independence ("IGO")
 Active & ~\$2.5B Mkt Cap
- Galileo MiningNew IPO Creasy backed

- ✓ Regional spend producing results value add
- ✓ Leverage play is Legend

ROCKFORD PROJECT UPDATE – SYSTEMATIC APPROACH



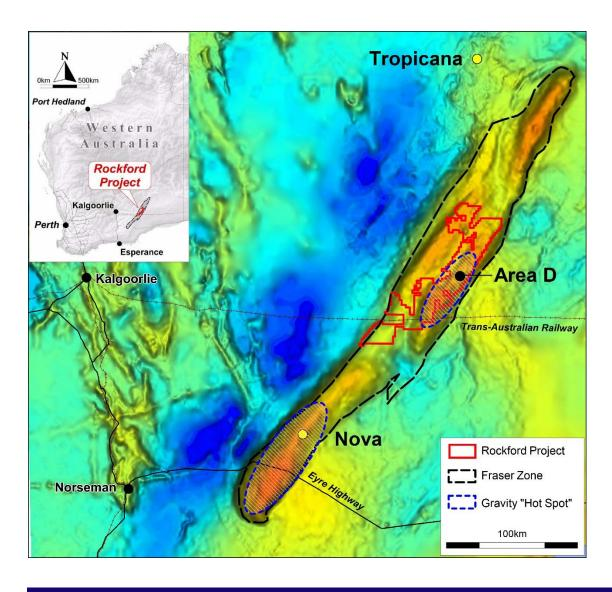


Summary to Date

- 25 Areas selected from aeromag and gravity
- 21 conductors identified by innovative MLTEM
- Drilling: 4 diamond holes for 2,652m
 10 RC holes for 2,266m
 485 aircore holes for 33,455m
- Exploration spend Sept 15 to Sept 18 \$10M (Tax refund \$2.4M)
- Area D aircore drilling success Nov 17 to Jun 18
- Still early days

AREA D – RIGHT LOCATION





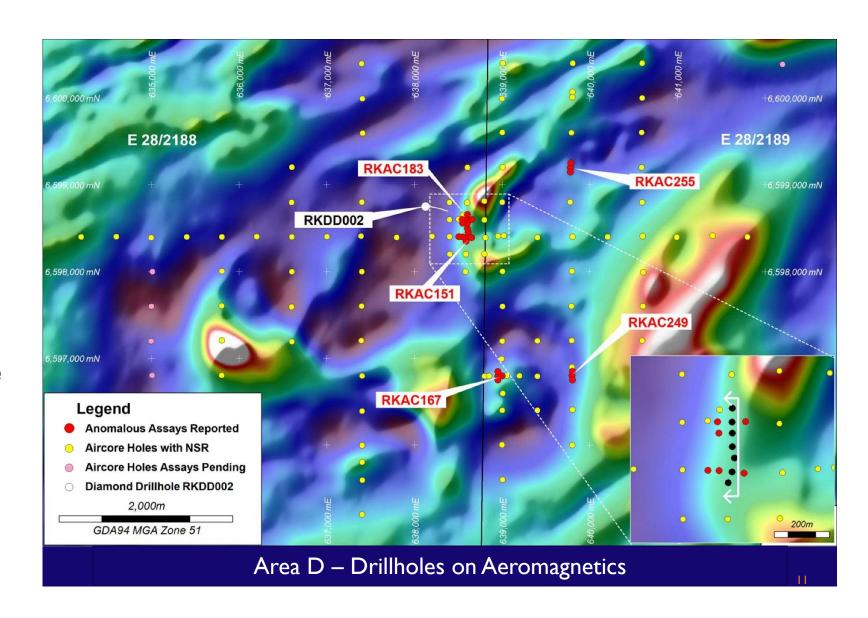
Within the Fraser Zone

- Defined by 430km long gravity "trend"
- Mapped as mafic / ultramafic intrusives
- Analogies to Thompson Belt in Canada which contains clusters of orebodies
- Contains three gravity "Hot Spots"
- Area D lies on NE margin of central HS
- Nova lies on NE margin of southern HS

AREA D - AIRCORE DRILLING




- Multiple aeromag targets within 16km x 5km feature
- RC/DD Drilling July 2016
 Positive petrology
- Nov 2017 June 2018
 153 holes for 13,315m
- Ultimate aim to generate areas of focus for innovative EM surveys
- Identified four zones of anomalous Ni-Cu-Co mineralisation within three separate intrusive bodies

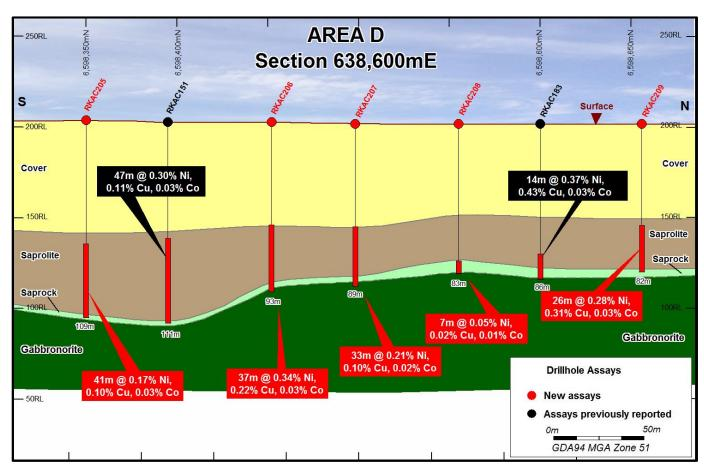


AREA D – RIGHT GEOLOGY



- Thick blanket of nickel-copper-cobalt enrichment
- All holes ended in mineralisation
- All holes ended in gabbronorite (Nova Host Rock)
- Sulphides in hole RKAC183



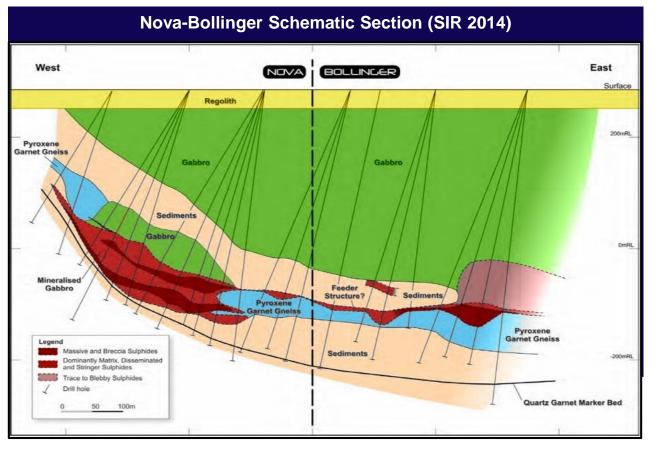


AREA D – RIGHT LITHOLOGY



- RKDD002 Ultramafic with cumulate texture containing disseminated pyrrhotite and minor pentlandite-chalcopyrite
- Sulphidic metasediments/granulite (sulphur source)
- Identified basal contact metased/gabbro right position for mineralisation

Legend's RKDD002 – Simplified Drill Log Summary	
Interval	Description
0 – 80.6m	Regolith
80.6 – 207.0m	Gabbro
207.0 – 603.5m	Mafic-Felsic Metasediments / Granulite
459.3-472.9m	Sulphidic interval
503.0-514.4m	Sulphidic interval
526.4-583.9m	Sulphidic interval
603.5 – 690.6m	Gabbro
626.3-626.8m	Sulphidic interval
661.0-661.35m	Sulphidic interval
690.6 – 717.7m	Mafic Metasediments / Granulite







2018

- Ongoing regional aircore programme – total to date 485 holes – 33,455m
- Continued systematic approach MLTEM, FLTEM, LF EM surveys
- Follow up RC/DD testing





SUMMARY





- Highly Prospective Rockford Project
 - Three years on ground <10% area first pass EM tested
- Systematic/persistent/committedgoing the distance!
- Well Funded
- Experienced Stable Team and JV Partner
- Grow Shareholder Value



SIR Nov 2011 (Nova discovery July 2012)

Fraser Range JV:

