

MORE GOLDEN OPPORTUNITIES AT FOSTER

KEY POINTS

- All gold assay results received, including high-grade results 4.31m @ 8.69g/t Au, 0.6m
 @ 10.84g/t Au, 1.8m @ 19.97g/t Au, 3.6m @ 5.15g/t Au and 1.0m @ 15.26g/t Au
- Confirms the high-grade tenor of historical drilling such as 5.0m @ 46.2g/t Au, 5.0m @ 11.46g/t Au and 1.0m @ 20.0g/t Au and documented 1920's vintage production
- Follow-up drilling at Plentiful will seek to define gold mineralisation through to surface to assess open pit potential
- Emerging opportunity identified relating to Lunnon Sediment (host to high-grade Father's Day Vein at Beta/Hunt mine)

Lunnon Metals Limited (**ASX: LM8**) (the **Company** or **Lunnon Metals**) is pleased to update the progress of gold exploration activities at its Foster-Baker (**FBA**) project, an important and emerging opportunity at its Kambalda Nickel Project (**KNP**). As the Company completes its nickel focussed Preliminary Feasibility Study (**PFS**) for Foster and Baker and awaits the 3D seismic interpretation at the Long South Gap, the Company is taking the opportunity to test a series of high-ranking gold exploration targets (first results previously reported 13 March 2024).

Final results from the recent diamond drilling (**DD**) and reverse circulation (**RC**) program have now been received with the following significant intercepts recorded (above a 1.0 g/t Au cut-off unless otherwise stated; true widths are subject to final interpretation but will likely approximate 90% of the drilled width).



LADY HERIAL PROSPECT

- **0.60m @ 10.84g/t Au** (FOS24DD_010 from 10.0m)
- **1.80m @ 19.97g/t Au** (FOS24DD_010 from 14.3m)
- 1.00m @ 15.26g/t Au (FOS24RC_010 from 8.0m)

HUSTLER PROSPECT

- 4.31m @ 8.69g/t Au (>0.5g/t Au FOS24RD_009 from 90.0m) including above 1.0g/t Au cut-off
 - o **1.05m @ 33.81g/t Au** (from 93.26m)
- **3.60m @ 5.15g/t Au** (>0.5g/t Au FOS24RD_010 from 248.7m) including above 1.0g/t Au cut-off
 - o **2.30m @ 7.72g/t Au** (from 248.7m)

HERIAL NORTH PROSPECT

- **2.00m @ 3.56g/t Au** (LBS24RC_009 from 109.0m)
- **1.00m @ 2.91g/t Au** (LBS24RC_010 from 100.0m)

These new results are consistent with the high-grade nature of historical 1920s worked lodes, particularly at Lady Herial as well as select nearby historical drill holes (for example, > 0.5g/t Au cut-off: **5.0m @ 46.2g/t Au** and **5.0m @ 11.46g/t Au** and >1.0g/t Au cut-off **1.0m @ 20.0g/t Au**). Multiple other significant intersections were recorded in virtually all drill holes. Annexure 2 provides full

details of all current drilling at the various gold prospects tested and historical intercepts at Lady Herial. The Company holds all mineral rights over the FBA project, except gold in specific "Excluded Areas" (shown as red polygons on **Figure 2** below).

¹ Refer to the Company's Prospectus (lodged 11 June 2021) for further details. Gold Fields St Ives has a right of first refusal on any gold offtake.



The Company is targeting gold prospects on its tenements at FBA that can potentially deliver near-surface gold mineralisation that may be amenable to open pit mining in the short to medium term whilst the size and scale of any discovery is more fully investigated, particularly at depth.

Managing Director, Edmund Ainscough, commenting said:

"The beauty of Kambalda is that it hosts world-class nickel and gold camps. 1.6Mt of nickel metal and over 15Moz of gold has been mined since the 1960s and 1980s respectively². Basically, anything is possible and the discovery opportunity for both metals is exciting. Remember, we found Baker, nearly 31,000t of metal³ at over 3.0% Ni grade in the top few hundred metres below surface surrounded by historical $100m \times 100m$ spaced drilling by WMC that had missed the high-grade!

There is an array of different sized gold deposits on our immediate doorstep at Foster-Baker, from massive (>3.5Moz⁴ at both Victory and Argo-Athena-Hamlet) to modest and small. This is the perfect back drop to our gold program and to say we are pleased with the results from the first pass test of six prospects is an understatement. We will definitely be taking Plentiful forward as soon as possible and Lady Herial and Hustlers sit immediately adjacent to our Foster nickel mine and the 56,800t of nickel metal hosted there in Mineral Resource³.

Kambalda is the ideal place to execute a dual nickel and gold focus, noting that WMC operated just such a combined business at Kambalda from the 1980s right through to 2001 and our neighbours at Beta/Hunt (TSX: Karora Resources) also benefit from exposure to both metals."

NEXT STEPS FOR GOLD PROGRAM

All targets tested in this latest program will be assessed and ranked against the full gold portfolio present at the FBA project. However, it is evident that Plentiful, Lady Herial and Hustler warrant further attention. Plentiful is already the subject of a planned follow-up drill program.

RC drilling is planned to commence in the current quarter to complete an approximate 40m x 40m spaced drill pattern to infill up-dip on the Plentiful structure through to surface across an approximate 160m of currently identified strike extent. If successful and subject to the widths, grade and continuity of gold mineralisation recorded, this drill spacing may be sufficient to estimate an initial Inferred Mineral Resource which in turn would enable first pass economic assessment to be conducted in the form of open pit optimisations.

The Company highlights that all gold prospects being tested and evaluated are 100% owned by Lunnon Metals and are hosted on granted mining tenements with significant access infrastructure in place and a proximal gold plant (Lefroy Plant) within a few kilometres trucking distance to the north, owned and operated by major shareholder Gold Fields Ltd.

GOLD PROSPECTIVITY SIGNFICANTLY ENHANCED WITH NEW RESULTS

The detailed background and information on the gold endowment and opportunity at Lunnon Metals' FBA project was provided in the ASX announcement dated 13 March 2024. **Figure 2** and **Figure 3** demonstrate that whilst there is significant gold anomalism throughout the FBA, the apparent broad coverage of aircore drill holes at surface masks the fact that minimal bedrock drilling and assaying for gold of RC or DD holes has occurred in the past.

This is the result of the FBA project area being considered a nickel belt, despite being surround by multimillion-ounce gold deposits. The opportunity to aggressively pursue the gold opportunities at FBA has been significantly enhanced by these latest results (**Figure 8** towards the end of this report provides a location plan with all current gold prospects labelled).

The Company also highlights that a majority of the currently interpreted structures (blue lines in **Figures 2** and **3** below) are expected to intersect the regionally significant prospective host, the **Lunnon Sediment** (magenta dashed line). A brief description of this further opportunity is provided on **pages 5** and **6** and **Figure 6** later in this report.

² Sum of historical WMC production records to Dec 2001 and sum of Gold Fields Annual Report filings thereafter.

³ See details of the Baker and KNP Mineral Resource on page 14 of this report.

⁴ "Ounces Mined by Mining Area": https://www.goldfields.com/pdf/investors/shareholder-information/transcripts/2014/australia-site-visits/stives-gold-mine.pdf (page 20).



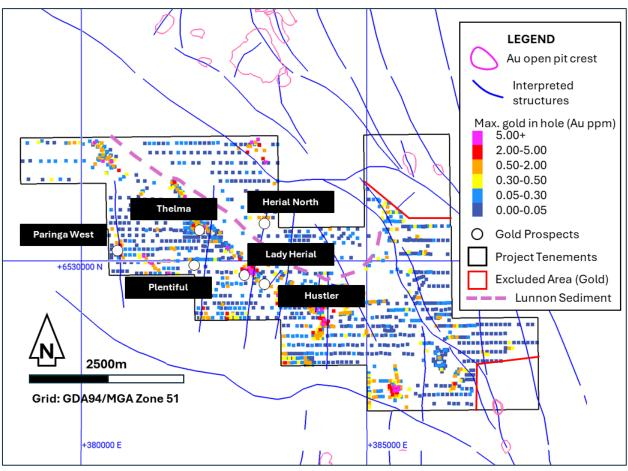


Figure 2: Plan view of the FBA showing max gold in hole for all drilling, including shallow aircore.

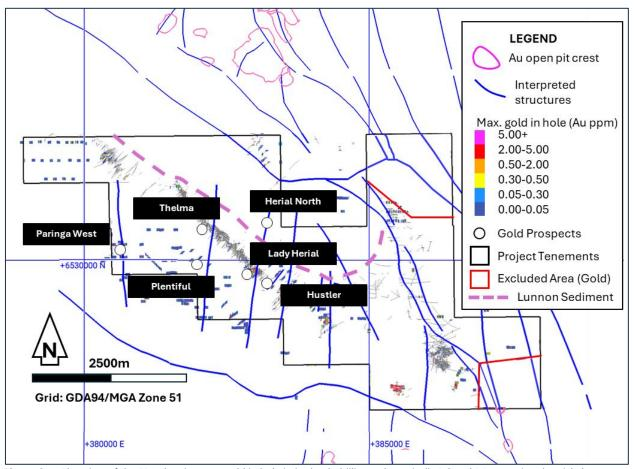


Figure 3: Plan view of the FBA showing max gold in hole in bedrock drilling only, typically RC and DD targeting the nickel mineralised areas.



After just the first initial gold focussed program, significant gold mineralisation has now been intersected by Lunnon Metals as follows:

Lady Herial – The Lady Herial gold prospect is hosted in the Defiance Dolerite, a known favourable host for gold in the immediate vicinity of FBA at the Victory-Defiance gold complex a few kilometres to the north. High-grade quartz veins were mined in the 1920s by prospectors (see **Figure 1**) with gold ore won from these workings treated at either the nearby historical State Battery or the privately owned Ives Reward battery, the ruins of which are both located on what are now Lunnon Metals' leases.

Narrow but very high-grade gold mineralisation intersected in the current drilling is also hosted in quartz veins with low-modest grades also associated with biotite-sericite alteration zones around quartz veinlets, veins and shears in dolerite host rocks across broader intervals (see **Figure 4**).

The new, near surface, high-grade, quartz hosted gold mineralisation in today's reported drilling such as **0.60m @ 10.84g/t Au** and **1.80m @ 19.97g/t Au** confirms historical production grades and limited WMC Resources Ltd (**WMC**) and Gold Fields Ltd prior drilling such as **5.0m @ 46.2g/t Au**, **5.0m @ 11.46g/t Au** and **1.0m @ 20.0g/t Au**.

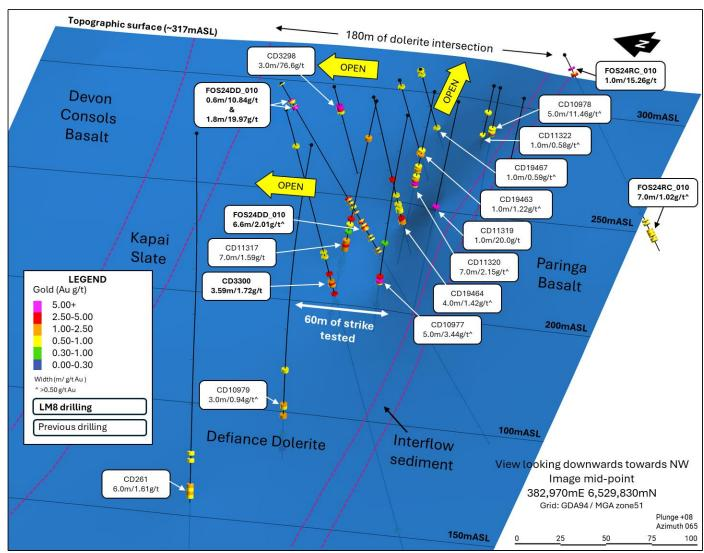


Figure 4: Isometric view (looking down to north-west) at Lady Herial, illustrating results received to date and historical drill holes. The blue wireframe represents the footwall position on the Lady Herial structure, as currently interpreted.

Hustler – originally discovered by the Company in 2021 during nickel DD at the Foster mine, the Hustler structure was identified as being a potential cause for offset of some of the nickel shoots mined towards the end of production in the 1990s.

Today's results of **4.31m @ 8.69g/t Au** including **1.05m @ 33.81g/t Au** and **3.60m @ 5.15g/t Au** including **2.30m @ 7.72g/t Au** complement intersections on Hustlers from 2021/22 which included 7.84m @ 1.5g/t Au and 7.54m @ 0.93g/t Au.



Past DD campaigns by the Company also recorded other gold hits on other structures, including Lady Herial, such as 3.59m @ 1.72 g/t Au, 0.3m @ 19.48 g/t Au (see ASX announcements dated 5 October 2021 and the December 2021 and March 2022 quarterly reports).

Plentiful – successful recent program intersected potentially economic gold mineralisation in four out of five holes over 100m strike length with host rock and alteration analogous with nearby St Ives' gold deposits such as Argo. Results include **6.0m @ 3.02g/t Au**, **2.0m @ 24.49g/t Au** and **3.0m @ 4.78g/t Au** (see ASX announcement dated 13 March 2024).

Lady Herial, Hustler and **Plentiful** will all be evaluated to receive further drilling with the objective being the definition of sufficient near surface gold mineralisation to form the basis of an initial Inferred Resource estimation, subsequently allowing preliminary open pit optimisations to be conducted.

Paringa West - results received to date indicate that the initial interpretation of a north-south trend may in fact comprise multiple mineralised structures and/or shoots that cut across at an oblique angle with a steep westerly dip. Results include 1.0m @ 2.05g/t Au, 1.0m @ 2.94g/t Au and 4.0m @ 2.01g/t Au plus multiple significant other intercepts across 350m of strike length (see ASX announcement dated 13 March 2024).

Annexure 2 details the assays for those drill holes that were pending at the time of the ASX announcement dated 13 March 2024 and includes multiple further significant intercepts ranging between approximately 1.0m to 4.0m in width and broadly 0.5g/t Au to 1.5g/t Au in grade; once more, highlighting the prospectivity of this target area.

At **Herial North** today's results of **2.0m** @ **3.56g/t Au** and **1.0m** @ **2.91g/t Au** are located in the footwall Lunnon Basalt, on the eastern side of the Foster nickel mine indicating the opportunity for continuation of gold anomalism from the south and west of the Foster mine (at Plentiful, Lady Herial and Hustler) to pass through and interact with the regionally significant high-grade host, the Lunnon Sediment (see below).

Thelma – three RC holes at this prospect did not intersect any significant mineralisation suggesting the targeted structure lay further to the west of the area tested (see **Figure 6** below).

LUNNON SEDIMENT – AN EMERGING OPPORTUNITY

The Company highlights the potential for all the identified mineralised structures to interact with the regionally extensive, iron rich **Lunnon Sediment**. This same host rock records extreme high-grade gold mineralisation (see **Figure 5**) at the Beta/Hunt mine⁵, owned and operated under sub-lease by TSX listed Karora Resources (previously RNC Minerals (TSX:RNC) (**Karora**). The Beta/Hunt nickel and gold mine, located less than 15km to the north of the FBA, is in the same stratigraphic position as the Foster nickel mine and was run by WMC as a dual-commodity mine until the larger St Ives Gold operation was sold to Gold Fields Ltd in 2001. Gold Fields sold the nickel rights under a sub-lease arrangement to Reliance Mining in 2003, and over the time the gold rights were also acquired with the sub-lease now held by Karora.

The Company highlights that Lunnon Metals' executive management previously managed the gold exploration at Beta/Hunt when it was owned and operated by WMC and also later when under Gold Fields' ownership. Indeed, the creation of the sub-lease and its divestment to Reliance Mining was managed by the Company's Managing Director when still an executive with Gold Fields.

Thus, a significant host rock at Beta/Hunt, the Lunnon Sediment is also present across the FBA and, just as it is at Beta/Hunt, is typically found 80-120m into the footwall of the main nickel contact. The significance of this is twofold:

- 1. Historical exploration by WMC for nickel typically stopped once the main nickel contact had been tested. That is, few, if any, drill holes tested deep enough to intersect the Lunnon Sediment, especially for gold. In essence, it was not until Karora followed the lower grade gold structures at the Beta/Hunt mine down dip into the Lunnon Sediment that its potential as an excellent host for high-grade and extreme-grade gold mineralisation was discovered. A new "Exploration Search Space" had been revealed.
- 2. At the FBA the Lunnon Sediment again sits in the footwall of the main nickel contact, an area that even though it outcrops, was not tested for gold due to:
 - Foster being a nickel mine, so there was limited to no gold focus, either at surface or underground;

⁵ Imagery sourced from, and reference made to, TSX: RNC announcements dated 9, 16 and 24 September 2018.

⁶ "The Exploration Search Space Concept: Key to a Successful Exploration Strategy" J.M.A.Hronsky Published 2015, Geology, Business



- As above, nickel drilling typically stopped prior to reaching the Lunnon Sediment; and
- There was no precedent that the Lunnon Sediment was a valid host rock for gold.

In summary, the Lunnon Sediment sits along strike from all current high-priority gold prospects reported previously and in today's announcement (see **Figure 6**). As evidenced from publicly reported information by Karora together with the intimate personnel experience of Lunnon Metals' own team, the Company considers that low-modest grade gold bearing structures have the potential to record a significant enhancement in grade when interaction with the iron rich Lunnon Sediment occurs. This opportunity will be factored into both the current surface exploration program for gold but also underground exploration in the future when the Foster nickel mine is re-started.




Figure 5: Imagery and geological cross sections from RNC Minerals (now Karora) announcements relating to the discovery of the so-called "Father's Day Vein" at Beta Hunt nickel/gold mine in September 2018. ⁷

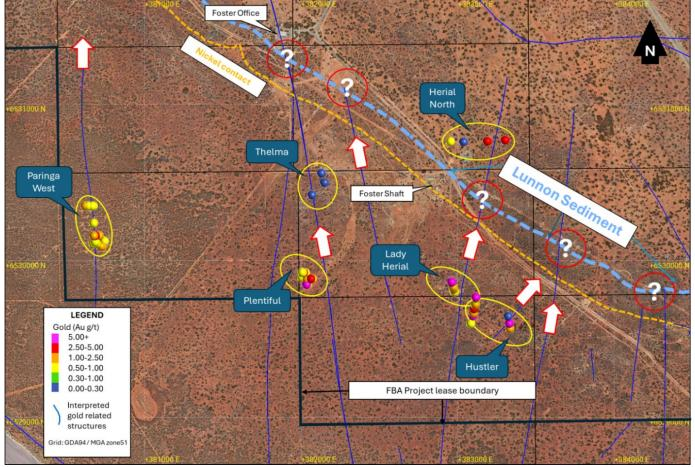


Figure 6: Plan view of western portion of the FBA to west of the Foster nickel mine. Reported gold intercepts shown by prospect highlighting open nature of these newly interpreted structures and potential for their intersection with iron rich Lunnon Sediment (blue dashed line).

⁷ Imagery sourced from, and reference made to, TSX: RNC announcements dated 9, 16 and 24 September 2018.



1920s / 1930s ST IVES – A PROSPECTOR'S PARADISE⁸

In late 1919, prospector Pat Ives discovered gold in the area south of the future Victory mine workings. By 1920, over 200 claims had been pegged and surveyed (see **Figure 7**). The Minister of Mines named the district St Ives. There were two broad groups of claims in the area – the northern block centred on what became the Victory-Defiance Complex and approximately 1.2km to the south, the "Ives Reward" workings, located on what is now part of the Company's FBA project. The then Western Australian Department of Mines 1954 publication "List of Cancelled Gold Mining Leases which have produced gold", recorded that a total of over 50,000 (short) tons of ore were mined yielding some **23,400 oz of gold** i.e. at a grade of over **14.0g/t Au**. Mining eventually ceased in the area for many years until it was resumed by WMC in the early 1980s when St Ives' modern gold mining story began.

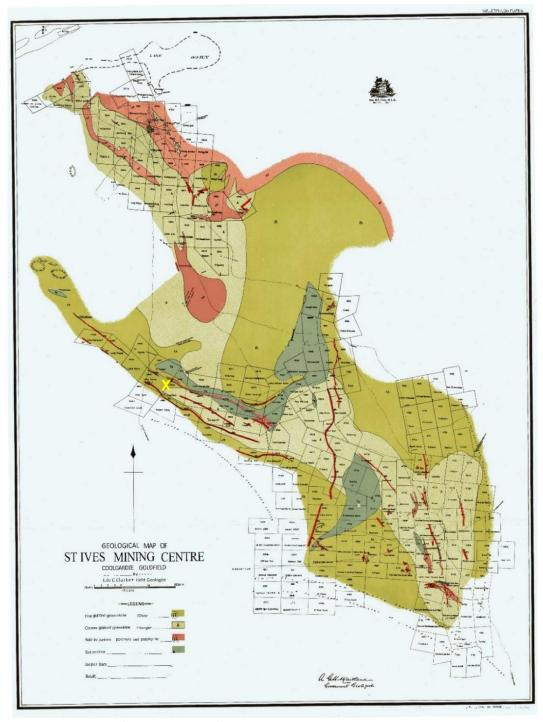


Figure 7: Detailed surface geology map of St Ives mining centre, 1925: by E. de C. Clarke; GSWA Bulletin 90; Plate 3. "X" marks the approximate location of the Lady Herial prospect.

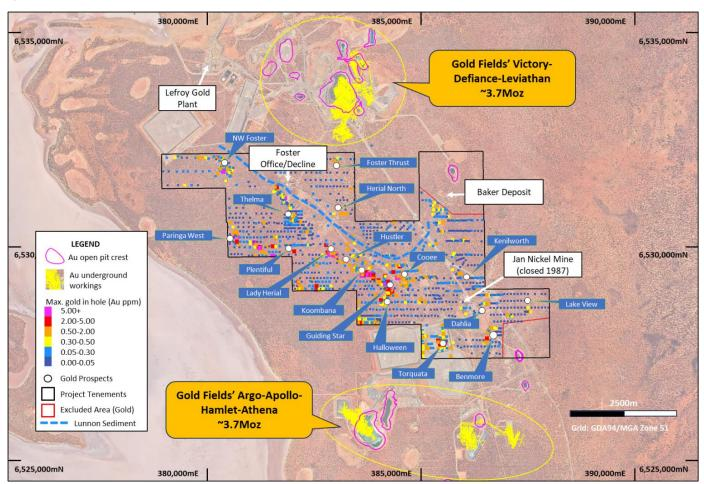
⁸ Elements extracted / adapted from "Gold Fields in the Goldfields, a short history of Gold Fields in Australia" by then Executive Vice President, Australasia, Richard Wesson, 2011



BACKGROUND: ST IVES / KAMBALDA - ONE OF AUSTRALIA'S MOST PROLIFIC GOLD PRODUCTION CENTRE

The Kambalda / St Ives gold camp is one of Australia's most prolific gold production and discovery centres. Gold has been produced in the area since the discovery of the Red Hill gold mine in 1896 (adjacent to the Company's historical Silver Lake nickel mine at Kambalda). The area immediately encompassing and surrounding the FBA produced gold from the 1920s onwards, but this new gold field came to real prominence in the early 1980s when WMC commenced dedicated gold production from the Victory-Defiance Complex and the Hunt nickel mine near Kambalda.

The St Ives Gold Mine was sold by WMC to Gold Fields in December 2001 after 5.6Moz⁹ of gold had been produced. With an expanded exploration budget requisite with being one of the world's top gold companies, Gold Fields has gone on to mine over 9.6Moz⁹ of gold itself and has found what is shaping to be the most significant discovery in the camp's history, the Invincible gold deposit (see Figure 8), suggesting that the biggest deposits are not always found first in the discovery cycle.



Plan view of Foster-Baker project area showing the Company's gold targets (blue callouts), maximum gold in hole anomalism in Figure 8: drilling over an air photo depicting key local infrastructure and past production (see footnote¹⁰)

This release has been approved and authorised for release by the Board.

Edmund Ainscough Managing Director Phone: +61 8 6424 8848

Email: info@lunnonmetals.com.au

⁹ Sum of historical WMC production records to Dec 2001 and sum of Gold Fields Annual Report filings thereafter.

¹⁰ "Ounces Mined by Mining Area": https://www.goldfields.com/pdf/investors/shareholder-information/transcripts/2014/australia-site-visits/stives-gold-mine.pdf (page 20).



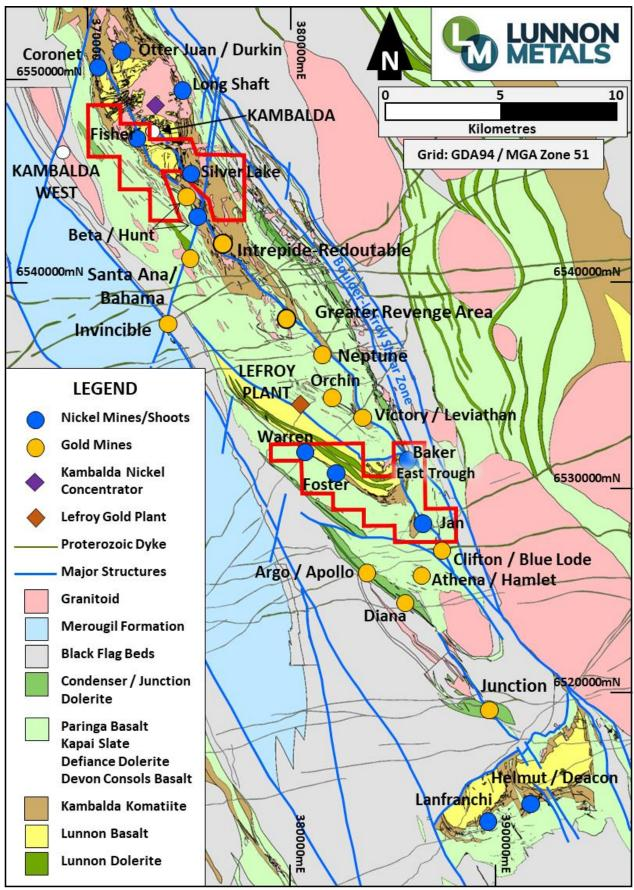


Figure 9: The KNP (red outlines) with Kambalda regional geology and location of key nickel and gold mines/infrastructure.



Annexure 1: Drill Hole Collar Table

Hole ID	Easting	Northing	Elevation (m ASL)	Dip	Azimuth	EOH Drill Depth (m)	Hole Type	Grid	Drilled by
FOS24DD_010	382,960.5	6,529,868.6	317.9	-59.5	162.4	228.0	DD	MGA94_51	Lunnon Metals
FOS24RC_009	383,322.8	6,529,645.0	320.0	-60.8	168.8	60.0	RC	MGA94_51	Lunnon Metals
FOS24RD_009	383,322.8	6,529,645.0	320.0	-60.8	168.8	204.5	DD	MGA94_51	Lunnon Metals
FOS24RC_010	383,117.0	6,529,770.6	319.2	-60.1	181.4	120.0	RC	MGA94_51	Lunnon Metals
FOS24RD_010	383,117.0	6,529,770.6	319.2	-60.1	181.4	399.8	DD	MGA94_51	Lunnon Metals
FOS24RC_011	382,129.7	6,530,559.0	312.1	-61.6	90.0	150.0	RC	MGA94_51	Lunnon Metals
FOS24RC_012	382,149.6	6,530,498.8	312.6	-59.7	93.1	174.0	RC	MGA94_51	Lunnon Metals
FOS24RC_013	382,070.0	6,530,419.6	313.8	-60.5	92.4	174.0	RC	MGA94_51	Lunnon Metals
LBS24RC_009	383,248.1	6,530,760.7	317.2	-60.0	88.5	150.0	RC	MGA94_51	Lunnon Metals
LBS24RC_010	383,137.9	6,530,760.5	315.3	-60.4	91.1	150.0	RC	MGA94_51	Lunnon Metals
LBS24RC_011	383,038.1	6,530,758.6	314.2	-61.3	90.3	150.0	RC	MGA94_51	Lunnon Metals
LBS24RC_012	382,938.8	6,530,761.0	313.8	-61.3	90.4	150.0	RC	MGA94_51	Lunnon Metals
PBS24DD_001	380,605.5	6,530,240.1	307.3	-61.1	90.2	252.5	DD	MGA94_51	Lunnon Metals
PBS24RC_005	381,459.8	6,529,998.4	303.4	-60.5	88.7	150.0	RC	MGA94_51	Lunnon Metals
PBS24RC_008	380,615.7	6,530,161.7	305.4	-61.5	90.5	216.0	RC	MGA94_51	Lunnon Metals
PBS24RC_009	380,626.4	6,530,109.3	304.5	-62.0	103.7	198.0	RC	MGA94_51	Lunnon Metals
PBS24RC_011	380,598.5	6,530,350.5	310.3	-60.6	89.9	168.0	RC	MGA94_51	Lunnon Metals
CD10977	382,915.4	6,529,771.3	312.3	-60.0	46.0	150.0	RC	MGA94_51	Gold Fields
CD10978	383,013.5	6,529,761.1	315.2	-60.0	47.0	100.0	RC	MGA94_51	Gold Fields
CD10979	382,804.3	6,529,777.6	310.3	-60.0	48.0	210.0	RC	MGA94_51	Gold Fields
CD11317	382,941.0	6,529,802.0	315.0	-60.0	45.0	155.0	RC	MGA94_51	Gold Fields
CD11319	382,957.0	6,529,760.0	315.0	-60.0	45.0	150.0	RC	MGA94_51	Gold Fields
CD11320	382,986.0	6,529,788.0	315.0	-60.0	45.0	120.0	RC	MGA94_51	Gold Fields
CD11321	382,984.0	6,529,733.0	315.0	-60.0	45.0	138.0	RC	MGA94_51	Gold Fields
CD11322	383,020.0	6,529,768.0	315.0	-60.0	45.0	45.0	RC	MGA94_51	Gold Fields
CD19463	383,003.0	6,529,817.0	317.4	-60.0	90.0	70.0	RC	MGA94_51	ACH Nickel
CD19464	382,948.0	6,529,807.0	315.9	-60.0	85.0	110.0	RC	MGA94_51	ACH Nickel
CD19467	383,030.0	6,529,817.0	319.7	-60.0	90.0	55.0	RC	MGA94_51	ACH Nickel
CD261	382,817.5	6,529,853.0	310.3	-90.0	0.0	759.8	DD	MGA94_51	WMC
CD3298	382,965.4	6,529,839.0	317.4	-60.0	90.0	60.0	RC	MGA94_51	WMC
CD3300	382,891.1	6,529,833.0	314.1	-59.3	89.7	589.0	DD	MGA94_51	Lunnon Metals*

^{*}early WMC DD hole extended by Lunnon Metals.



Annexure 2: Assay Results

	From	Width				
Hole ID	(drill depth)		Au g/t	Cut-off	Prospect	Drilled By
	(m)	(m)		Au g/t		
CD11317	96.00	7.00	1.59	1.0		
CD11319	72.00	1.00	20.00	1.0		
CD11320	58.00	7.00	2.15	0.5		
including	60.00	2.00	3.67	1.0		
and including	63.00	1.00	5.38	1.0		
CD11321	NSA					
CD11322	34.00	1.00	0.58	0.5		
CD261	194.00	6.00	1.61	1.0		
CD3298	13.00	5.00	46.20	0.5		
including	13.00	3.00	76.60	1.0		Historical
CD10977	111.00	5.00	3.44	0.5		
including	111.00	1.00	4.11	1.0		
and including	114.00	1.00	11.80	1.0	Lady Herial	
CD10978	28.00	5.00	11.46	0.5		
including	31.00	1.00	55.00	1.0		
CD10979	174.00	3.00	0.94	0.5		
including	174.00	1.00	1.64	1.0		
and	181.00	2.00	1.76	1.0		
CD19463	50.00	2.00	0.89	0.5		
including	50.00	1.00	1.22	1.0		
CD19464	83.00	4.00	1.42	0.5		
including	83.00	2.00	2.18	1.0		ACH Nickel Pty Ltd (2016)
and including	86.00	1.00	1.22	1.0		
CD19467	40.00	1.00	0.59	0.5		
CD3300	117.09	3.59	1.72	1.0		Lunnon Metals (2021)
FOS24DD_010	10.00	0.60	10.84	1.0		Edinion Wetais (2021)
and	10.90	1.60	0.96	0.5		
and	14.30	1.80	19.97	1.0		
and	72.10	4.15	1.69	1.0		
and	77.50	1.50	0.79	0.5		
and	81.00	1.00	1.00	1.0		
and	86.20	6.60	2.01	0.5	Lady Herial	Lunnon Metals (2024)
including	86.20	1.80	2.53	1.0		
and including	90.00	2.80	2.70	1.0		
and	96.00	1.00	1.84	1.0		
and	98.00	1.00	0.93	0.5		
and	104.00	3.00	1.32	1.0		
and	139.50	0.50	0.61	0.5		
FOS24RC_009		NSA	1	1		
FOS24RD_009	90.00	4.31	8.69	0.5		
including	90.97	1.03	1.13	1.0	Hustler	
and including	93.26	1.05	33.81	1.0		
and	157.00	1.00	1.65	1.0		



Hole ID	From (drill depth) (m)	Width (m)	Au g/t	Cut-off Au g/t	Prospect	Drilled By
FOS24RC_010	8.00	1.00	15.26	1.0		
and	11.00	2.00	1.90	1.0	Lady Herial	
and	24.00	1.00	0.77	0.5		
and	96.00	1.00	1.57	1.0		
and	101.00	3.00	0.64	0.5		
and	107.00	7.00	1.02	0.5		
including	107.00	3.00	1.34	1.0		
and including	112.00	1.00	1.50	1.0		
FOS24RD_010	158.60	0.80	4.79	1.0	III aila a	
and	213.10	4.80	1.30	0.5	Hustler	
including	213.10	1.20	3.12	1.0		
and including	216.70	1.20	2.04	1.0		
and	248.70	3.60	5.15	0.5		
including	248.70	2.30	7.72	1.0		
and	351.40	1.50	0.78	0.5		Lunnon Metals (2024)
FOS24RC_011		NSA	ı			
FOS24RC_012		NSA	ı		Thelma	
FOS24RC_013		NSA				
LBS24RC_009	109.00	2.00	3.56	1.0		
LBS24RC_010	100.00	1.00	2.91	1.0	Llawial Nawth	
LBS24RC_011		NSA	ı		Herial North	
LBS24RC_012	30.00	1.00	0.51	0.5		
PBS24DD_001	139.80	1.20	0.52	0.5		
and	143.60	0.80	1.32	1.0		
PBS24RC_005		NSA				
PBS24RC_008	95.00	1.00	0.56	0.5		
and	103.00	4.00	1.39	1.0		
and	133.00	1.00	0.56	0.5	Paringa West	
and	205.00	3.00	0.63	0.5		
PBS24RC_009	177.00	2.00	1.44	1.0		
and	190.00	2.00	1.21	0.5		
including	190.00	1.00	1.62	1.0		
PBS24RC_011	45.00	1.00	1.17	1.0		

nsa = no significant assays



COMPETENT PERSON'S STATEMENT & COMPLIANCE

Any information in this announcement that relates to nickel and gold geology, nickel Mineral Resources, Exploration Targets, Exploration Results and the Company's Historical Core Program, which includes the accessing, re-processing, relogging, cutting and assaying of historical WMC Resources Ltd diamond core and the appropriateness of the use of this data and other historical geoscience hard copy data such as cross sections, underground level mapping plans, longitudinal projections and long sections, including commentary relying on personal experience whilst employed at Kambalda by WMC Resources Ltd and Gold Fields Ltd, is based on, and fairly represents, information and supporting documentation prepared by Mr. Aaron Wehrle, who is a Member of the Australasian Institute of Mining and Metallurgy (AusIMM). Mr. Wehrle is a full-time employee of Lunnon Metals Ltd, a shareholder and holder of employee options/performance rights; he has sufficient experience that is relevant to the style of mineralisation and type of deposit under consideration and to the activity that he is undertaking to qualify as Competent Person as defined in the 2012 Edition of the Australasian Code for Reporting of Exploration Results, Mineral Resources and Ore Reserves. Mr. Wehrle is the Company's principal Competent Person and consents to the inclusion in this announcement of the matters based on his information in the form and context in which it appears.

Any information in this announcement that relates to the mining, metallurgical and environmental modifying factors or assumptions as they may apply to the Company's MREs was based on, and fairly represents, information and supporting documentation prepared by Mr. Max Sheppard, Mr. Wehrle and Mr. Edmund Ainscough, who are Competent Persons and Members of the AusIMM and full time employees of Lunnon Metals Ltd. Mr. Wehrle and Mr. Ainscough are shareholders and all three are holders of employee options/performance rights. All three employees have sufficient experience that is relevant to the style of mineralisation, the types of deposit under consideration, the activity that they are undertaking and the relevant factors in the particular location of the prospect area, the historical Foster mine and the KNP generally, to qualify as Competent Persons as defined in the 2012 Edition of the Australasian Code for Reporting of Exploration Results, Mineral Resources and Ore Reserves. Mr. Sheppard, Mr. Wehrle and Mr. Ainscough consent to the inclusion in this announcement of the matters based on their information in the form and context in which it appears.

DISCLAIMER

References in this announcement may have been made to certain previous ASX announcements, which in turn may have included Exploration Results, Exploration Targets, Mineral Resources, Ore Reserves and the results of Pre-Feasibility Studies. For full details, please refer to the said announcement on the said date. The Company is not aware of any new information or data that materially affects this information. Other than as specified in this announcement and mentioned announcements, the Company confirms it is not aware of any new information or data that materially affects the information included in the original market announcement(s), and in the case of estimates of Mineral Resources that all material assumptions and technical parameters underpinning the estimates in the relevant announcement continue to apply and have not materially changed. The Company confirms that the form and context in which the Competent Person's findings are presented have not been materially modified from the original announcement.



MINERAL RESOURCES

The detailed breakdown of the Company's Mineral Resources as updated 15 January 2024, is as follows:

	Cut-off	Ind	icated N	li	ı	nferred N	li	1	otal Ni	
	(Ni %)	Tonnes	%	Ni Tonnes	Tonnes	%	Ni Tonnes	Tonnes	%	Ni Tonnes
FOSTER MINE										
Warren	1.0	345,000	2.6	8,800	100,000	2.4	2,400	445,000	2.5	11,200
Foster Central										
85H	1.0	395,000	3.2	12,800	294,000	1.2	3,600	689,000	2.4	16,400
N75C	1.0	271,000	2.6	6,900	142,000	1.9	2,600	413,000	2.3	9,500
S16C / N14C	1.0	-	-	-	64,000	5.7	3,700	64,000	5.7	3,700
South	1.0	223,000	4.7	10,500	117,000	4.8	5,500	340,000	4.7	16,000
Sub total		1,234,000	3.2	39,000	717,000	2.5	17,800	1,951,000	2.9	56,800
BAKER AREA										
Baker	1.0	638,000	3.8	24,000	291,000	2.3	6,800	929,000	3.3	30,800
East Trough	1.0	-	-	-	108,000	2.7	3,000	108,000	2.7	3,000
Sub total		638,000	3.8	24,000	399,000	2.5	9,800	1,037,000	3.3	33,800
SILVER LAKE										
25H	1.0	336,000	1.6	5,300	488,000	1.7	8,500	824,000	1.7	13,800
Sub total		336,000	1.6	5,300	488,000	1.7	8,500	824,000	1.7	13,800
FISHER										
F Zone	1.0	56,000	2.7	1,500	196,000	1.6	3,200	252,000	1.9	4,700
Sub total		56,000	2.7	1,500	196,000	1.6	3,200	252,000	1.9	4,700
TOTAL		2,264,000	3.1	69,800	1,800,000	2.2	39,300	4,064,000	2.7	109,100

Note: Figures have been rounded and hence may not add up exactly to the given totals. The Mineral Resource is inclusive of any reported Ore Reserves.

ORE RESERVES

The detailed breakdown of the Company's Baker Ore Reserve as at 30 June 2023, is as follows:

Baker	tonnes	Ni %	Cu%	Co%	Pd g/t	Pt g/t	As ppm	Ni metal
Proved	-	-	-	-	-	-	-	-
Probable	612,000	2.86	0.24	0.052	0.49	0.20	110	17,500
Total	612,000	2.86	0.24	0.052	0.49	0.20	110	17,500

Note: All figures have been rounded to reflect appropriate levels of confidence. Apparent differences may occur due to rounding. The Ore Reserve is reported using the December 2022 Mineral Resource. The Ore Reserve is evaluated using a cut-off grade of 1.5% Ni, except for an incremental cut-off grade of 1.0% Ni for low grade development necessary for access to mining zones. The inputs used for the NPV in the Ore Reserve study were a A\$35,294/t nickel price (US\$24,000/t at US\$0.68:A\$1.00) and 8% discount rate.

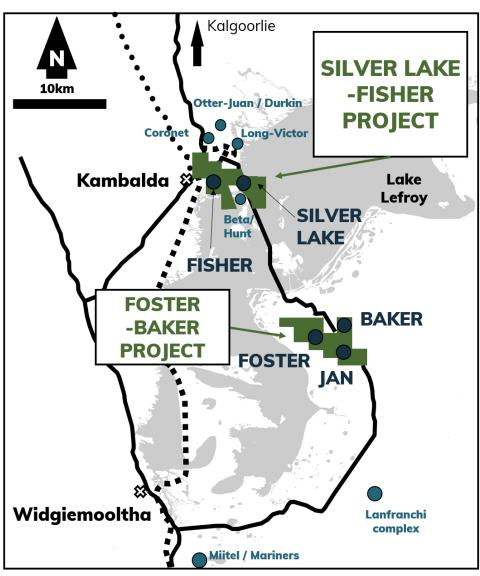


ABOUT THE KAMBALDA NICKEL PROJECT (KNP)

The Kambalda Nickel Project (**KNP**) (shown in **Figure 10**) features approximately 47km² of tenements in the Kambalda Nickel District. KNP is located approximately 570km east of Perth and 50-70km south-southeast of Kalgoorlie, in the Eastern Goldfields of Western Australia. KNP comprises two project areas, Foster and Baker* (19 contiguous mining leases) and Silver Lake and Fisher⁺ (20 contiguous mining leases).

The world-renowned Kambalda Nickel District has produced in excess of 1.6 million tonnes of nickel metal since its discovery in 1966 by WMC Resources Ltd (**WMC**). In addition, over 15Moz of gold in total has been mined, making the Kambalda/St lves district a globally significant gold camp in its own right.

The KNP is assessed via public roads, well-established mine road infrastructure and the main St Ives causeway over Lake Lefroy. The KNP is broadly surrounded by tenements held by St Ives Gold Mining Co. Pty Ltd (**SIGM**), a wholly owned subsidiary of Gold Fields Limited (JSE:GFI) and the Company's major shareholder.



*SIGM retains rights to explore for and mine gold in the "Excluded Areas", as defined in the subsisting agreements between Lunnon Metals and SIGM, and on the remaining area of the tenements, has select rights to gold in limited circumstances.

*The Company has the exclusive rights to nickel on 19 mining leases and related access rights on one additional tenure. Gold Fields retains the rights to the other minerals (except to the extent minerals occur in conjunction with nickel mineralisation or nickel bearing ore but excluding gold).

Figure 10: Regional Location of the Kambalda Nickel Project and other nearby nickel deposits.



JORC TABLE 1: The following tables address historical WMC and Gold Fields exploration activities/methods where relevant, Lunnon Metals' reverse circulation and diamond drilling program as well as covering the Company's Historical Core Program, again where relevant. Today's announcement only relates to diamond drill (**DD**) and reverse circulation (**RC**) drilling by Lunnon Metals for gold.

SECTION 1 SAMPLING TECHNIQUES AND DATA

Criteria	JORC Code explanation	Commentary
Sampling techniques	Nature and quality of sampling (e.g., cut channels, random chips, or specific specialised industry standard measurement tools appropriate to the minerals under investigation, such as down-hole gamma sondes, or handheld XRF instruments, etc.). These examples should not be taken as limiting the broad meaning of sampling. Include reference to measures taken to ensure sample representivity and the appropriate calibration of any measurement tools or systems used. Aspects of the determination of mineralisation that are Material to the Public Report. In cases where 'industry standard' work has been done this would be relatively simple (e.g. 'reverse circulation drilling was used to obtain 1 m samples from which 3 kg was pulverised to produce a 30 g charge for fire assay'). In other cases more explanation may be required, such as where there is coarse gold that has inherent sampling problems. Unusual commodities or mineralisation types (e.g. submarine nodules) may warrant disclosure of detailed information.	 All drilling and sampling are undertaken in an industry standar manner both by Lunnon Metals Ltd (Lunnon Metals or th Company) in 2021, 2022, 2023 and 2024 and historically by bot Gold Fields Ltd (Gold Fields) and WMC Resources Ltd (WMC (collectively Previous Owners). Lunnon Metals' diamond drill (DD) and reverse circulation (RC) hole are completed by Blue Spec Drilling Pty Ltd (Blue Spec) followin protocols and QAQC procedures aligned with industry best practice. Any DD holes on the surface of the salt lake, Lake Lefroy, have bee drilled to date by Ausdrill Pty Ltd (Ausdrill), using a track-mounte lake rig. RC samples are collected directly into calico sample bags on a 1.0n basis from a cone splitter mounted on the drill rig cyclone. 1.0n sample mass typically averages 3.0kg splits. Duplicate samples are also collected directly into calico sample bag from the drill rig cyclone, at a rate of 1 in every 25 samples and mor frequently in the expected mineralised zones. Sub-sampling techniques and sample preparation are described further below in the relevant section. Sample sizes are considered appropriate for the material sampled. The samples are appropriate for use in a resource estimate. DD Lunnon Metals Core samples are collected with a DD rig typically drilling Ht (63.5mm core diameter) and/or NQ2 (51mm core diameter) either from surface or as tails from RC pre-collars. All DD core is stored in industry standard plastic core trays labelle with the drill hole ID and core depth intervals. Sub-sampling techniques and sample preparation are describe further below in the relevant section. Sample sizes are considered appropriate for the material sampled. The samples are considered appropriate for the material sampled. The samples are considered appropriate for the material sampled. The samples are considered appropriate for the material sampled. The samples are con

ASX:LM8 Page | 16

core diameter.

The drill core was typically collected in steel core trays of 1.0m lengths comprising five to seven compartments depending on drill



Criteria	JORC Code explanation	Commentary
Sampling techniques (continued)		 The core trays were labelled with the drill hole number and numbered with the downhole meterage for the start of the first 1 m run and the end of the last 1 m run on the lip of the core tray and typically included core blocks within the core trays demarcating the depth meterage of rod pull breaks. The earlier drilling was collected in wooden, and hybrid wooden/steel core trays and occasionally depths recorded in feet. Handheld XRF Where a handheld XRF tool was used to collect any exploration data reported, it was done so to assess the levels of key elements such as nickel, chromium, copper and zinc. The individual XRF results themselves are not reported and any element ratios are used as a guide only for logging/ sampling and to assist vectoring to potential mineralisation. No XRF results are used in the MRE.
Drilling techniques	Drill type (e.g. core, reverse circulation, open-hole hammer, rotary air blast, auger, Bangka, sonic, etc.) and details (e.g. core diameter, triple or standard tube, depth of diamond tails, face-sampling bit or other type, whether core is oriented and if so, by what method, etc.).	 RC Lunnon Metals RC holes were drilled with a 5 1/2-inch bit and face sampling hammer. Holes are drilled dry with use of booster/auxiliary air when/if ground water is encountered. DD Lunnon Metals Core samples are collected with a DD rig typically drilling HQ (63.5mm core diameter) and/or NQ2 (51mm core diameter) from surface, or as tails from RC pre-collars, or as wedge holes off parent DD holes. To help accurately test the targets, "navi" or motor drilling is sometimes used over short runs to control the direction of the drill hole. In these instances, no drill core or sample is returned from that portion of the drill hole. No navi drilling is undertaken within expected intervals of mineralisation. Wedge holes, where present, utilise the parent hole to a given depth then branch off from the parent hole using either a casing wedge, a Hall-Rowe wedge, or a natural elbow, or navi bend, in the parent hole from where a lip can be cut with the diamond drill bit and the wedge hole drilled straight off the parent. The DD core is orientated during the drilling process by the drill cortractor, using a down hole Reflex ACTIIITM Rapid Descent Digital Core Orientation Tool, and then reconstructed over zones of interest by Lunnon Metals field staff for structural and geotechnical logging. Historical Drilling Historical Drilling Historical WMC DD was used extensively in the operating environment. Drilling included both up hole and downhole, retrieving typically BQ diameter drill core and to a lesser extent AQ diameter drill core. Although no documentation is available to describe the drilling techniques used by Previous Owners at the time it is understood that the various drilling types used conventional drilling methods consistent with industry standards of the time. None of the historical WMC diamond drill core was oriented.



Criteria	JORC Code explanation	Commentary
Drill sample recovery	Method of recording and assessing core and chip sample recoveries and results assessed. Measures taken to maximise sample recovery and ensure representative nature of the samples. Whether a relationship exists between sample recovery and grade and whether sample bias may have occurred due to preferential loss/gain of fine/coarse material.	 Every RC sample is assessed and recorded for recovery and moisture by Lunnon Metals field staff in real time during the drilling process. Samples are monitored for possible contamination during the drilling process by Lunnon Metals geologists. DD core recovery is measured for each drilling run by the driller and then checked by the Lunnon Metals geological team during the mark up and logging process. No sample bias is observed. There is no relationship between recovery and nickel grade nor bias related to fine or coarse sample material. There are no available records for sample recovery for AC, DD or RC drilling completed by Previous Owners; however, re-logging exercises completed by Lunnon Metals of surface and underground DD holes from across the KNP between 2017 and present found that on average drill recovery was good and acceptable by industry standards.
Logging	Whether core and chip samples have been geologically and geotechnically logged to a level of detail to support appropriate Mineral Resource estimation, mining studies and metallurgical studies. Whether logging is qualitative or quantitative in nature. Core (or costean, channel, etc.) photography. The total length and percentage of the relevant intersections logged.	 For both Lunnon Metals RC and DD Geology logging is undertaken for the entire hole recording lithology, oxidation state, mineralisation, alteration, structural fabrics, and veining. DD orientated structural logging, core recovery, and Rock Quality Designation (RQDs) are all recorded from drill core over intervals of interest and relevance. Detailed geotechnical logging and rock property test work is completed over intervals of relevance by independent MineGeoTech Pty Ltd (MGT) contractor geotechnical engineers. Geological logging (and where required, geotechnical logging) is completed in sufficient detail to support future Mineral Resource estimation, mining and metallurgical studies. Metallurgical test work in the broader project area is ongoing in addition to the geological logging and element assaying detailed below. General logging data captured are qualitative (descriptions of the various geological features and units) and quantitative (numbers representing structural attitudes, and vein and sulphide percentages, magnetic susceptibility and conductivity). DD core is photographed in both dry and wet form. RC chip trays are photographed in both dry and wet form.
		 Historical data There is no available documentation describing the logging procedures employed by Previous Owners' geologists in the KNP area. However, the WMC historical graphical hardcopy logs and other geoscientific records available for the project are of high quality and contain significant detail with logging intervals down to as narrow as 0.01 m. The geological logs document lithology, textures, structures, alteration, and mineralisation observed in drill core captured both graphically and in a five-character logging code (Lunnon Metals notes that a previous logging legend employed at WMC's Kambalda nickel operations utilised a 3-letter code which is often represented on hard copy plans and cross sections of an older vintage and which was converted by WMC to the latter 5-character code at some later time). Stratigraphy is also captured in a three-character logging code. Sample intervals are recorded on the graphical log. These logging legends are well documented in lieu of a recorded procedure and are utilised by Lunnon Metals in current logging practices. In regard geotechnical logging or procedures, there is no record of





Criteria	JORC Code explanation	Commentary
Criteria Sub-sampling techniques and sample preparation (continued)	JORC Code explanation	 is vacuum sealed and stored refrigerated. No core is retained in its original core tray. Holes are marked-up and sampled for assaying over mineralised and surrounding intervals at a typical minimum sample interval of 0.3m to ensure adequate sample weight and a typical maximum sample interval of 1.0m, constrained by geological boundaries. Specific Gravity – density measurements are taken for each mineralised DD sample for the Lunnon Metals drill holes. Sample weights vary depending on core diameter, sample length and density of the rock. Industry prepared certified reference material (CRM), or standard samples, of various grades appropriate to the mineralisation expected are inserted into the sample batches, approximately every 50 samples and more frequently in the identified mineralised zones. Lunnon Metals prepared blank samples are inserted, approximately every 50 samples and more frequently in the identified mineralised zones. Blank samples are prepared from barren non-ultramafic RC chips as verified by laboratory analysis or barren non-ultramafic Proterozoic Dyke DD core acquired locally and verified by geological logging. Field duplicate samples are collected at a rate of 1 in 25 samples, and more frequently in the identified mineralised zones, by cutting the core into quarters and submitting both quarters to the laboratory for analysis as two separate samples. In the case of the metallurgical holes no field duplicates are collected to preserve a consistent amount of core for metallurgical testwork. After receipt of the DD core samples by the independent laboratory the samples are dried, crushed to ~2mm, and pulverised with >85% pulverised to 75micron or better. For sample weights >3kg the sample is dried, crushed to ~2mm, split, and pulverised up to 3kg. Sample sizes are considered appropriate for the style of mineralisation (potentially nickeliferous massive, matrix and disseminated sulphides, hosted in komatiite an
		Pulverised samples are then transported to Intertek Genalysis in Perth for analysis.
		 All historical core that was relevant to the mineralisation drilled and sampled by WMC as sighted by Lunnon Metals was sawn with half or quarter core sampling practices. It is assumed that all samples otherwise contributing to any estimation of nickel mineralisation by Lunnon Metals were processed with this standard methodology. In regard historical core if used in a future MRE, subsampling techniques for WMC drilled NQ and BQ and occasionally AQ size drill holes typically involved half and quarter sawn drill core with the quarter core dispatched for assaying in the case of NQ and BQ, and half core in the case of AQ. Portions of drill core distal to the main high-grade mineralisation were sometimes 'chip sampled' by WMC. Lunnon Metals has chosen
		 not to utilise such samples in any estimation of grade or mineralisation. WMC typically sampled in interval lengths relevant to the underlying lithology and mineralisation such that sample interval lengths may vary from between minima of 0.05m and maxima up to 2.00m approximately within any mineralised zone. Intervals of no mineralisation or interest were not sampled. Review of historical drill core by Lunnon Metals indicated that there were no areas of interest relevant to mineralisation that were not



Criteria	JORC Code explanation	Commentary
Sub-sampling techniques and sample preparation (continued)		half or quarter core sawn and sampled by WMC and that the sample sizes were appropriate for the type, style and thickness of mineralisation being tested with sample breaks corresponding to lithological or mineralisation breaks being the norm. Although faded through time, sample depth intervals are evident as marked on the remaining half core as observed by Lunnon Metals and these correlate to sample interval depths in the original paper graphical drill logs and the database. • While the Previous Owners' procedures for logging, sampling, assaying and QAQC of drillhole programs was not available at the time of this announcement it is interpreted that it was of high quality and in line with industry standards at that time. • It is the opinion of the relevant Competent Person that the sample preparation, security, and analytical procedures pertaining to the above-mentioned historical drilling by Previous Owners were adequate and fit for purpose based on: - Both WMC and Gold Fields' reputation in geoscience, in WMC's case stemming from their discovery of nickel sulphides in Kambalda in the late 1960s; - identification of procedures entitled "WMC QAQC Practices for Sampling and Analysis, Version 2 – adapted for St Ives Gold" dated February 2001 and which includes practices for nickel; and - the first-hand knowledge and experience of the Competent Person of this announcement whilst working for WMC and Gold Fields at Kambalda between 1996 and 2006.
Quality of assay data and laboratory tests	The nature, quality and appropriateness of the assaying and laboratory procedures used and whether the technique is considered partial or total. For geophysical tools, spectrometers, handheld XRF instruments, etc., the parameters used in determining the analysis including instrument make and model, reading times, calibrations factors applied and their derivation, etc. Nature of quality control procedures adopted (e.g. standards, blanks, duplicates, external laboratory checks) and whether acceptable levels of accuracy (i.e. lack of bias) and precision have been established.	 For both Lunnon Metals RC and DD Samples are submitted to Intertek Genalysis in Kalgoorlie for sample preparation i.e. drying, crushing where necessary, and pulverising. Pulverised samples are then transported to Intertek Genalysis in Perth for analysis. Samples are analysed for a multi-element suite (typically 33 or 48 elements) including, as a minimum, Ni, Cu, Co, Cr, As, Fe, Mg, Pb, S, Ti, Zn. Analytical techniques used a four-acid digest (with ICP-OES or ICP-MS finish) of hydrofluoric, nitric, perchloric and hydrochloric acids, suitable for near total dissolution of almost all mineral species including silica-based samples. Within nickel mineralised zones, the platinum group elements (Pd, Pt, Au) are also analysed using a 50g charge lead collection fire assay method with ICP-MS finish. For the purpose of gold exploration, all samples are submitted for 50g charge lead collection fire assay while samples specifically located in weathered regolith and mineralised zones are submitted for the same multi-element suite as above for the purpose of assessing potential gold path finder elements. These techniques are considered quantitative in nature. As discussed previously, CRM standard, and blank samples are inserted by Lunnon Metals into sample batches, and the laboratory also carries out internal standards in individual batches. The resultant Lunnon Metals and laboratory QAQC data is reviewed upon receipt to determine that the accuracy and precision of the data has been identified as acceptable prior to being cleared for upload to the database. Historical data There is no data available at the time of this announcement pertaining to the assaying and laboratory procedures nor the historical field or laboratory quality assurance and quality control (QAQC), if any, undertaken by Previous Owners' drilling programs in the KNP area; however, it is expected that industry standards as a



Criteria	JORC Code explanation	Commentary
Quality of assay data and laboratory tests (continued)		minimum were likely to have been adopted in the KNP area and the analytical laboratory.
Verification of sampling and assaying	The verification of significant intersections by either independent or alternative company personnel. The use of twinned holes. Documentation of primary data, data entry procedures, data verification, data storage (physical and electronic) protocols. Discuss any adjustment to assay data.	 Numerous DD twin holes of original RC holes, and DD wedge twin holes from original DD parent holes now completed at KNP demonstrate acceptable correlation and verification of the associated significant intersections reported. The distance between the original and twin holes typically ranges between 0.5m and 5.0m. Prior to drilling, all planned collar data is captured in a digital drillhole collar register stored on a secure site-based server which is backed up to Perth based server continuously. The collar register is updated as drilling progresses and is completed. Logging and sample intervals are captured in digital QAQC'd spreadsheets via "tough" books (rugged tablet, field-based laptops). After internal sign-off, these digital sampling and logging registers are saved by geologists in the designated folder on the server. After further data validation by the database administrator, the items in the upload folder are uploaded to a secure digital database on a separate sequel sever. Since September 2023 the data collected on the 'tough' books synchronises directly to the Geobank (Micromine) database stored on a separate secure sequel server. A set of buffer tables store the data before the database administrator does a second validation of the data (driven by in-built validation rules in the database) before loading to the production data tables. Assays from the laboratory are sent directly to the database administrator via a dedicated Lunnon Metals assays email address where they are all checked and verified by the Lunnon Metals database administrator before accepting the batches into the database. No adjustments are made to the original assay data. Historical data Diamond core data – across the KNP, Lunnon Metals has undertaken exhaustive assessment of historical WMC underground and surface diamond drill core to inspect and visually validate significant drill assays and intercepts, and re-sample and re-assay to validate historica



Criteria	JORC Code explanation	Commentary
Location of data points	JORC Code explanation Accuracy and quality of surveys used to locate drillholes (collar and down-hole surveys), trenches, mine workings and other locations used in Mineral Resource estimation. Specification of the grid system used. Quality and adequacy of topographic control.	 For both Lunnon Metals RC and DD RC and DD hole collar locations are located initially by handheld GPS to an accuracy of +/- 3m. Subsequently, drill hole collar locations are then picked up by a licensed surveyor using DGPS methods following the completion of the drilling. All drill holes are typically surveyed downhole at 5m intervals using the REFLEX gyro Sprint-IQ (north seeking gyro) system for both azimuth and dip measurements. Some of the more recent drillholes are being downhole surveyed with the new REFLEX gyro OMNIx42, which is stated to have an even greater accuracy than the Sprint-IQ. Downhole surveys are uploaded by Blue Spec and Ausdrill to the IMDEXHUB-IQ, a cloud-based data management program where surveys are validated and approved by trained Lunnon Metals staff. Surveys can now be validated live and in 3D with the introduction of Seequent Central to the process, a cloud-based management system with direct integration between IMDEX and Leapfrog Geo (3D geology modelling software). Approved exports are then downloaded to the server and after additional QAQC checks and sign off the survey data is uploaded to the Geobank database. The input file is the same file directly downloaded from IMDEX hub, so data entry errors are eliminated. The grid projection is GDA94/ MGA Zone 51. Diagrams and location data tables have been provided in the previous reporting of exploration results where relevant. Historical methods of drill collar survey pick-up are not known however Previous Owners did employ surface surveyors dedicated to the collection of exploration collar data. The easting, northing and elevation values were originally recorded in local KNO ('Kambalda Nickel Operations') grid and later converted to the currently used GDA94/MGA Zone 51 grid. Both the original KNO grid coordinates and the converted coordinates are recorded in the database. A representative number of historical drill collars were located in the
		 Historical hardcopy downhole survey data is generally available for the majority of surface drillholes and the records show that single shot magnetic instruments were used. A representative number of these hardcopy downhole survey records have been cross checked against the digital records in the database. Downhole surveys of select historical surface DD have been conducted using modern gyro systems as described above and no significant errors or inconsistencies were deemed present. Lunnon Metals has corrected where necessary incorrect data in the database where down hole measurements from the hardcopy data were incorrectly processed. No other significant errors or inconsistencies were deemed present or capable of being detrimental to any interpretation of gold or nickel mineralisation, including any MRE work.
Data spacing and distribution	Data spacing for reporting of Exploration Results. Whether the data spacing and distribution is sufficient to establish the degree of geological and grade continuity appropriate for the Mineral Resource and Ore	 For both Lunnon Metals RC and DD The RC and DD programmes at KNP comprise drillhole spacings that are dependent on the target style, orientation and depth. Drillholes are not necessarily drilled to set patterns or spacing at the exploration stage of the programme. Previous drill spacing varies greatly, again subject to the target style



Criteria	JORC Code explanation	Commentary
Data spacing and distribution (continued)	Reserve estimation procedure(s) and classifications applied Whether sample compositing has been applied.	dimensions, orientation and depth and inherent geological variability and complexity. • All holes have been geologically logged and provide a strong basis for geological control and continuity of mineralisation. • No sample compositing has been applied except at the reporting stage of drill intercepts within a single hole. WMC Historical data
		 The typical spacing for the early WMC DD surface drill traverses varies but is typically approximately 200m to 400m apart with drillhole spacing along the traverses at 100m to 50m. In areas of shallower RC drilling this drill spacing is sometimes improved to 100m by 50m or even 50m by 50m. The drill spacing for areas the subject of underground DD holes was variable but was on average spaced at approximately 20m along the strike of a mineralised zone with fans or rings of DD holes that deliver pierce points in the dip orientation at variable spacing, but typically 10m to 20m apart. The drill spacing for the gold prospects reported, with both Lunnon Metals surface DD and RC and Previous Owners surface DD, RC and AC, is variable but ranges from typically 20m to 50m hole spacing depending on the maturity or state of advancement of the prospect by those Previewos Owners.
Orientation of data in relation to geological structure	Whether the orientation of sampling achieves unbiased sampling of possible structures and the extent to which this is known, considering the deposit type. If the relationship between the drilling orientation and the orientation of key mineralised structures is considered to have introduced a sampling bias, this should be assessed and reported if material.	 The preferred orientation of drilling at KNP is designed to intercept the target approximately perpendicular to the strike and dip of the mineralisation where/if known. Subsequent sampling is therefore considered representative of the mineralised zones if/when intersected. In the broader project area, the majority of historical drill holes were collared vertically and lifted/drifted in towards close to perpendicular to the mineralisation with depth as the nickel contact was approached. The chance of bias introduced by sample orientation relative to structures, mineralised zones or shears at a low angle to the drillhole is possible, however quantified orientation of the intercepted interval allows this possible bias to be assessed. Where drilling intercepts the interpreted mineralisation as planned, bias is considered non-existent to minimal. Lunnon Metals does not consider that any bias was introduced by the orientation of sampling resulting from either drilling technique. Where drilling intercepts the interpreted mineralisation as planned, bias is considered non-existent to minimal.
Sample security	The measures taken to ensure sample security.	 Lunnon Metals RC The calico sample bags are collected by Lunnon Metals personnel stationed at the drill rig typically at the end of each day. The calico samples are collected sequentially in groups of five and placed into polyweave bags which are labelled and secured with cable ties. The polyweave bags are in turn placed in bulka bags which are secured on wooden pallets and transported directly via road freight to the laboratory with a corresponding submission form and consignment note. The laboratory checks the samples received against the submission form and notifies the Company of any inconsistencies. Once the laboratory has completed the assaying, the pulp packets, pulp residues and coarse rejects are held in the Laboratory's secure warehouse until collected by the Company or approves them to be discarded. Lunnon Metals DD After the drill core is cut and returned to its original position in the



Criteria	JORC Code explanation	Commentary
Sample security (continued)		 core tray, Lunnon Metals' geologists mark up the drill core for sampling and records the sample intervals against unique sample numbers in a digital sample register. A Lunnon Metals core farm technician then collects the cut core samples into calico bags guided by the sample register and sampling information contained therein. The calico samples are collected sequentially in groups of five and placed into polyweave bags which are labelled and secured with cable ties. The polyweave bags are in turn placed in bulka bags which are secured on wooden pallets and transported directly via road freight to the laboratory with a corresponding submission form and consignment note. The laboratory checks the samples received against the submission form and notifies Lunnon Metals of any inconsistencies. Once the laboratory has completed the assaying, the pulp packets, pulp residues and coarse rejects are held in the laboratory's secure warehouse until collected by Lunnon Metals or approval is provided for them to be discarded.
		Historical data
		There is no documentation which describes the historical sample handling and submission protocols during Previous Owners' drilling programmes; however, it is assumed that due care was taken with security of samples during field collection, transport and laboratory analysis. The historical drill core remaining after sampling was stored and catalogued at the KNO core farm (now Gold Fields, SIGM core farm) and it remains at this location to the present day.
Audits or reviews	The results of any audits or reviews of sampling techniques	No external audits or reviews have been undertaken at this stage of the program.
	and data.	Historical data
		 Cube Consulting Pty Ltd (Cube) are independent of Lunnon Metals and have been previously retained by Lunnon Metals to complete the grade estimation for nickel mineralisation models and MRE exercises but also to review and comment on the protocols developed by Lunnon Metals to deal with, and thereafter utilise, the historical WMC Resources' data, in particular the re-sampling and QAQC exercise completed by Lunnon Metals such that the data is capable of being used in accordance with current ASX Listing Rules where applicable and JORC 2012 guidelines and standards for the generation and reporting of MREs. Cube has documented no fatal flaws in the work completed by Lunnon Metals in this regard.



SECTION 2 REPORTING OF EXPLORATION RESULTS

Criteria	JORC Code explanation	Commentary
Mineral tenement and land tenure status	Type, reference name/number, location and ownership including agreements or material issues with third parties such as joint ventures, partnerships, overriding royalties, native title interests, historical sites, wilderness or national park and environmental settings. The security of the tenure held at the time of reporting along with any known impediments to obtaining a licence to operate in the area.	 The property is located on granted Mining Leases. Although all the tenements wholly or partially overlap with areas the subject of determined native title rights and interests, the Company notes that the original grant of the right to mine pre-dates 23 December 1996 and as such section 26D of the Native Title Act will be applied to exempt any future renewals or term extensions from the right to negotiate in Subdivision P of the Act. The complete area of contiguous tenements on which the Silver Lake-Fisher project and rights is located is, together with the wholly owned Foster-Baker project area on the south side of Lake Lefroy, collectively referred to as the Kambalda Nickel Project ("KNP") area. Gold Fields Ltd's wholly owned subsidiary, SIGM, remains the registered holder and the beneficial owner of the Silver Lake-Fisher area. Lunnon Metals holds: 100% of the rights and title to the Foster-Baker (FBA) area of KNP, its assets and leases, subject to certain select reservations and excluded rights retained by SIGM, principally relating to the right to gold in defined areas and the rights to process any future gold ore mined at their nearby Lefroy Gold Plant; The FBA project area of KNP comprises 19 tenements, each approximately 1,500 m by 800 m in area, and three tenements on which infrastructure may be placed in the future. The FBA project hosts the Foster, Warren and Baker MRE components and the Jan project and historical mine. The tenement numbers are as follows: M15/1546; M15/1571; M15/1572; M15/1559; M15/1559; M15/1575; M15/1576; M15/1577; M15/1577; M15/1590; M15/1590; M15/1592; and additional infrastructure tenements, M15/1668; M15/1669; M15/1609; M15/1670, and 100% of the mineral rights to nickel and associated metals in the Silver Lake-Fisher (SLF) project area of KNP, subject to the rights retained by SIGM as tenement holder and as detailed in the Mineral Rights Agreement (MRA). The tenement numbers are as follows (note select tene
Exploration done by other parties	Acknowledgment and appraisal of exploration by other parties.	• In relation to nickel mineralisation, WMC, now BHP Nickel West Pty Ltd and a wholly owned subsidiary of BHP Group Ltd, conducted all relevant exploration, resource estimation, development and mining of the mineralisation at Foster and Jan mines from establishment of the mineral licences through to sale of the properties to SIGM in December 2001.



Criteria	JORC Code explanation	Commentary
Exploration done by other parties (continued)		 Approximately over 550,000m of DD was undertaken on the properties the subject of the FBA and SLF area by WMC prior to 2001. SIGM has conducted later gold exploration activities on the KNP area since 2001, however until nickel focused work recommenced under Lunnon Metals management, no meaningful nickel exploration has been conducted since the time of WMC ownership and only one nickel focussed surface diamond core hole (with two wedge holes), was completed in total since WMC ownership and prior to Lunnon Metals' IPO. On the KNP, past total production from underground mining in contained nickel metal terms by WMC was: Foster 61,129 nickel tonnes; Jan 30,270 nickel tonnes; Fisher 38,070 nickel tonnes; Silver Lake 123,318 nickel tonnes. On the KNP, past total gold production from mining in contained ounces was: Up to 1954, various privately held gold leases 23.4koz West Idough pit (SIGM) – 24koz
Geology	Deposit type, geological setting and style of mineralisation.	 Blue Lode (WMC) – 17.6koz The KNP area is host to both typical 'Kambalda' style, komatiitic hosted, nickel sulphide deposits and Archaean greenstone gold deposits such as routinely discovered and mined in Kambalda/Silves district. The project area is host to nickel mineralisation and elements associated with this nickel mineralisation, such as Cu, Co, Pd and Pt and also gold mineralisation as evidenced by the past mining activities noted above.
Drillhole Information	A summary of all information material to the understanding of the exploration results including a tabulation of the following information for all Material drillholes: • easting and northing of the drillhole collar • elevation or RL (elevation above sea level in metres) of the drillhole collar • dip and azimuth of the hole • down hole length and interception depth hole length.	
Data aggregation methods	In reporting Exploration Results, weighting averaging techniques, maximum and/or minimum grade truncations (e.g. cutting of high grades) and cut-off grades are usually Material and should be stated.	-



Criteria	JORC Code explanation	Commentary
Data aggregation methods (continued)		 additional details tables provided. Composite grades may be calculated typically to a 0.5g/t Au cutoff with intervals greater than 1.0g/t reported as "including" in any zones of broader lower grade mineralisation. Other composite grades may be reported above differing cutoffs however in such cases the cut off will be specifically stated. Reported intervals may contain minor internal waste (samples with values below stated cut-off grade) however the resultant composite must be greater than either the 0.5g/t Au or 1.0g/t Au as relevant (or the alternatively stated cut-off grade). No top-cuts have been applied to reporting of drill assay results and no metal equivalent values have been reported. Historical drilling in the project area was typically only assayed for Ni and less frequently for Cu, Zn and Co. Where present, historical SIGM drilling in the project area was typically only assayed for Au.
Relationship between mineralisation widths and intercept lengths	If the geometry of the mineralisation with respect to the drillhole angle is known, its nature should be reported. If it is not known and only the down hole lengths are reported, there should be a clear statement to this effect (e.g. 'down hole length, true width not known').	 In regard to nickel exploration, the general strike and dip of the Lunnon Basalt footwall contact and by extension any hanging wall related nickel mineralised surfaces, if present, are considered to be well defined by past drilling which generally allows for true width calculations to be made regardless of the density or angle of drilling. For nickel exploration in the broader project area, if possible due to the shallow depth, drillhole design has generally allowed drilling.
Diagrams	Appropriate maps and sections (with scales) and tabulations of intercepts should be included for any significant discovery being reported. These should include, but not be limited to a plan view of drillhole collar locations and appropriate sectional views.	
Balanced reporting	Where comprehensive reporting of all Exploration Results is not practicable, representative reporting of both low and high grades and/or widths should be practiced to avoid misleading reporting of Exploration Results.	current drilling completed by Lunnon Metals have beer previously lodged on the ASX platform and all results of the drilling have also been previously reported.
Other substantive exploration data	Other exploration data, if meaningful and material, should be reported including (but not limited to): geological observations; geophysical survey results; geochemical survey results; bulk samples — size and method of treatment; metallurgical test results; bulk density, groundwater, geotechnical and rock characteristics; potential deleterious or contaminating substances.	for nickel, but also gold to a lesser degree. • Datasets pertinent to the KNP that represent other meaningfu and material information include: • Geophysics - multiple ground and aerial based surveys or magnetic, gravity, Sub Audio Magnetics, electro magnetics and down hole transient electromagnetic surveys. • Geochemistry - nickel and gold soil geochemistry datasets across the KNP and rock chip sampling in areas of outcrop.



Criteria	JORC Code explanation	Commentary
Other		metal delivered to the Kambalda Concentrator is also available
substantive		in aggregated format.
exploration data		Nickel metallurgical test work on drill core from the KNP is
(continued)		carried out by external consultants, currently Independent
		Metallurgical Operations Pty Ltd using methodologies consistent
		with the type of mineralisation encountered and the likely future
		processing route.
		The Company has developed a nickel testwork program that best
		approximates the treatment conditions at the Kambalda
		Concentrator.
		Gold metallurgical test work will be conducted as soon as
		potential economic mineralisaton is identified, either in summary
		format on RC samples where available or on diamond core, if
		sufficient sample is available after assaying.
		Geotechnical test work on drill core is carried out by independent
		consultants MGT involving on-site geotechnical logging of the
		DD core and off-site rock property testing of selected DD core
		samples.
		Downhole Transient Electro-magnetic (DHTEM) surveys, when
		conducted, use the DigiAtlantis system and DRTX transmitter.
		The readings are typically recorded at 2.5m to 10m intervals. The
		survey used loops ranging from 300m x 200m to 690m x 290m
		, , , , , , , , , , , , , , , , , , , ,
		in orientations designed relative to the target and stratigraphic
		setting.
		• If required, the Company generally retains ABIM Solutions Pty
		Ltd (ABIMS) to use the latest generation QL40 OBI Optical
		Televiewer (OTV) and a customized logging vehicle, to conduct
		OTV wireline surveys in the project area in select holes.
		• The OTV survey generates an oriented 360-degree image of the
		borehole wall by way of a CCD camera recording the image
		reflected from a prism. The OTV wireline surveys in RC holes, if
		applicable, are particularly useful in defining geological and
		structural orientation data, data that is otherwise unobtainable
		from RC drill chips.
		Where completed, these OTV surveys identified the downhole
		extents of the sulphide mineralisation, the down hole depths of
		other key contacts, and enabled the visual reconciliation of the
		1m Ni assay results received with the apparent styles of nickel
		sulphide mineralisation imaged downhole, and provided the
		orientation of important shear structures within the selected RC
		holes.
		If required, ABIMS are also used to collected down-hole imaging
		data using the latest generation ABI40 Acoustic Televiewer (ATV)
		and a customised logging vehicle. The ATV wireline survey in DD
		holes provides down-hole geological definition, geotechnical
		rock mass characterisation, determination of fracture frequency
		and orientation, and primary stress orientation. The ABI40 ATV
		generates an image of the drillhole wall by transmitting
		ultrasound pulses from a rotating sensor and recording the
		amplitude and travel time of the signals reflected from the
		drillhole wall. Data is transferred back to the surface via a wireline
		in real time. Such data collected is used by the Company's
		geologists in support of deposit geological and structural
		modelling and by geotechnical consultants for geotechnical
		assessment purposes.
		• If required, Southern Geoscience Consultants Pty Ltd (SGC)
		provide an ultrasonic velocity meter for the collection of velocity
		data measurements on DD. Data from this coupled with density
		measurements will provide acoustic impedance information,



Criteria	JORC Code explanation	Commentary
Other substantive exploration data (continued)		enabling the reflectivity in the seismic section to be tied to the geology in the borehole.
Further work	The nature and scale of planned further work (e.g. tests for lateral extensions or depth extensions or large-scale step-out drilling).	 Since the Company's IPO, over 85,000m of either diamond or RC drilling has now been completed at FBA and SLF. Over 20,000m of historical core has also been reprocessed in the Company's Historical Core Program (HCP). All Company work programs are continuously assessed against, and in comparison to, ongoing high priority programmes elsewhere at the KNP. Where activity or drilling relates to early-stage exploration, it is an iterative process with assay, geological, geochemical, geophysical and litho-structural observations and results all contributing to a continuous assessment of the merits of any particular target, and how, or whether, to continue to pursue further data and further definition, potentially by continuing to drill. Where drilling relates to an MRE, subject to further drilling results and success, the outcome of future metallurgical and geotechnical assessment, that MRE may be upgraded, in whole or in part. Thereafter, subject to positive ongoing results and external market and price variables, updates and future additions to the Company's MRE may then form the basis for development studies that may lead to the future declaration of a Probable Ore Reserve from those portions of the MRE at the Indicated (or higher) classification. Any such Ore Reserves then in turn may form the basis of technical and economic studies to investigate the potential to exploit those gold deposits in the future.