

Renegade Exploration Limited ABN 92 114 187 978 ASX RNX

Quarterly Report

For the quarter ending 31 March 2024

renegadeexploration.com

Renegade Exploration is developing a portfolio of advanced copper and gold projects in north-west Queensland.

Highlights

- Copper oxide zone and IP anomalies detected at Mount Glorious prospect, Cloncurry Project:
 - 18m @ 0.35% Cu, 194ppm Co
 - o 16m @ 0.43% Cu, 175ppm Co
 - 10m @ 0.20% Cu, 116ppm Co
- Exciting graphite, rare earths and uranium prospects discovered within Carpentaria Joint Venture's EPM 12561
 - New targets identified at Tommy Creek, Beacon, and Boundary prospects.

Post-quarter

- Stunning Mongoose Deeps Target nets \$300,00 CEI grant:
 - Renegade has identified a large, tier-1 drill target "Mongoose Deeps" just north of its Mongoose prospect.
 - Renegade has received a \$300,000 Collaborative Exploration Initiative (CEI) grant from the Queensland Government to fund drilling of the target scheduled for May.



Cloncurry Project (EPM8588) Copper | Gold | Cobalt

Queensland, Australia

Renegade has a ~29% interest in the Cloncurry Project which has Renegade earning back its interest in EPM8588. Renegade's interest will increase with further expenditure. The project also includes EPM28972, which Renegade holds 100%.

In January 2023, Renegade reached an agreement with Carpentaria Joint Venture (CJV) partner Mount Isa Mines (MIM) to become sole operator and funder of EPM8588¹, host to a number of advanced copper prospects including the Mongoose Prospect.

Mongoose Deposit

Located just south of Cloncurry, Mongoose is a primary target with significant historical copper-gold intercepts and is along strike from the neighbouring Great Australia Mine and Taipan Deposit. Mongoose has been the subject of two reverse circulation (RC) drilling programs in March and May 2023 to determine the potential for near term mining with the initial target being near surface copper oxides.

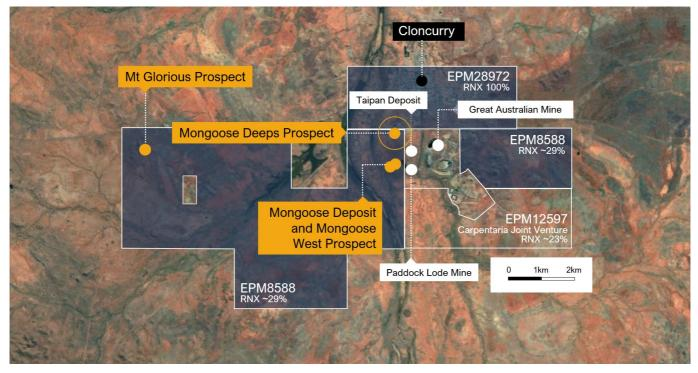


Figure 1. Mongoose Deposit, showing nearby open pit mines and resources.

¹ See ASX Release dated 16 January 2023; Renegade assumes control of Mongoose Project.



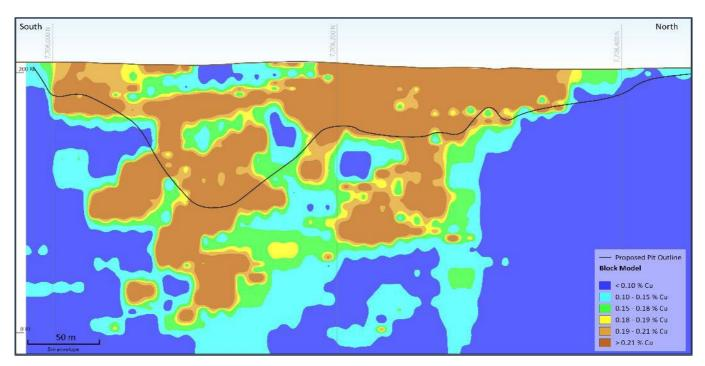


Figure 2. Mongoose Resource cross section showing smoothed optimised pit and block model heat map (447937E)

Renegade's drilling programs expanded the supergene oxide zone and discovered new high-grade sulphide zones. Subsequently, Renegade announced an inferred resource for Mongoose of:

3.1Mt @ 0.55% Cu and 0.07g/t Au utilising a 0.25% cut off².

Resource modelling was carried out during Q1 FY2024. Figure 2 highlights the highly mineralised nature of copper mineralisation at Mongoose. Copper was encountered in all holes drilled within the prospect area.

Mongoose Deeps Prospect

During the quarter, Renegade did substantial geophysical work and post end of quarter reported it had identified a very large magnetic anomaly³ just north of the Mongoose prospect, which it now plans to drill in May.

"Mongoose Deeps" displays a similar magnetic signature to the world-class Ernest Henry Cu-Au mine, located 35km north-east of Mongoose.

Historic geophysical data was reprocessed to uncover this stunning tier 1 magnetic anomaly, which is possibly the primary mineralised zone sitting beneath the Mongoose Cu-Au Deposit and Great Australia Cu-Au Mines.

The interpreted blind breccia pipe is consistent with surface geological observations and copper-gold mineralisation.

² See ASX Release dated 12 December 2023; Maiden Mongoose Cu-Au mineral resource estimate.

³ See ASX Release dated 11 April 2024; Stunning Mongoose Deeps Target nets \$300,000 CEI Grant.



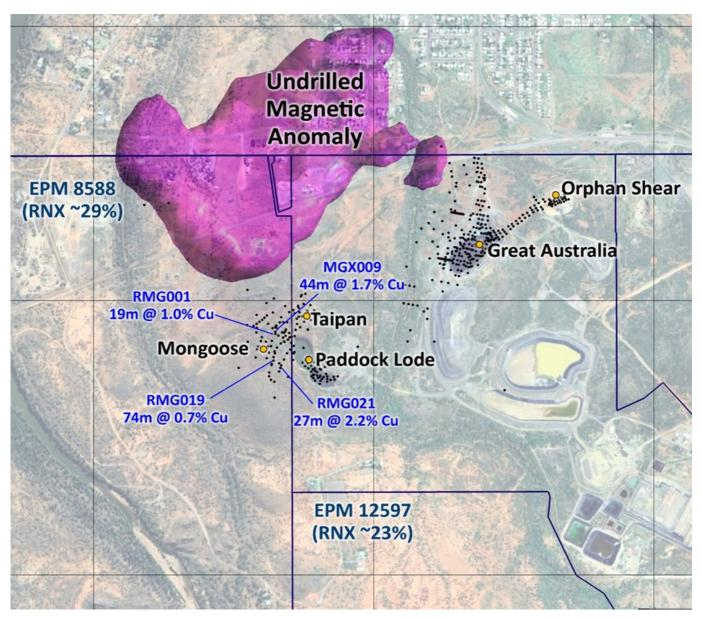


Figure 3. Plan view showing the very high magnetic anomaly and surrounding copper deposits & mines

In a major vote of confidence, Renegade has received a \$300,000 state grant to assist with funding the drilling of Mongoose Deeps, which is the maximum amount available in round 8 of the Queensland Government's Collaborative Exploration Initiative (CEI)⁴.

Renegade has just completed a close-spaced gravity survey (100m x 100m) to complement the historic previous regional (1km x 1km) program at Mongoose. This will aid in assisting to pinpoint the drill hole's siting and orientation. Drilling is scheduled to commence on or about 20 May 2024^{5} .

Geophysical Review

Renegade's in-depth review of Mongoose's historical data revealed that no inversion 3D modelling had been documented for the prospect. Geophysicist, Mr David McInnes, who has done significant work on several large deposits in the district, including Ernest Henry, was engaged to reprocess and run 3D

⁴ See ASX Release dated 11 April 2024; Stunning Mongoose Deeps Target nets \$300,000 CEI Grant.

⁵ See ASX Release dated 29 April 2024; Gravity survey over Mongoose Deeps completed.



modelling of Mongoose's historical data. The resulting large 3D model revealed a pipe like magnetic feature which commences ~300m below surface. The magnetic body is similar in dimension and intensity as the world-class Ernest Henry Cu-Au Mine, which is the fourth largest copper mine in Australia.

Upon interpretation of the magnetic body, Renegade identified a clear relationship between the realworld 3D viewing of the magnetic anomaly and surrounding copper-gold mines and deposits. This provides evidence for the potential of copper mineralisation occurring within the magnetic body. This program has been a significant process with work commencing in FY24 Q1 and results becoming available in FY24 Q2-Q3.

Drilling Program

The proposed program consists of a single diamond drill hole to a planned depth of 1,600m. The interpreted top of the breccia zone is a true depth of ~300m. The hole is designed to intercept the breccia at depth and at an angle to penetrate all the way through the large pipe. The primary target zone will be 1,000-1,500m down hole. The hole will take approximately eight weeks to complete with a drill slot scheduled for May.

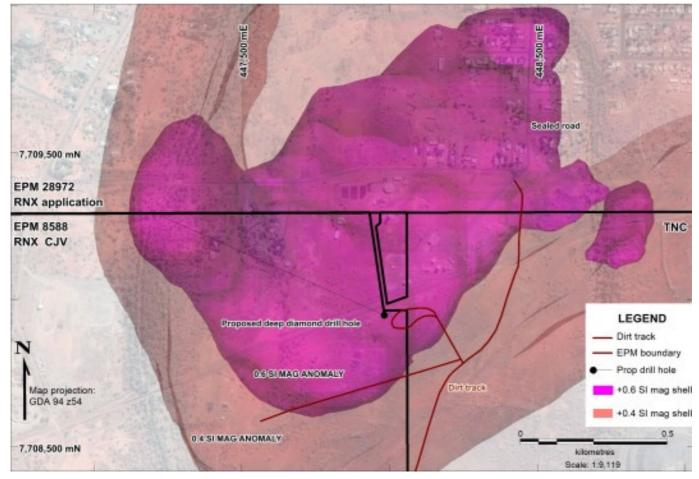


Figure 4. Plan view showing the very high magnetic anomaly and planned drill hole.



Mongoose West Prospect

"Mongoose West" is a new gossanous anomaly just 250m west of the Mongoose Deposit which was announced together with the Cloncurry Queen and other outcrops mapped and sampled in the immediate area⁶.

It appears the copper mineralisation at Mongoose continues west and will require more detailed field work and geophysics to establish drill targets. Recent field work has extended the Mongoose West Prospect and it is now around 500m in length⁷.

A ground based magnetic program has recently been completed at Mongoose West. It is proposed to use this work to finalise the planning of an RC program of 1,000 - 2,000m at Mongoose West to follow the Mongoose Deeps diamond drill hole.

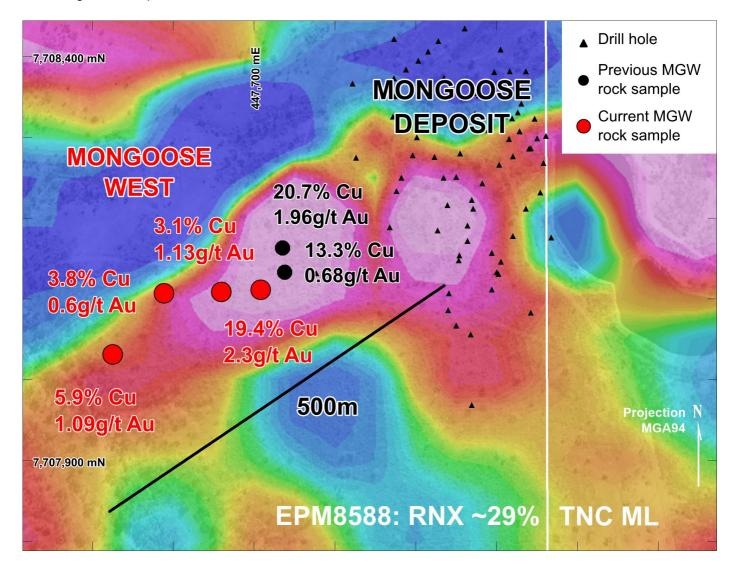


Figure 5. Mongoose Resource area with prospect locations and magnetics.

⁶ Refer ASX Release dated 22 November 2023; High grade copper discovered west of Mongoose.

⁷ Refer ASX Release dated 22 April 2024; Copper results extend Mongoose further west at Cloncurry.



Mongoose Background

The Mongoose Prospect is hosted by dolerite-gabbro-porphyritic basalts of the Toole Creek Formation. The mineralised zone is dominated by magnetite-actinolite-albite-chlorite altered, sheared and brecciated dolerites. The mineralisation is both primary and supergene in nature. The supergene zone is defined by the presence of malachite, chrysocolla, chalcocite, and cuprite. The fresh, primary (hypogene) copper mineralisation is defined by chalcopyrite with accessory pyrite.

The work completed by the CJV during 2013-14 delineated an extensive coincident magneticchargeable anomaly and based on this the CJV completed 3,988 m of reverse circulation (RC) and diamond drilling over 21 drill holes during 2013/2014.

The entire EPM 8588 permit area has numerous historical workings and has been the subject of substantial historical work programs including soil and rock chip sampling, geophysics, mapping and over 15,000m of drilling. This data has been compiled into Renegade's GIS and is the subject of ongoing review. Numerous prospects exist which require follow up (Figure 5).

In general, the previous programs were targeting large close to surface deposits. Renegade is working on models which will host smaller high-grade deposits that lend themselves to early mining and cash generating opportunities although as other larger opportunities present they will be analysed and followed up.

Following the commencement of the sole risking or Earn Back in EPM 8588, Renegade is the operator of the permit and controls expenditure, exploration and development of the permit. Renegade will earn back into the permit on terms similar to the existing CJV terms previously announced⁸.

⁸ Refer ASX Release dated 16 January 2023; Renegade assumes control of Mongoose Project.



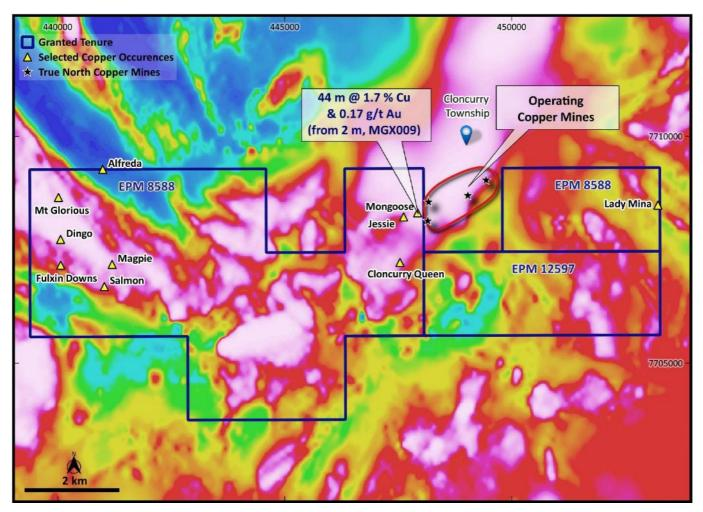


Figure 6. EPM 8588 - Mongoose prospect and other historical prospects identified to date.



Mt Glorious Prospect

Mt Glorious is located just 7km west of both Mongoose and the Cloncurry townsite and lies 500m south from the Barkly Highway.

Mt Glorious was mined up until approximately 2015 with limited availability of records. Mt Glorious consists of three pits, South Pit, Main Pit and North Pit. From the sampling completed to date, field mapping and observation of the geological settings it appears the ore grade was high.

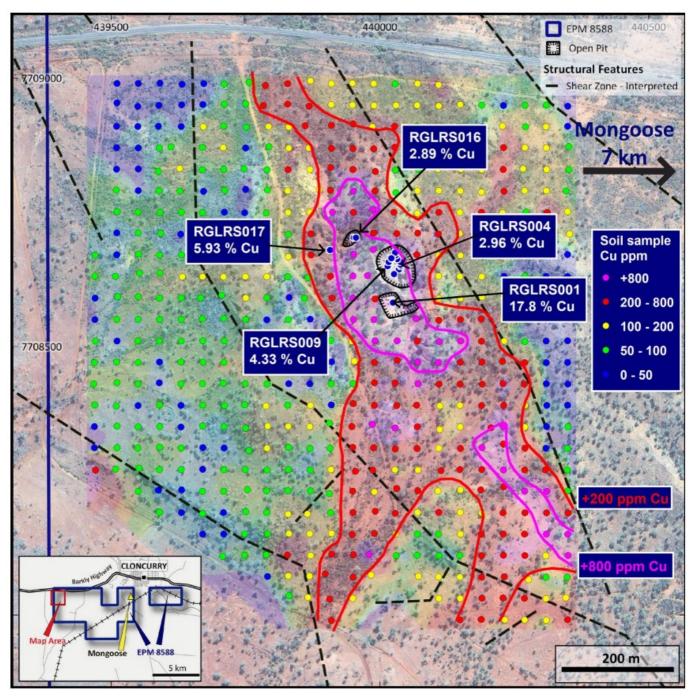


Figure 7. Mt Glorious Prospect showing recent soil sampling, high grade rock chips and Historic pit outlines.



Mt Glorious was the subject of ~1,000m of RC drilling in late October 2023. The drilling intersected a broad copper oxide zone with the following intercepts of interest⁹:

- > 18m @ 0.35% Cu, 194ppm Co (RGL001, from surface)
- > 16m @ 0.43% Cu, 175ppm Co (RGL004, from 4m)
- > 10m @ 0.20% Cu, 116ppm Co (RGL008, from 8m)

IP dipole-dipole processing has returned strikingly large anomalies at shallow depth. The IP anomalies are 150-200m wide and run for over 800m (see Figure 7).

Mt Glorious Geology

Copper deposits in the western portion of EPM8588 are separated into two dominant types. The first type of deposits are limestone hosted, where the copper is delivered into the limestone via faults and fractures. Copper precipitation is thought to occur due to a chemical reaction between the copper rich fluids and the carbonate rich rock. These deposits include Magpie, Salmon, Dolomite, and the Dingo historical mines. The second deposit type is where the copper is fault/breccia hosted with the quartzite country rock.

Mt Glorious is the second type and is hosted by quartzites and dolerites which have been faulted and brecciated thereby providing the open spaces and fluid pathways required for mineralisation. The mineralisation at Mt Glorious is characterised by a large alteration system covering numerous faults which display differing elemental enrichments. From west to east, the faults display hematite enrichment, followed by a line of faults with copper enrichment, then by a zone of pyrite enrichment. The structures of interest are mainly steep dipping and trend to the NW and dipping steeply to the NE (70-80°). These faults develop into a quartz-hematite breccia and gossan in the central area. A secondary fault system is highlighted by a hematite rich ridge which trends WNW. Mineralisation within the open pits at Mt Glorious consists of supergene copper enrichment. The dominant copper minerals are chalcocite, cuprite, malachite, azurite and chrysocolla.

⁹ Refer ASX Release dated 18 January 2024; Copper oxide zone discovery and IP anomalies detected.



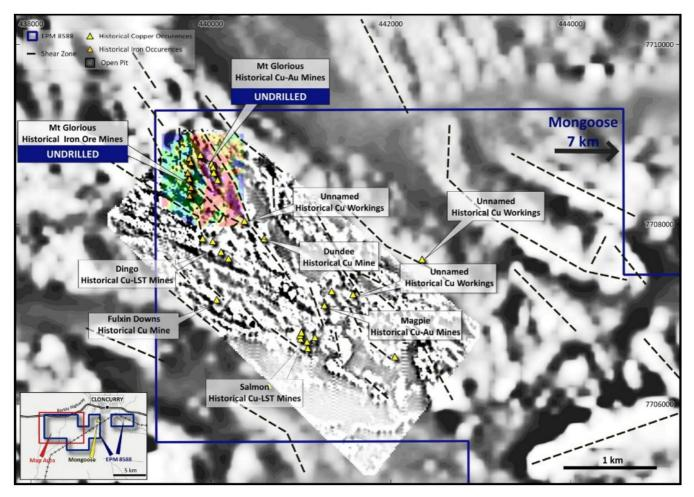


Figure 8. Mt Glorious Prospect showing recent high grade rock chips, pit outlines, copper in soil. anomaly (red + 250 ppm Cu, pink + 800 ppm Cu) on Magnetics RTP 1VD background.



Carpentaria Joint Venture Copper | Gold | Cobalt

Queensland, Australia

Renegade has a 23% interest in the Carpentaria Joint Venture (CJV) which covers a package of advanced copper and gold projects in Queensland's Cloncurry mining district. Our operating partner is Mount Isa Mines Limited (a subsidiary of Glencore plc).

Fountain Range (EPM 12561)

During the quarter, Renegade carried out first pass exploration work on EPM 12561. The work consisted of rock sampling and mapping. Assays for the sampling were received in January 2024.

The focus of the work was identification of previously identified graphite, rare earths, uranium and copper occurrences. MIM has previously conducted drilling and reported large high-grade intersections of graphite. Renegade has compiled this data, reported it to JORC12¹⁰ and incorporated it with the rock chip sampling undertaken to identify and understand better the size and structure of the graphite.

Drilling in the Tommy Creek area generally targeted copper prospects, with a single drill hole testing for Total Graphitic Content (% TGC) which intercepted:

- 211m @ 11.1% TGC from 24m, including
 - > 23m @ 21.2% TGC from 120m

Selected Renegade sampling from three square kilometres returned:

- > 24.7 % TGC
- > 15.2 % TGC
- > 14.3 % TGC
- > 13.4 % TGC
- > 12.8 % TGC
- > 12.2 % TGC

¹⁰ Refer ASX Release dated 17 January 2023; Tommy Creek yields graphite, TREO, uranium and copper.



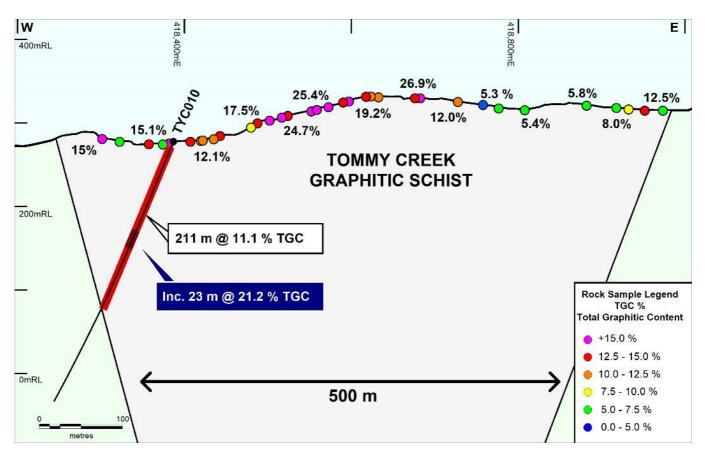


Figure 9. Tommy Creek Cross section - Hole TYC010 looking north and showing Total Graphitic Content of surface rock samples.

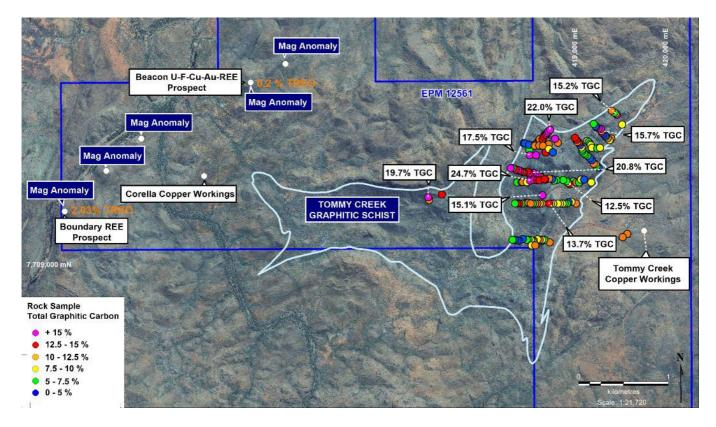


Figure 10. Tommy Creek prospect area of EPM12561reconnaissance of the Beacon U-REE



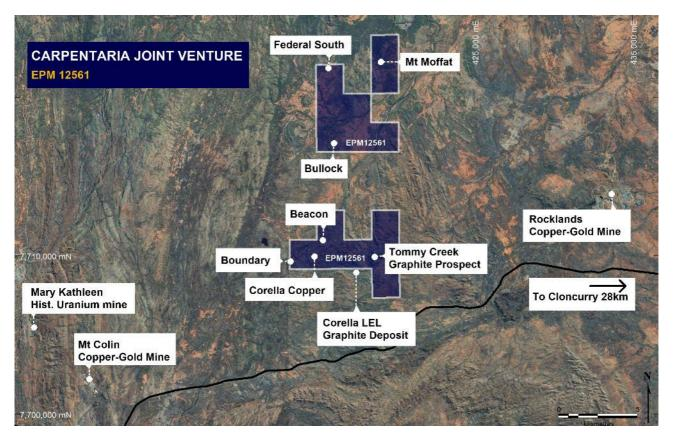


Figure 11. Location of EPM 12561 – Carpentaria Joint Venture, showing Tommy Creek Graphite prospect and the Boundary and Beacon rare earth prospects.

First pass prospect testing of the rare earths returned:

- > 0.12 % TREO and 303 ppm U (RBCRS003)
- > 0.21 % TREO and 142 ppm U (RBCRS001)

Tommy Creek Project Background

There are numerous U-REE, Cu, and graphite prospects within the Tommy Creek area of EPM 12561.

The area was first actively explored for copper/base metals during the mid-1970's by Jododex Australia Pty Ltd and then by Conzinc-RioTinto during the 1980's, who focused on exploring for Mary Kathleen style mineralisation. MIM/Glencore were the next active tenement explorers and were looking for copper, graphite and REE.

The Glencore work consists of soil sampling, rock sampling, IP/EM geophysics, and drilling. An example of the high-grade rock samples at Tommy Creek are¹¹:

26.9% TGC (EX096839)
22.0% TGC (EX096877)
20.8% TGC (EX096876)

Rock sampling at the Boundary REE prospect returned:

- 2.03 % TREO (EX102432) 0.50 % TREO (EX102434)
- 0.43 % TREO (EX102433)

¹¹ Refer ASX Release dated 17 January 2023; Tommy Creek yields graphite, TREO, uranium and copper.



Edgarda Copper-Cobalt Prospect (EPM 12180)

Edgarda is located within 9km of the three recent Carnaby Resources discoveries, including Nil Desperandum, Lady Fanny and Mount Hope. In the final quarter of 2023 two holes were drilled by the operator of the CJV.

No work was undertaken during the quarter. Site visit to the Little Beauty prospect area is planned following the current rain season.

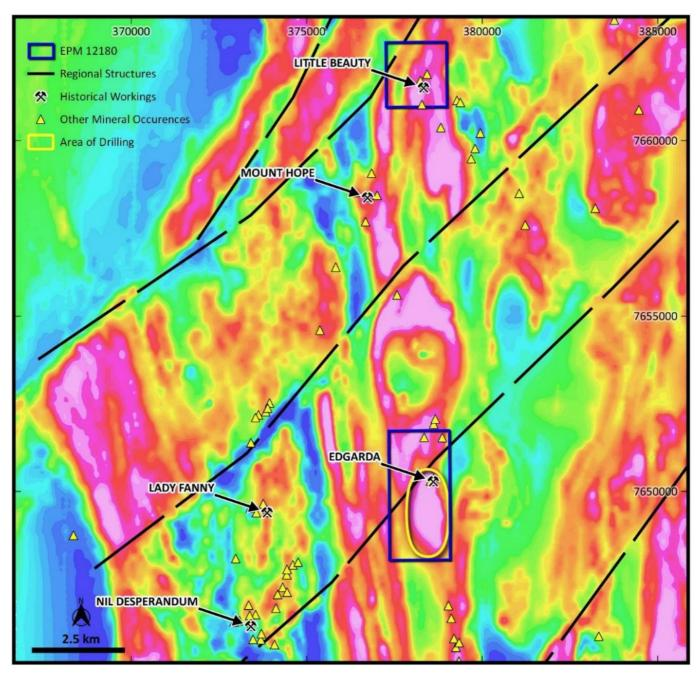


Figure 12. Magnetics RTP showing recent nearby significant Cu discoveries.



North Isa Project

Queensland, Australia

The North Isa Project which is located directly north of Glencore's George Fisher Mine and approximately 40km north of Mt Isa township. Renegade met its expenditure requirement with Glencore and now owns 75% of the project.

Due to the focus on the Mongoose and Mt Glorious Prospects no exploration work was undertaken at the North Isa Project in the quarter. Planned programs include soil sampling, geophysics and mapping at the Tulloch Prospect with potential follow up drilling at Lady Agnes.

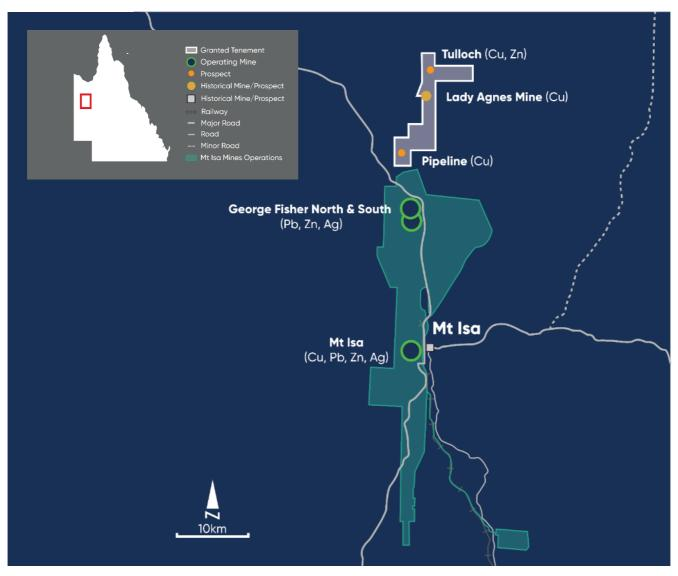


Figure 13. Location of North Isa Project showing major prospects and proximity to Mount Isa.



Aramac Project Vanadium | Rare Earths

Queensland, Australia

Renegade has made applications for a number of permits in the Barcaldine region. The permits cover previously discovered Toolebuc formation which is the host to Vanadium deposits to the north in the Julia Creek and Richmond areas. Substantial historical work has been undertaken on the permits which contains well know sedimentary oil shale mineralisation with potential vanadium and rare earth element enrichment. Upon receipt of final permit grants, Renegade is undertaking a major review of previous data with a view to formulating field exploration programs.

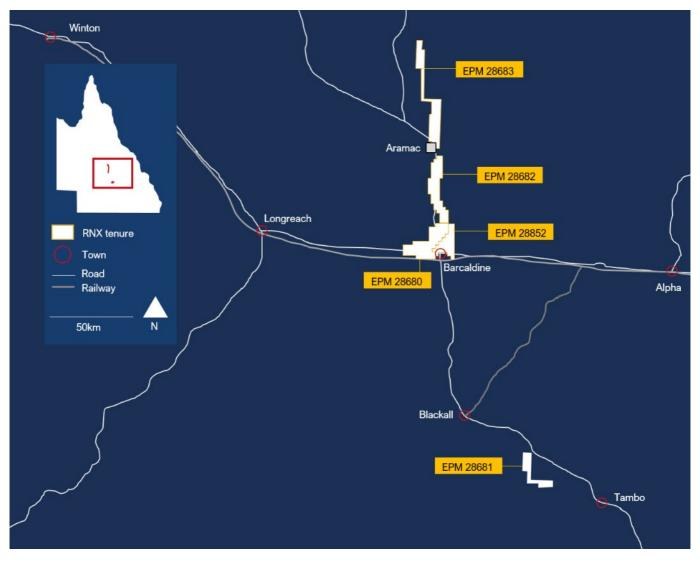


Figure 14. Location of Aramac permits.



Corporate

Financial Position

At the end of the quarter, Renegade had 1,003.7M ordinary shares on issue and the equivalent funds of \$32,000 at bank as of 31 March 2024.

Renegade has¹² secured a 12% \$700,000 Loan Facility secured against the funds owed for settlement on the Yukon Project sale. This facility is currently drawn to \$800,000 at end of quarter. The lender has agreed to extend the facility to 18 April 2024. Extra funds, up to \$1m, were made available by the lender.

Negotiations around payment of the outstanding amount due on the Yukon sale continue.

ASX Additional Information

Renegade spent a total of \$112,000 on exploration and evaluation expenditure during the quarter as is summarised in this report:

- EPM8588 (Cloncurry Project) \$64,000
- North Isa Project \$13,000
- Other Projects \$35,000
- No expenditure was incurred on mining production or development activities during the quarter.

No payments were made to related parties of Renegade during the March 2024 quarter.

This quarterly report has been authorised by the Board of Renegade Exploration Limited.

For more information, please contact:

Robert Kirtlan	Gareth Quinn
Director	Investor Relations
Ph: 1300 525 118	Mobile + 61 417 711 108
info@renegadeexploration.com	gareth@republicpr.com.au

¹² Refer ASX Release dated 20 July 2023; Renegade locks in funding facility.



Company Profile

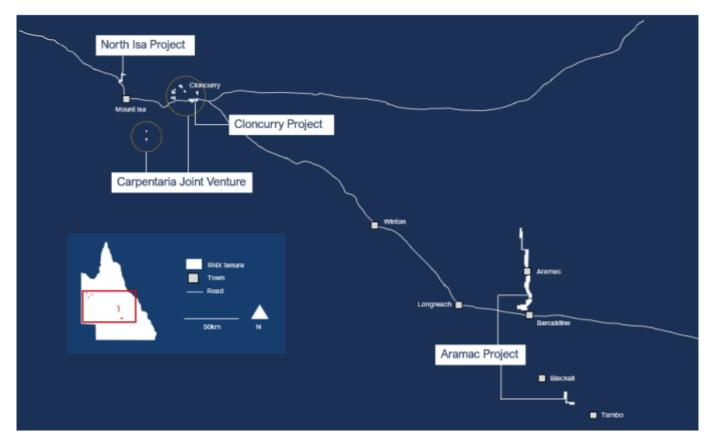
About Renegade Exploration Limited

Renegade Exploration Limited (ASX:RNX) is an Australian based minerals exploration company developing a portfolio of advanced copper and gold projects in north-west Queensland.

Renegade's immediate primary focus is the Cloncurry Project located in mining infrastructure rich Cloncurry. In January 2023, Renegade reached an agreement with Carpentaria Joint Venture partner Mount Isa Mines (MIM) to become sole operator and funder of the project¹³, which is very advanced in terms of exploration activity.

The company has expanded its north-west Queensland operations with a 75% interest in a joint venture on the North Isa Project, located just north of MIM's George Fisher mining operations near Mount Isa.

More recently, Renegade has made applications for five permits in the Barcaldine region. The company's Aramac tenements cover the previously discovered Toolebuc formation which is host to vanadium deposits to the north in the Julia Creek and Richmond areas.



For further information www.renegadeexploration.com

¹³ Refer ASX Release; Renegade assumes control of Mongoose Project dated 16 January 2023



Competent Person Statement and Geological Information Sources

The information in this announcement that relates to geological information for Mongoose Project is based on information compiled by Mr Edward Fry, who is a full-time employee of the Company. Mr Fry is a Member of the Australian Institute of Mining and Metallurgy. Mr Fry has sufficient experience which is relevant to the style of mineralisation and type of deposit under consideration and the activity he is undertaking to qualify as a Competent Person as defined in the 2012 Edition of the Australiasian Code for Reporting of Exploration Results (JORC Code). Mr Fry consents to the inclusion in the report of the matters based on the information in the form and context in which it appears.

The references in this announcement to Exploration Results were reported in accordance with Listing Rule 5.7 in the following announcements:

ASX Release Title	Date
Renegade acquires interest in the Carpentaria Joint Venture	17 December 2020
Renegade assumes control of Mongoose Project	16 January 2023
Glorious rock chips from Mt Glorious	19 June 2023
Up to 25% Cu confirms high grade sulphide at Mongoose	8 May 2023
Large high-grade copper zones continue at Mongoose	4 July 2023
Renegade locks in funding facility	20 July 2023
Superb soils from Mt Glorious Copper Prospect	27 July 2023
High grade copper discovered west of Mongoose	22 November 2024
Maiden Mongoose Cu mineral resource estimate	12 December 2023
Tommy Creek yields graphite, TREO, uranium and copper	17 January 2024
Copper oxide zone discovery and IP anomalies detected	18 January 2024
Stunning Mongoose Deeps target nets \$300,000 CEI grant	11 April 2024
Gravity survey completed over Mongoose Deeps	29 April 2024

The company confirms it is not aware of any new information or data that materially affects the information included in the previous market announcements noted above.

The references in this announcement to Mineral Resource estimates were reported in accordance with Listing Rule 5.8 in the following announcement:

ASX Release Title	Date
Maiden Mongoose Cu-Au Mineral Resource Estimate at Cloncurry Project	12 December 2023

In accordance with ASX Listing Rule 5.23, the Company confirms that it is not aware of any new information or data that materially affects the information included in the previous market announcement noted above and that all material assumptions and technical parameters underpinning the Mineral Resource estimates in the previous market announcement continue to apply.



Tenement Summary

Mining claims/permits held at 31 March 2024

Australian Projects	Permit Number	Permit Type	Type of Interest	Interest at Start of Quarter	Interest at End of Quarter
Carpentaria	EPM8586	Exploration Licence	Direct	23.03%	23.03%
JVA (QLD)	EPM8588	Exploration Licence	Direct	27.74%	28.72%
	EPM12180	Exploration Licence	Direct	23.03%	23.03%
	EPM12561	Exploration Licence	Direct	23.03%	23.03%
	EPM12597	Exploration Licence	Direct	23.03%	23.03%
Australian Projects	Permit Number	Permit	Type of Interest	Interest at Start of Quarter	Interest at End of Quarter
	EPM27508	Exploration Licence	Direct	75%	75%
	EPM28680	Exploration Licence (application)	Direct	100%	100%
Queensland	EPM28681	Exploration Licence	Direct	100%	100%
Projects	EPM28682	Exploration Licence (application)	Direct	100%	100%
	EPM28683	Exploration Licence	Direct	100%	100%
	EPM28852	Exploration Licence (application)	Direct	100%	100%
	EPM28972	Exploration Licence (application)	Direct	100%	100%
Canadian Projects	Claim Name	Claim Numbers	Type of Interest	Interest at Start of Quarter	Interest at End of Quarter
	А	1-8, 57-104	Claim owner	90%	90%
	AMB	1-112, 115-116, 123-150	Claim owner	90%	90%
	AMBfr	117-122, 151-162	Claim owner	90%	90%
	Andrew	1-Oct	Claim owner	90%	90%
	Atlas	1-Jun	Claim owner	90%	90%
	В	53, 55, 57, 59, 61, 63, 65-74, 79-100, 105-126	Claim owner	90%	90%
	В	127-194	Claim owner	100%	100%
	Bridge	1-8, 11-16, 19-32	Claim owner	90%	90%
	Clear	Jan-25	Claim owner	100%	100%
Yukon Base	Dasha	1-Jun	Claim owner	90%	90%
Metal Project	Data	1-320	Claim owner	100%	100%
	Link	1-231	Claim owner	100%	100%
	Myschka	1-17, 19-96	Claim owner	90%	90%
	Ozzie	Jan-32	Claim owner	90%	90%
	Riddell	Jan-80	Claim owner	100%	100%
	Scott	Jan-36	Claim owner	90%	90%
	Shack	1-May	Claim owner	100%	100%
	Sophia	1-Apr	Claim owner	90%	90%
	ТА	1-332	Claim owner	100%	100%

No mining claims / permits were acquired or disposed of during the quarter.



Appendix 5B

Mining exploration entity or oil and gas exploration entity quarterly cash flow report

31 March 2024

Name of entity

RENEGADE EXPLORATION LIMITED

ABN

92 114 187 978

Quarter ended ("current quarter")

Consolidated statement of cash flows		Current quarter \$A'000	Year to date (9 months) \$A'000
1.	Cash flows from operating activities	-	-
1.1	Receipts from customers	-	-
1.2	Payments for		
	(a) exploration & evaluation	-	-
	(b) development	-	-
	(c) production	-	-
	(d) staff costs	-	-
	(e) administration and corporate costs	(119)	(612)
1.3	Dividends received (see note 3)	-	-
1.4	Interest received	0	0
1.5	Interest and other costs of finance paid	-	-
1.6	Income taxes paid	-	-
1.7	Government grants and tax incentives	-	-
1.8	Other (GST refunds)	16	63
1.9	Net cash from / (used in) operating activities	(103)	(549)
2.	Cash flows from investing activities		

2.	Cash flows from investing activities		
2.1	Payments to acquire or for:		
	(a) entities	-	
	(b) tenements	-	-
	(c) property, plant and equipment	-	(12)
	(d) exploration & evaluation	(112)	(534)
	(e) investments	-	-
	(f) other non-current assets	-	-
2.2	Proceeds from the disposal of:		
	(a) entities	-	
	(b) tenements	-	-



Consolidated statement of cash flows		Current quarter \$A'000	Year to date (9 months) \$A'000
	(c) property, plant and equipment	-	-
	(d) investments	-	92
	(e) other non-current assets	-	-
2.3	Cash flows from loans to other entities	-	-
2.4	Dividends received (see note 3)	-	-
2.5	Other (provide details if material)	-	-
2.6	Net cash from / (used in) investing activities	(112)	(454)

3.	Cash flows from financing activities		
3.1	Proceeds from issues of equity securities (excluding convertible debt securities)	-	-
3.2	Proceeds from issue of convertible debt securities	-	-
3.3	Proceeds from exercise of options	-	150
3.4	Transaction costs related to issues of equity securities or convertible debt securities	-	-
3.5	Proceeds from borrowings	180	800
3.6	Repayment of borrowings	-	-
3.7	Transaction costs related to loans and borrowings	-	-
3.8	Dividends paid	-	-
3.9	Other (provide details if material)	-	-
3.10	Net cash from / (used in) financing activities	180	950

4.	Net increase / (decrease) in cash and cash equivalents for the period		
4.1	Cash and cash equivalents at beginning of period	67	85
4.2	Net cash from / (used in) operating activities (item 1.9 above)	(103)	(549)
4.3	Net cash from / (used in) investing activities (item 2.6 above)	(112)	(454)
4.4	Net cash from / (used in) financing activities (item 3.10 above)	180	950
4.5	Effect of movement in exchange rates on cash held	-	-
4.6	Cash and cash equivalents at end of period	32	32



5.	Reconciliation of cash and cash equivalents at the end of the quarter (as shown in the consolidated statement of cash flows) to the related items in the accounts	Current quarter \$A'000	Previous quarter \$A'000
5.1	Bank balances	32	67
5.2	Call deposits	-	-
5.3	Bank overdrafts	-	-
5.4	Other (Term deposit)	-	-
5.5	Cash and cash equivalents at end of quarter (should equal item 4.6 above)	32	67

6.	Payments to related parties of the entity and their associates	Current quarter \$A'000
6.1	Aggregate amount of payments to related parties and their associates included in item 1	-
6.2	Aggregate amount of payments to related parties and their associates included in item 2	-
	if any amounts are shown in items 6.1 or 6.2, your quarterly activity report must include ation for, such payments.	a description of, and an

Payments for Directors consulting fees related to in field work and Directors fees.

Financing facilities Note: the term "facility' includes all forms of financing arrangements available to the entity. Add notes as necessary for an understanding of the sources of finance available to the entity.	Total facility amount at quarter end \$A'000	Amount drawn at quarter end \$A'000
Loan facilities	1,000	800
Credit standby arrangements	-	-
Other (please specify)	-	-
Total financing facilities	1,000	800
	arrangements available to the entity. Add notes as necessary for an understanding of the sources of finance available to the entity. Loan facilities Credit standby arrangements Other (please specify)	arrangements available to the entity.endAdd notes as necessary for an understanding of the sources of finance available to the entity.\$A'000Loan facilities1,000Credit standby arrangements-Other (please specify)-

7.5 Unused financing facilities available at quarter end

7.6 Include in the box below a description of each facility above, including the lender, interest rate, maturity date and whether it is secured or unsecured. If any additional financing facilities have been entered into or are proposed to be entered into after quarter end, include a note providing details of those facilities as well.

Renegade entered into a Loan Facility Agreement on 20 July 2023. The facility is for up to \$700,000 at an interest rate of 12%pa for six months and is secured against the outstanding Yukon Option Agreement amount outstanding. The lender has agreed to extend the facility to April 18, 2024 and increase the loan amount if necessary.

200



8.	Estim	nated cash available for future operating activities	\$A'000
8.1	Net ca	sh from / (used in) operating activities (item 1.9)	(103)
8.2		ents for exploration & evaluation classified as investing es) (item 2.1(d))	(112)
8.3	Total r	elevant outgoings (item 8.1 + item 8.2)	(215)
8.4	Cash a	Cash and cash equivalents at quarter end (item 4.6) 3	
8.5	Unuse	Unused finance facilities available at quarter end (item 7.5) 200	
8.6	Total available funding (item 8.4 + item 8.5) 23		232
8.7	Estimated quarters of funding available (item 8.6 divided by item 8.3)		1
	Note: if the entity has reported positive relevant outgoings (ie a net cash inflow) in item 8.3, answer item 8.7 as "N/A". Otherwise, a figure for the estimated quarters of funding available must be included in item 8.7.		
8.8	If item 8.7 is less than 2 quarters, please provide answers to the following questions:		
	8.8.1 Does the entity expect that it will continue to have the current level of net operating cash flows for the time being and, if not, why not?		
	Answer: Yes		
	8.8.2 Has the entity taken any steps, or does it propose to take any steps, to raise further cash to fund its operations and, if so, what are those steps and how likely does it believe that they will be successful?		
	Answer: Yes, refer to 8.8.3 below		
	8.8.3 Does the entity expect to be able to continue its operations and to meet its business objectives and, if so, on what basis?		
	Answer: In April 2024, Renegade has raised net capital of \$2.16m (refer ASX Release dated 24 April 2024; \$2.3m placement underwrites Mongoose Deeps target drilling) and is also the recipient of a QLD \$0.3m government grant towards drilling the Mongoose Deeps target (refer ASX Release dated 11 April 2024; Stunning Mongoose Deeps target nets \$300,000 CEI grant).		
	Note: where item 8.7 is less than 2 quarters, all of questions 8.8.1, 8.8.2 and 8.8.3 above must be answered.		

Compliance statement

- 1 This statement has been prepared in accordance with accounting standards and policies which comply with Listing Rule 19.11A.
- 2 This statement gives a true and fair view of the matters disclosed.

Date: 30 April 2024

Authorised by: <u>The Board of Renegade Exploration Limited</u> (Name of body or officer authorising release – see note 4)