

A well-funded explorer with a diversified portfolio in NSW and South Australia

# Breakthrough mineral discoveries on Australia's Eastern Seaboard

Euroz Hartleys Bremer Bay Conference 31 October 2024

talismanmining.com.au

**ASX: TLM** 

#### **Investment Highlights**





Highly prospective tenure across multiple projects in a Tier-1 jurisdiction



Active on-ground exploration



Multiple commodity exposure



Reliable funding – ongoing royalty revenue stream + strong cash balance



Systematic and methodical exploration approach



Focused and experienced team



Two significant discoveries in the first round of deeper, larger target testing



Large scale exploration and development opportunity in

- Cobar Basin NSW
- Macquarie Arc NSW
- Gawler Craton South Australia





Well-funded, strong exploration DNA, highly leveraged to exploration success

#### **NSW - Lachlan and Macquarie Arc**

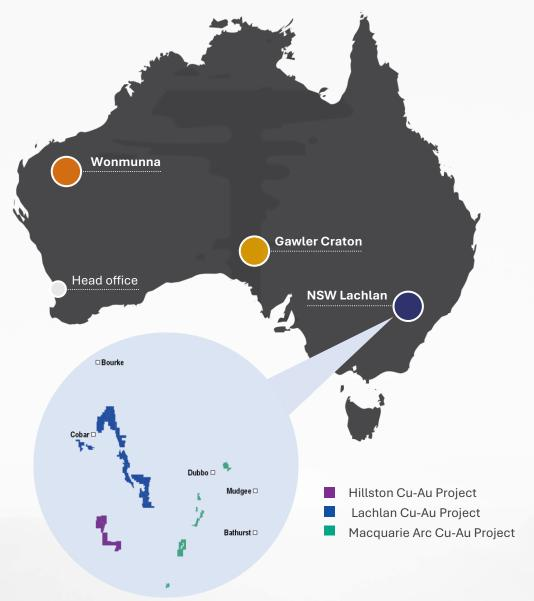
- Three projects covering ~6,200km<sup>2</sup>
- World-class metal province
- Major new phase of drilling underway
- Significant zones of high-grade lead-zinc-silver-copper-gold mineralisation at Durnings
- Exciting new porphyry copper-gold project at Yarindury

#### **SA - Gawler Craton**

- Mabel Creek IOCG Project
- ~1,040km² in under-explored terrain
- Close to major world-class mines (Prominent Hill, Olympic Dam)
- New gravity targets of significant scale to drill

#### **WA - Wonmunna Iron Ore Royalty**

- Uncapped 1% gross revenue royalty
- Operated by Mineral Resources (ASX: MIN)
- Production commenced March 2021
- \$25.6m in receipts to date



#### **Corporate Overview**



#### **Capital Structure**

188.3M

Shares on issue

11.6M

Unlisted options

(Exercise Prices: 20.1c - 26.4c)

A\$45.2M

Market Capitalisation

(24c/share - 29 Oct 2024)

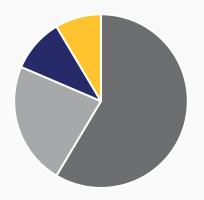
A\$6.1M

Cash & Liquids
(30 Sept 2024)

Nil Debt A\$39.1M Enterprise value

#### **Shareholder Ownership**

- Board & Management
- HNW Investors
- Harmanis Holdings
- Retail



#### **Experience Board & Management**



Kerry Harmanis
Non-Executive Chairman



Peter Benjamin
Non-Executive Director



Jeremy Kirkwood Non-Executive Director



Andrew Munckton
Managing Director



Brian Dawes
Non-Executive Director



**Tim Sharp**Exploration Manager



#### Owned and operated by Mineral Resources in Pilbara of WA

Part of MinRes -Pilbara Hub. Ore mined and trucked to Port Hedland for shipping and sale. Wonmunna is one of two mines (Iron Valley is the other) that currently supply ore for Pilbara Hub

Pilbara Hub FY24 Actual 10.4m wmt Wonmunna ~60% of feed in FY24, ~50% of feed LOM.

Pilbara Hub FY25 guidance – 9.0Mt-10.0Mt Iron ore Lump (25%) and Fines.

Wonmunna Shipping to date – 18.1Mt
Pre-Mining Ore Reserve and Mineral Resource
Exploration and Definition Drilling – FY25

#### Talisman royalty payments

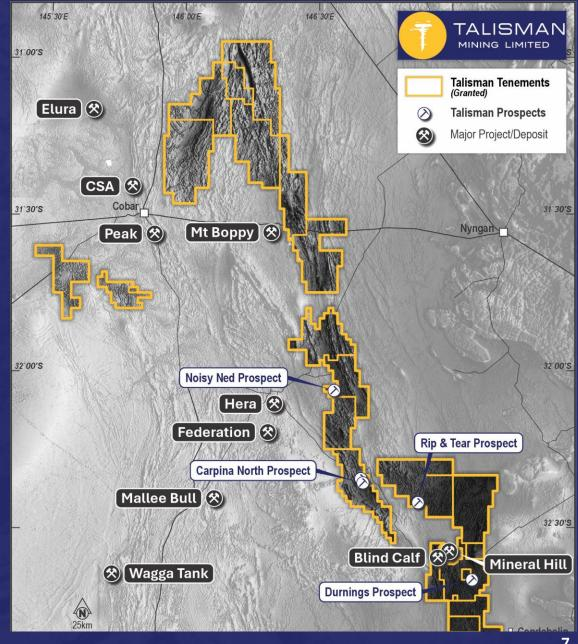
- To date A\$25.6M
- FY24 A\$8.6M
- SQ24 A\$2.5M



### Lachlan Base Metals and Copper-Gold Project

#### Extensive, high-quality portfolio in a world-class mineral districts

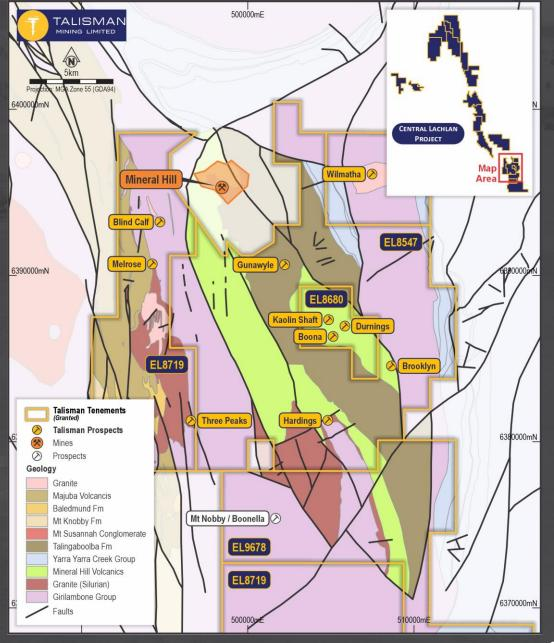
- Highly prospective ~6,000km<sup>2</sup> exploration portfolio in the Lachlan Fold Belt, NSW
- World-class mineral field, hosting numerous Tier-1 deposits:
  - Cadia, Cowal, North Parkes porphyry copper-gold
  - Cobar Basin Epithermal-style lead-zinc-silver-copper
  - Vein-style high-grade gold-silver
- Recent significant discoveries and mine developments:
  - Tomingley gold, Hera/Federation copper-lead-zinc-silver
- Talisman tenure spans significant controlling structures:
  - Areas under cover have not been well explored
  - All significant deposits are structurally controlled
- Exploration targeting using geophysics and structural geology
- Large-scale lead-silver-zinc system intersected at Rip N Tear
- Significant high-grade Zn-Pb-Ag-Cu-Au system intersected at Durnings



### Lachlan Project NSW Durnings Prospect

#### Stage 1 – Scope the project size potential

- Mineral Hill Canbelego Volcanic Belt
- Durnings Prospect associated with strong base metals soil geochemistry
- SE along strike of Mineral Hill (Kingston Resources)
- 710sqkm and 26Km strike length of the prospective Structure
- Dominant position over the most prospective ground
- Large IP anomalies implying substantial structurally controlled targets – never tested
- Previous & Historical results
  - DRRC0001 8m at 6.3g/t Au, 0.77% Cu, 0.36% Zn, 6.3g/t Ag<sup>1</sup>
  - KSRC0008 32m at 0.37g/t Au, 1.25% Pb, 12.1g/t Ag<sup>2</sup>
- Potential to be
  - High Grade, reasonable scale
  - Multiple deposits Cu-Au rich Multi-commodity
  - Nearby established process plant and infrastructure

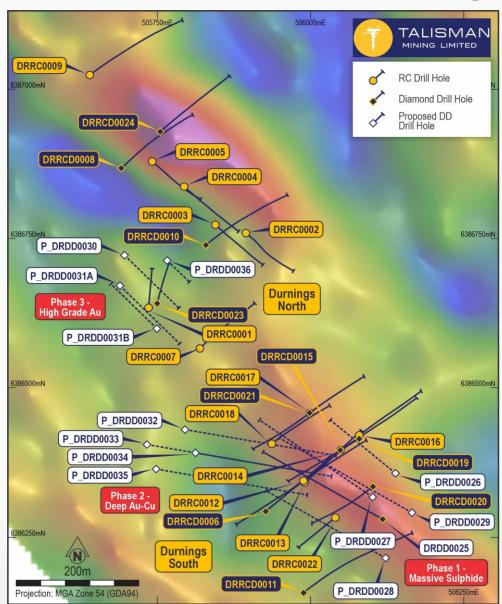




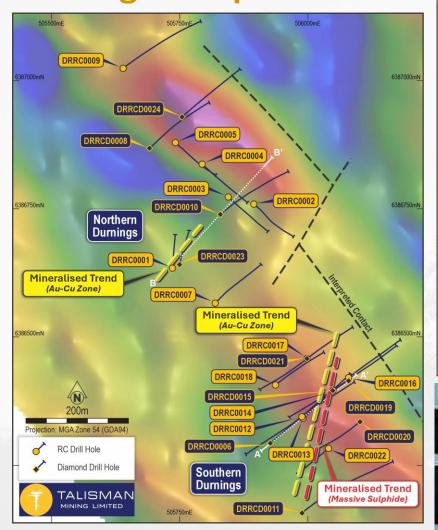
## Lachlan Project NSW Durnings Prospect

#### Stage 2 – Follow Up Drill Test

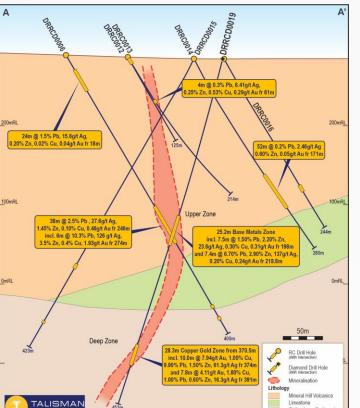
- Initial 24 RC and DD holes drilled in 2 phases
- Two new zones Discovered
- Southern Durnings DRRCD0006 and DRRCD0019 Results<sup>3</sup>
  - High grade, Base Metals mineralization
    - 6m at 10.3% Pb, 3.5% Zn, 126g/t Ag, 0.4% Cu, 1.93g/t Au from 274m
    - **7.4m at 6.7% Pb, 2.9% Zn, 137g/t Ag,** 0.2% Cu, 0.24g/t Au from 198m
  - Second Zone High grade, Cu-Au and Base Metals mineralisation
    - **28m at 4.03g/t Au, 0.9% Cu,** 3.8% Pb, 0.7% Zn, 26.5g/t Ag from 370m incl.
    - 10m at 7.94g/t Au, 1.0% Cu, 9.9% Pb, 1.5% Zn, 61.3g/t Ag from 374m
- Northern Durnings DRDD0023 Results<sup>4</sup>
  - High grade, Cu-Au mineralisation
    - 4m at 12.6g/t Au, 0.5% Cu, 0.4% Pb, 0.6% Zn and 11.4g/t Ag from 90m
    - 13m at 1.35g/t Au, 0.3% Cu, 2.7% Pb, 0.3% Zn and 18.1g/t Ag from 65m
- Next Steps
  - 4700m RC and diamond drilling program commenced 15 October. First hole DRDD0025 at Southern Durning complete.<sup>5</sup>



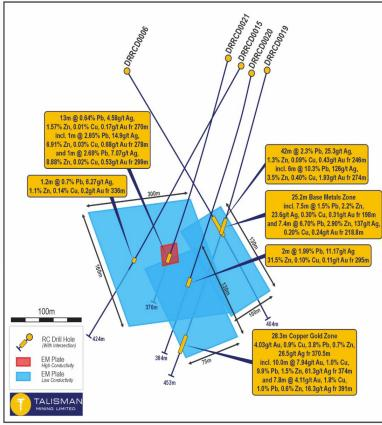
### Lachlan Project NSW Durnings Prospect




**Durnings Interpreted Cross Section** 



Orthogonal View Southern Durnings DHEM plates





#### **Macquarie Arc Project NSW**





Large Magnetic and Gravity
Anomaly untested by drilling

The Yarindury Cu-Au Prospect is an undrilled anomaly in lightly-explored project within the Macquarie Arc Porphyry Cu-Au corridor of New South Wales

100%-owned project

Yarindury is located approximately 30km northeast of Dubbo in NSW

Macquarie Arc is Australia's premier porphyry Cu-Au district with production from Cadia (Newmont), North Parkes (Evolution), Cowal (Evolution) and Tomingley (Alkane).

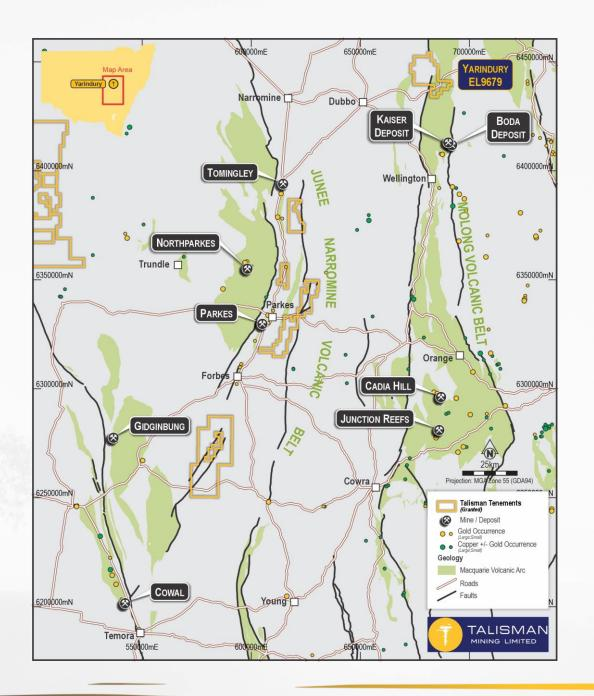
Recent large discoveries, Boda/Kaiser, Spur

Tenure Granted, Access confirmed



#### **Yarindury Cu-Au Project**<sup>7</sup>

- Exploration Licence (EL9679)
- Tenure spans Ordovician age Volcanics containing complex deep-seated intrusions
- Previously explored by Newcrest 2017 and Golden Cross 2010
- Coincident gravity-magnetic anomalies on major basin structures
- Post-mineral cover across tenure up to 250m.
   Newcrest drilling at other targets in area confirmed Ordovician basement
- Yarindury Cu-Au target not tested with drilling
- Detailed magnetic and regional gravity data acquired. Landholder engagement for onground activities complete
- Drill testing commenced October 2024



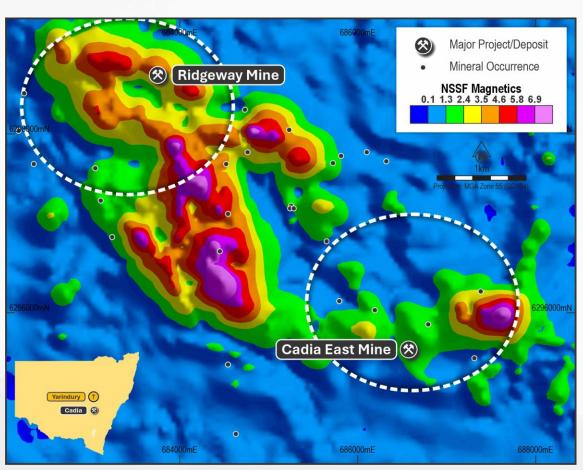


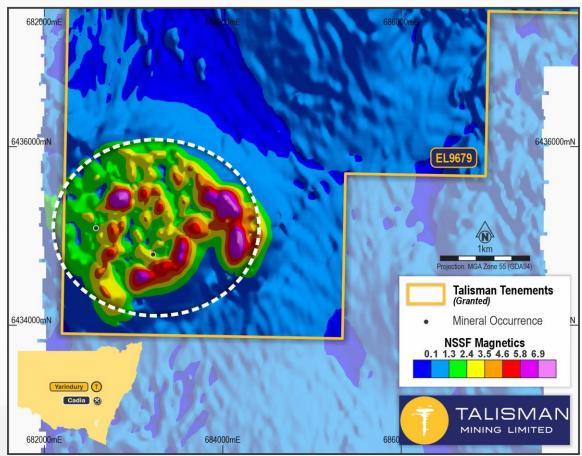
#### **Macquarie Arc Project**



13

#### Cadia-Ridgeway Magnetic Anomaly vs Yarindury Magnetic Anomaly<sup>7</sup>



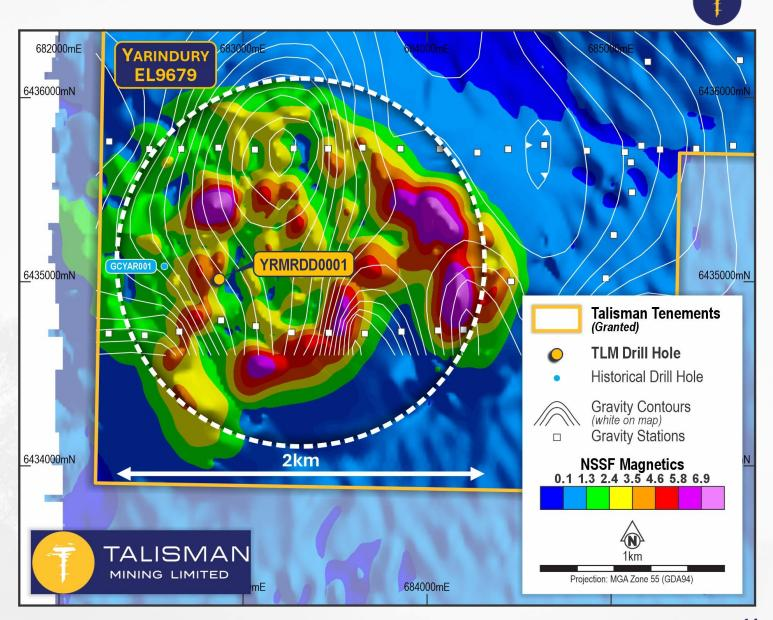


Note 7. ASX:TLM – 6 August 2024

## Macquarie Arc Project NSW Exposure to Tier-1 Cu-Au deposit discovery potential

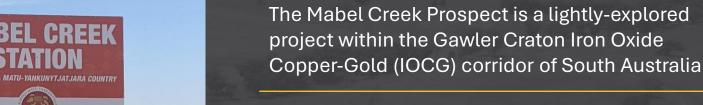
#### Yarindury Cu-Au Project<sup>7</sup>

- Exploration Licence (EL9679)
- Tenure spans Ordovician age Volcanics containing complex deep-seated intrusions
- Previously explored by Newcrest 2017 and Golden Cross 2010
- Coincident gravity-magnetic anomalies on major basin structures
- Newcrest drilling at other targets in area confirmed Ordovician basement
- Detailed magnetic and regional gravity data acquired. Landholder engagement for onground activities complete
- First hole YMRDD0001 completed to 562.7m in post-mineral cover
- New geophysics to map depth of cover before re-commencing drilling



#### **Mabel Creek Project SA**





100%-owned project

Mabel Creek is located approximately 30km west of Coober Pedy in South Australia

Gawler Craton is Australia's premier Copper producing area with Tier 1 production from Olympic Dam (BHP), Carrapateena (BHP) and Prominent Hill (Oz Minerals now BHP)

Recent large discoveries Oak Dam, Emmie Bluff

Native Title and Access confirmed



producing area containing 3 of the

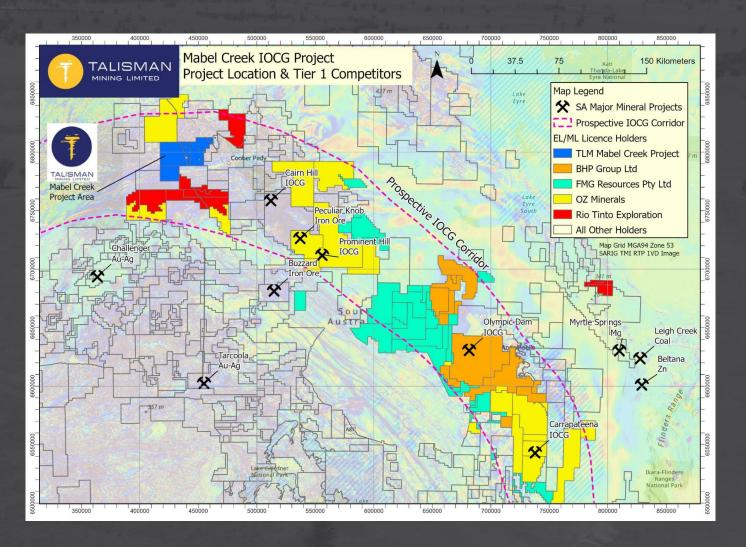
top 5 operating mines



#### Mabel Creek Project SA Exposure to Tier-1 deposit discovery potential

#### **Mabel Creek IOCG Project**

- Project acquisition completion 1,048km<sup>2</sup>, west of Coober Pedy in Gawler Craton
- Project tenements surrounded by tenure held by major mineral companies - BHP, Rio Tinto, FMG
- Regional presence of majors highlights the exploration opportunity for additional significant copper-gold discoveries in the Gawler Craton
- Known copper-gold bearing IOCG deposits and exploration ground held by majors located along an arcuate "Prospective IOCG Corridor"
- Completed Native Title Land Access Agreement

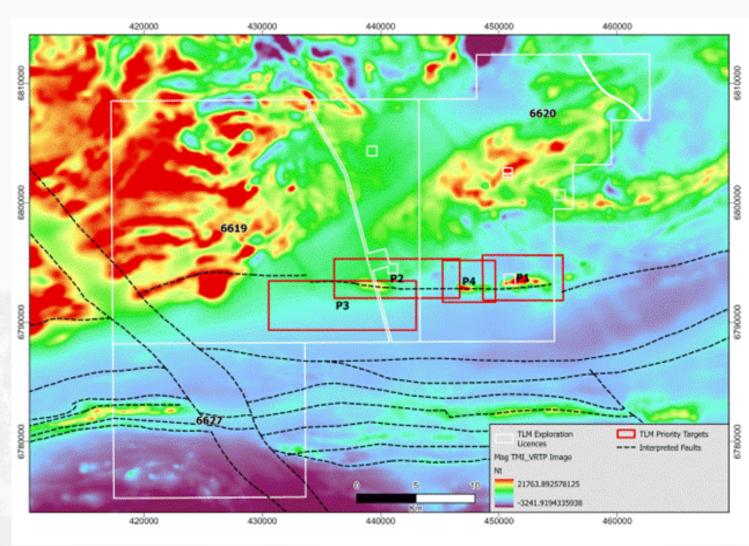




## Mabel Creek Project SA Exposure to Tier-1 deposit discovery potential

#### **Mabel Creek IOCG Project<sup>8</sup>**

- 3 continuous Exploration Licences
- Tenure spans a major deep-seated east-west trending fault system - host to intrusive lithologies including Hiltaba Granite suite
- Recent detailed aeromagnetic data from the GSSA
- Coincident gravity-magnetic anomalies on major faults
- Previous explorers Mammoth, Teck, Vale
- No on-ground exploration activities in the area since 2014
- Detailed magnetics and seismic reflection data acquired and reprocessed by Mitre Geophysics
- Plan to be drill testing 2H CY24



Note 8. ASX:TLM - 30 October 2024

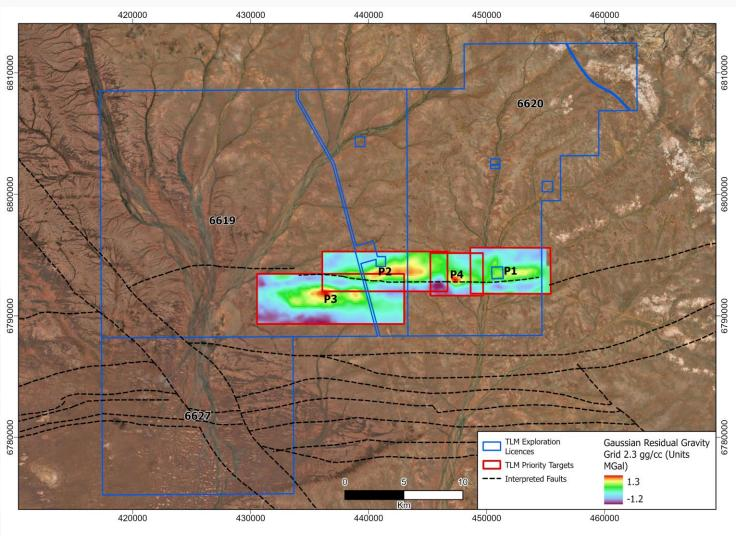


## **Exposure to Tier-1 deposit discovery potential**

#### Mabel Creek IOCG Project<sup>8</sup>

- Tenure spans a major deep-seated east-west trending fault system
- Post-mineral cover across tenure (100m-300m) compared to other deeper areas of the Gawler Craton
- Detailed gravity data acquired, target generation complete, TO engagement for onground activities
- Coincident gravity-magnetic anomalies on major faults highlights several targets
- Plan to be drill test first 4 targets DQ CY24
- Other targets will be refined from the first drill campaign






## Key investment takeaways Highly leveraged to discovery success

#### All the right ingredients

- ✓ Highly prospective tenure across multiple projects in a Tier-1 jurisdiction
- √ Multiple commodity exposure
- √ Focused and experienced team
- ✓ Systematic and methodical exploration approach
- ✓ Two significant discoveries in the first round of deeper, larger target testing
- ✓ Active on-ground exploration
- ✓ Reliable funding ongoing royalty revenue stream + strong cash balance
- ✓ Large scale exploration and development opportunities in
  - ✓ Cobar Basin NSW
  - ✓ Macquarie Arc NSW
  - ✓ Gawler Craton South Australia





#### Contact

Mr Andrew Munckton

Hanaging Director +61 8 9380 4230

info@talismanmining.com.au

Mr Tim Sharp

**Exploration Manager** 

+61 8 9380 4230

info@talismanmining.com.au

talismanmining.com.au





#### **Exploration Results and Exploration Targets**

Information in this presentation that relates to Exploration Results an Exploration Targets is based on, and fairly represents information and supporting documentation complied by Mr Tim Sharp, who is a member of the Australasian Institute of Geoscientists. Mr Sharp is a full-time employee of Talisman Mining Ltd and has sufficient experience which is relevant to the style of mineralisation and types of deposits under consideration and to the activities undertaken to qualify as a Competent Person as defined in the 2012 Edition of the "Australian Code for Reporting of Exploration Results, Mineral Resources and Ore Reserves". Mr Sharp has reviewed the contents of this presentation and consents to the inclusion in this presentation of all technical statements based on his information in the form and context in which they appear.

No new information that is considered material is included in this document. All information relating to exploration results has been previously released to the market and is appropriately referenced in this document. JORC tables are not considered necessary to accompany this document.

The Company confirms that it is not aware of any new information or data that materially affects the Exploration Results information included in this report from previous Company announcements.