

COMPLIANCE STATEMENT



Disclaimer

This investor presentation has been prepared by Armour Energy Limited ACN 141 198 414 (Armour or the Company).

Any material used in this presentation is only an overview and summary of certain data selected by the management of Armour. The presentation does not purport to contain all the information that a prospective investor may require in evaluating a possible investment in Armour nor does it contain all the information which would be required in a disclosure document prepared in accordance with the requirements of the Corporations Act and should not be used in isolation as a basis to invest in Armour. Recipients of this presentation must make their own independent investigations, consideration and evaluation of Armour. Armour recommends that potential investors consult their professional advisor/s as an investment in Armour is considered to be speculative in nature.

This presentation contains "forward looking statements" concerning the financial condition, results of operations and business of Armour. All statements other than statements of fact or aspirational statements, are or may be deemed to be "forward looking statements". Often, but not always, forward looking statements can generally be identified by the use of forward looking words such as "may", "will", "expect", "intend", "plan", "estimate", "anticipate", "continue", "outlook", and "guidance", or other similar words & may include, without limitation, statements regarding plans, strategies and objectives of management, future or anticipated production or construction commencement dates and expected costs, resources or reserves, exploration results or production outputs.

Assumptions

Forward looking statements are statements of future expectations that are based on management's current expectations and assumptions, known and unknown risks and uncertainties that could cause the actual results, performance or events to differ materially from those expressed or implied in these statements. These risks include, but are not limited to price fluctuations, actual demand, currency fluctuations, drilling and production results, commercialisation reserve estimates, loss of market, industry competition, environmental risks, physical risks, legislative, fiscal and regulatory developments, economic and financial market conditions in various countries and regions, political risks, project delay or advancement, approvals and cost estimates.

Statements in this presentation are made only as of the date of this presentation unless otherwise stated & the information in this presentation remains subject to change without notice. Reliance should not be placed on information or opinions contained in this presentation. To the maximum extent permitted by law, Armour disclaims any responsibility to inform any recipient of this presentation on any matter that subsequently comes to its notice which may affect any of the information contained in this document and presentation and undertakes no obligation to provide any additional or updated information whether as a result of new information, future events or results or otherwise.

No representation or warranty, express or implied, is made as to the fairness, accuracy, completeness or correctness of the information, opinions or conclusions contained in or derived from this presentation or any omission from this presentation or of any other written or oral information or opinions provided now or in the future to any person. To the maximum extent permitted by law, neither Armour nor, any affiliates, related bodies corporate and their respective officers, directors, employees, advisors and agents (Relevant Parties), nor any other person, accepts any liability as to or in relation to the accuracy or completeness of the information, statements, opinions or matters (express or implied) arising out of, contained in or derived from this presentation or any omission from this presentation or of any other written or oral information or opinions provided now or in the future to any person

Competent Persons Statement

Statements in this presentation as to gas and mineral resources has been compiled from data provided by Armour's Chief Operating Officer, Mr Michael Laurent. Mr Laurent's qualifications include being a professionally registered engineer in both Australia and Canada, has over 20 years of diverse oil and gas industry experience and has successfully held various senior managerial and GM positions. His career spans a number of sectors and includes expertise in reservoir, drilling, facilities, production and operations with particular emphasis on resource and business development. Experience is underpinned with strong strategic, commercial and technical acumen in both conventional and unconventional reservoirs. Prior to joining Armour Energy, Michael successfully held a variety of domestic and international technical leadership appointments. Most recently he worked for Santos where he was responsible for managing Cooper Basins oil and gas appraisal/development wells and field optimisation initiatives from inception through to approval and implementation. Mr Laurent has sufficient experience that is relevant to Armour's reserves and resources to qualify as a Reserves and Resources Evaluator as defined in the ASX Listing Rules. Mr Laurent has consented to the inclusion in this report of the matters based on his information in the form and context in which it appears.

Authorization

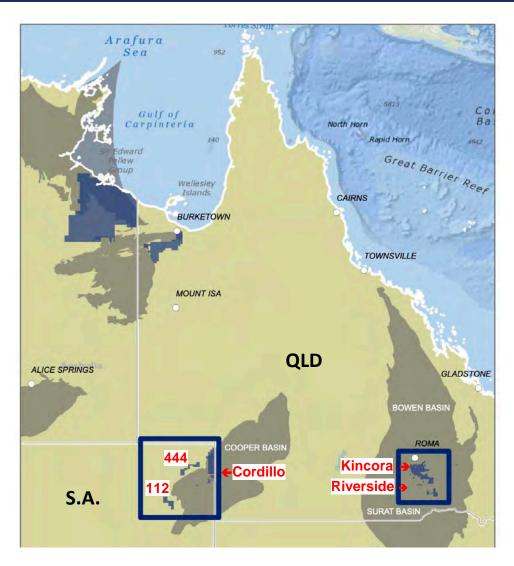
This presentation and announcement has been authorized by the Board of Directors of Armour Energy Limited.

AGENDA - JOINT VENTURE / FARM-IN OPPORTUNITIES



Location of the opportunities;

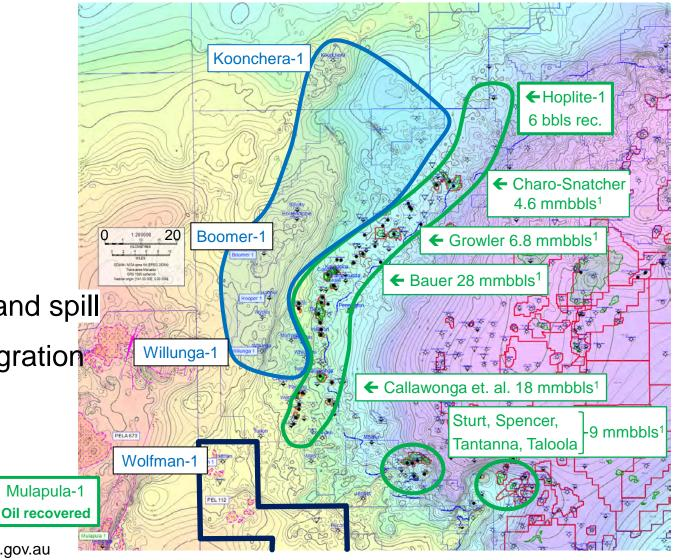
- Cooper Basin, South Australia
 - PEL 112
 - PEL 444
 - Acrasia-Cordillo fairway PRL's
- Surat Basin
 - Riverside Block
 - Kincora next phase, 3D seismic



COOPER-EROMANGA BASIN - WESTERN FLANK OIL FAIRWAY



- Results 1999 2020
 - √ 69 mmbbls oil produced¹
 - √ Large 2P reserve
- Extending the proven trend.
 - X Updip westwards, failure
 - Southern extent migration and spill
 - Northern extent primary migration



WESTERN FLANK EXTENSION



X Updip westwards; prediction matches observed failure

Southern extent modelled;

Positive correlation and prediction of Wolfman-1 dry, Mulapula-1 oil

Enhances attractiveness of the only structures with robust relief mapped in the area

Northern extent extent modelled;

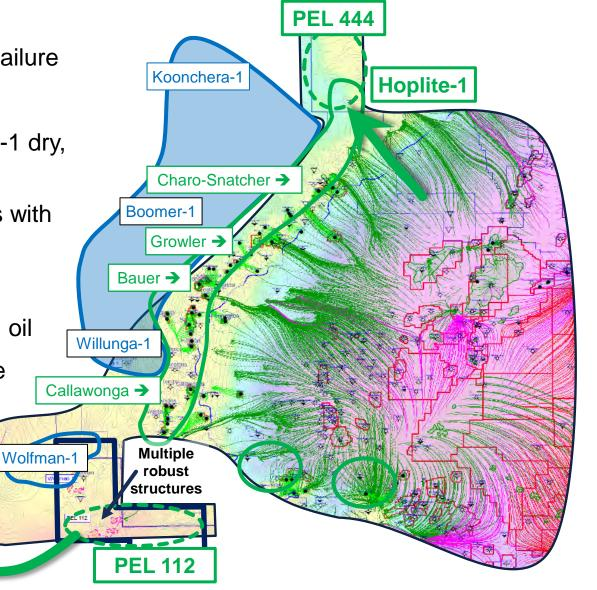
Positive correlation and prediction of Hoplite-1 oil

Mulapula-1

Oil recovered

> Failed wells attributable to lack of valid closure

Modelled charge
-- Oil
-- Wet Gas
-- Dry Gas



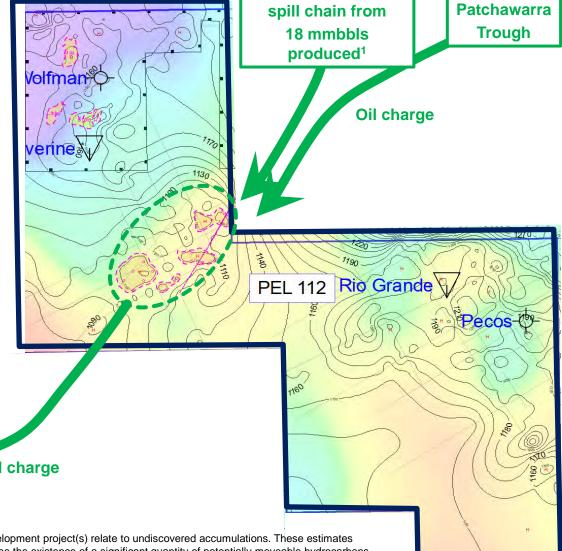
PEL 112 – ON TREND WITH DISCOVERIES



- Underexplored
 - Wolfman failure is explained
 - Oil recovered at Mulapula-1
- Targets
 - Multiple robust closures on 2D mapping
 - Closure areas from 1 to 6 km²
 - Namur and Hutton reservoir targets
 - On predicted oil charge pathway and spill chain
 - Best estimate of prospective group, 5 to 10 mmbbls Estimated Ultimate Recovery (**EUR**)²

Mulapula-1 Oil recovered

Oil charge



¹ Source SA Government, PEPS SA database www.peps.sa.gov.au

^{2.} Cautionary statement: The estimated quantities of petroleum that may potentially be recovered by the application of a future development project(s) relate to undiscovered accumulations. These estimates have both an associated risk of discovery & a risk of development. Further exploration appraisal & evaluation is required to determine the existence of a significant quantity of potentially moveable hydrocarbons

PEL 444 – GO NORTH!



1:100000

Hoplite-1

Recovered

6 bbls oil²

Sparta

mmorta

Structural Traps with anomalies

Wheatsheaf, 1.5 km², ~ 1.4 mmbbls¹


Baikal West, 0.7 km², ~0.9 mmbbls¹

Lead A, 2.6 km² ~2.4 mmbbls¹

Stratigraphic, Snatcher lookalikes

Lead B, 2.3 km², ~2.1 mmbbl¹

Lead C, 1.1 km², ~1.0 mmbbl¹



TWT Structure Westbourne Fm. Wheatsheaf Baikal West Baikal-1 C Baikal-1 C

Location location

Model predicts charged extension of proven oil trend

Oil recovered at Hoplite-1, validates model—

Baikal-1 and other failures; not on valid structures,

Robust closures

- Mapped on 3D, ready to drill
- Anomalies identify trapped oil
- Upside northwards, acquire 3D

¹ Best estimate, OOIP. Cautionary statement: The estimated quantities of petroleum that may potentially be recovered by the application of a future development project(s) relate to undiscovered accumulations.

These estimates have both an associated risk of discovery & a risk of development. Further exploration appraisal & evaluation is required to determine the existence of a significant quantity of potentially moveable hydrocarbons.

² Source: Hoplite-1 Well Completion Report, South Australian Department for Energy and Mining - Energy Resources, https://www.petroleum.sa.gov.au/data-centre/well-data

COMPELLING COOPER BASIN POSITION



- Large acreage position
- High exploration success rates adjacent
- Structural and stratigraphic potential
- Lightly explore
- Extensive well and seismic database
- Charge model extends proven fairways

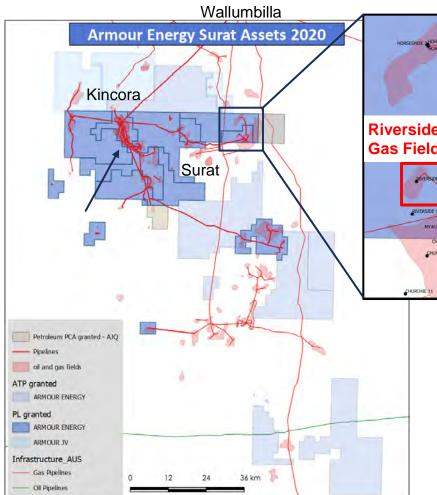
Armour Licences Application Licence ≼ 800 km² Cordillo 3D Cuisinier √ James, Keleary, Acrasia, Oilfields Available **Paning** ← Prospects & Leads Oil in Hoplite well Paning Gas Under Discovery [™]available **Discussion** Leads and modelled hydrocarbon charge

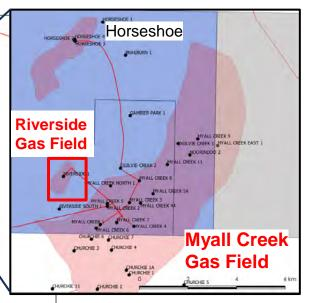
Source: NGMA Cooper-Eromanga Basins Study, Basement (Z) time. Geodetic GDA94

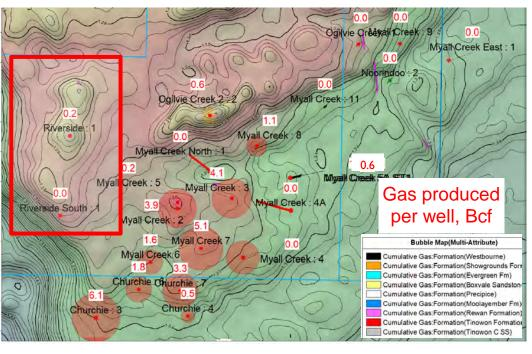
Available

SURAT BASIN – MYALL CREEK & RIVERSIDE GAS FIELDS









Reservoirs at Myall Creek;

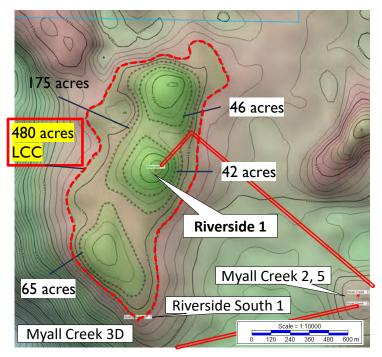
- **Tinowon A** developed, produced **~20 Bcf** to 2020
- Advanced wireline logging and petrophysical re-evaluation indicates significant <u>bypassed</u>
 pay in Permian and Triassic reservoirs

RIVERSIDE FIELD – LOW RATE, 19 BCF 1 UPSIDE



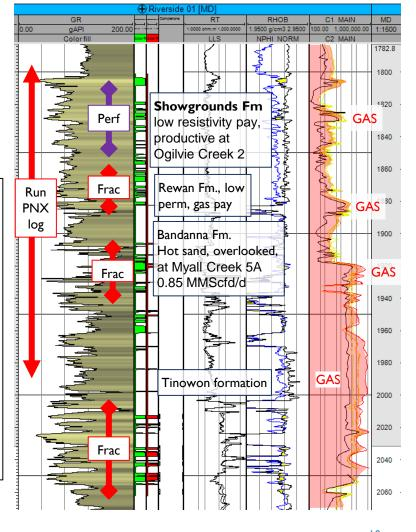
Riverside 1, June 1997 targeting the Tinowon formation.

- Material Balance indicates 2.5 Bcf OGIP ¹ at Riverside-1
- Tight, low resistivity gas pay, 0.1 to 1+ mD
- Damaged, over-pressured Tinowon C
- Excellent frac-stim candidate
- Large 480 acres structure, with follow up drilling opportunities
- Mapped on 3D seismic



Opportunities for farminee

- 1. Pulsed Neutron (PNX) log to confirm saturations
- 2. Fracture stimulation targeting:
 - Showgrounds / Rewan
 - Bandanna Fm
 - Tinowon C sand 16 Bcf ¹
- Already connected, rapid pay-out is anticipated
- 3. **Drill Riverside step-out** well to accelerate gas
- Targeting whole field P10 estimate 19 Bcf EUR¹



¹ Cautionary statement: The estimated quantities of petroleum that may potentially be recovered by the application of a future development project(s) relate to undiscovered accumulations.

These estimates have both an associated risk of discovery & a risk of development. Further exploration appraisal & evaluation is required to determine the existence of a significant quantity of potentially moveable hydrocarbons.

UNLOCKING VALUE – SIMILAR GEOLOGY - 3D SEISMIC

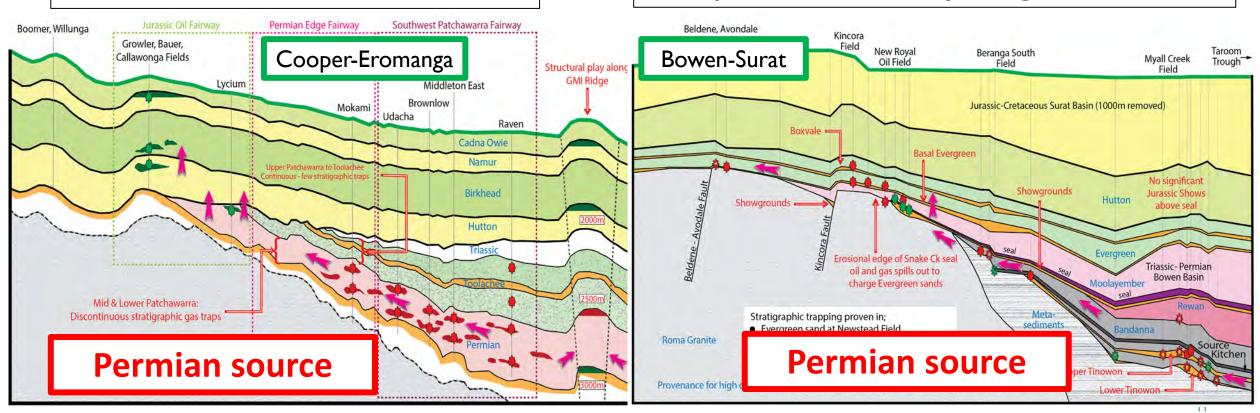
Cooper-Eromanga, Western Flank

- 2500 km² 3D seismic, 90% of west flank
- 69 mmbbls¹ produced
- Very high success rate

¹ Source: SA Government, PEPS SA database, www.peps.sa.gov.au

Kincora to Myall Creek analogy

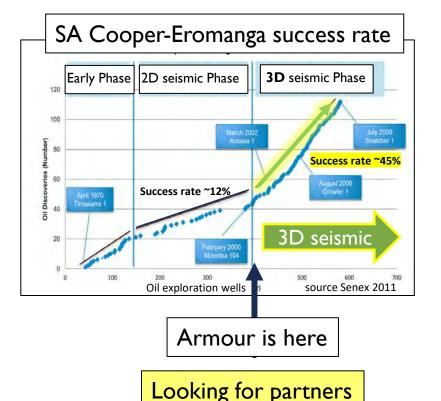
- Existing 3D seismic over fields, ~5% of acreage
- 32 MMbboe produced to date
- 800 km² 3D seismic in planning to unlock value
- > Acquire 3D, reveal multiple targets

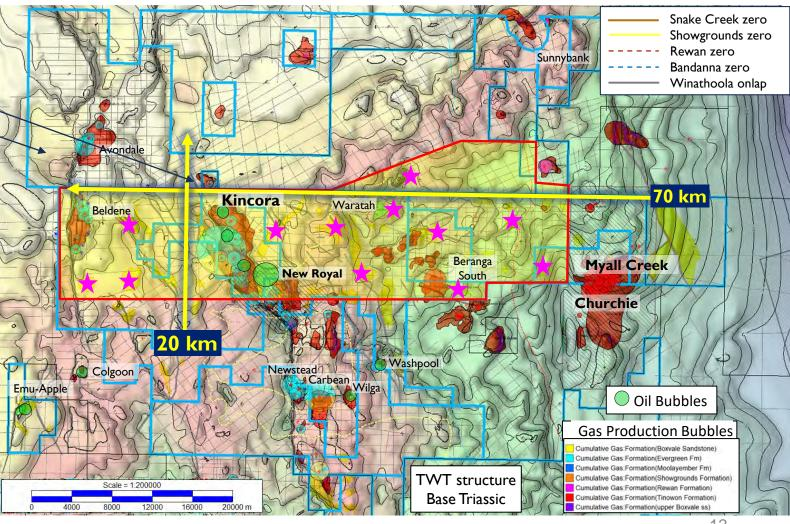


EXPLORATION POTENTIAL - MATERIAL OPPORTUNITY

Armour

- Multiple proven reservoir-seal pairs
- Stratigraphic trapping ubiquitous
- Producing infrastructure, gas plant -
- Sparse 2D seismic 1-2 km spacing
- Ripe for 3D seismic, ~800 km²







For more information contact:

Nick Mather, Executive Chairman Brad Lingo, Chief Executive Officer 07 3303 0680