# **Great Western**

Exploration

ASX:GTE

# DRILLING GIANT TRANSFORMATIONAL TARGETS

**INVESTOR PRESENTATION** 

NOVEMBER 2023

### **CORPORATE SUMMARY**



#### BOARD & MANAGEMENT

**KEVIN SOMES** Non-Executive Chairman

SHANE PIKE Managing Director

**ROSS WILLIAMS** Non-Executive Director

#### GREY EGERTON-WARBURTON Non-Executive Director

TONY WALSH Company Secretary

#### CAPITAL STRUCTURE



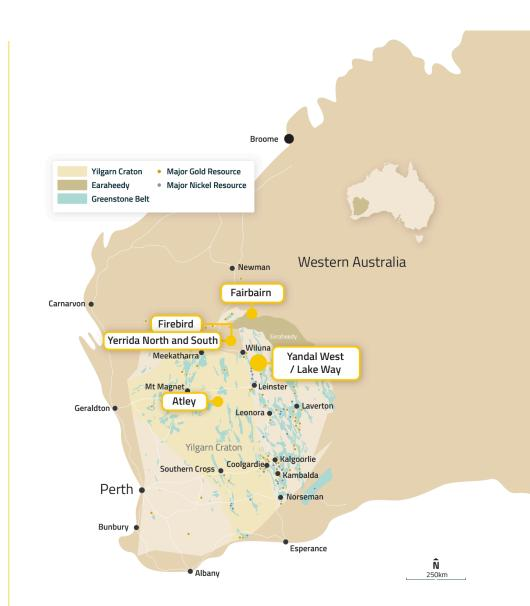
**\$0.04** Share price @ 20/11/2023

**\$2.0M**<sup>1</sup> Cash

> **\$10.1M** Market capitalisation @ 20/11/2023

3 **10,200,000** Options on issue<sup>2</sup>

1. As at 30 September 2023. 2. 1.2M 29 December 2023 31¢ ESOP options, 2.75M 31 March 2024 37¢ ESOP options, 1.25M 31 March 2024 52¢ ESOP options and 5M unlisted 20/5/27 ZEPO incentive options.





### **INVESTMENT HIGHLIGHTS**

#### **GREAT WESTERN EXPLORATION (ASX: GTE) - DRILLING GIANT TRANSFORMATIONAL TARGETS**



#### LARGE LAND HOLDING IN PREMIER REGION

- Over 5,000km<sup>2</sup> of tenure in proven fertile geological belts.
- Greenfields exploration projects within world class yet underexplored, West Australian mineral districts .

#### HIGHLY PROSPECTIVE DRILLING TARGETS

- Upcoming drilling at four high-priority targets to generate continuous news flow:
  - 1. Yerrida North Oval & Oval South.
  - 2. Firebird.
  - 3. Fairbairn.
  - 4. Yandal West Barwidgee Fault.

#### LEVERAGED TO DISCOVERY SUCCESS

- Technically disciplined regional field programs.
- Very low corporate overheads and administration costs: over 70% of funds go into the ground.
- Supportive major shareholders and tight capital structure: GTE highly leveraged to exploration success.

z

## **GREAT WESTERN PROJECT OVERVIEW**

#### FOUR PRIORITY PROJECTS

#### 1. YERRIDA NORTH PROJECT (COPPER-GOLD)

Giant transformational Oval and Oval South Winu Style intrusive related copper-gold targets.

#### 2. FIREBIRD PROJECT (GOLD)

Significant results received from maiden RC drilling programme, with results open up to two kilometres

#### **3. FAIRBAIRN PROJECT (COPPER)**

Large De Grussa style VHMS targets defined from Fixed Loop Electromagnetic Survey, within 80-190m from surface.

#### 4. BARWIDGEE FAULT AT YANDAL WEST PROJECT (GOLD)

Significant high-grade results from Archean Greenstone, which are open up to two kilometres south and 650m north.





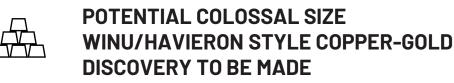
### YERRIDA NORTH COPPER-GOLD PROJECT

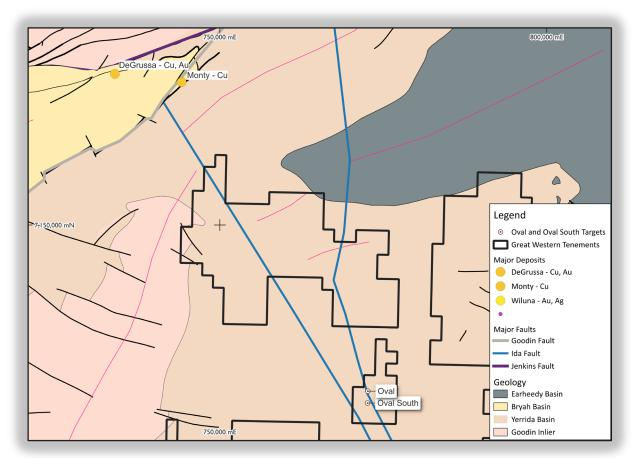


### TWO GIANT COPPER-GOLD TARGETS IDENTIFIED: OVAL AND OVAL SOUTH

### **OVERVIEW**

- Coincident gravity and electromagnetic (EM) anomalism.
- Located on major crustal scale mantle tapping fault.
- Deep magnetic anomalism adjacent; interpreted to represent buried intrusion feeding mineral system.
- Favourable stratigraphy for **intrusive related copper**gold deposit formation.

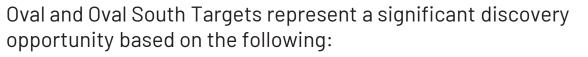




Location of the Oval and Oval South Targets and Great Western Tenements within the Yerrida Basin, and proximity to the DeGrussa and Monty Deposits in the nearby Byrah Basin

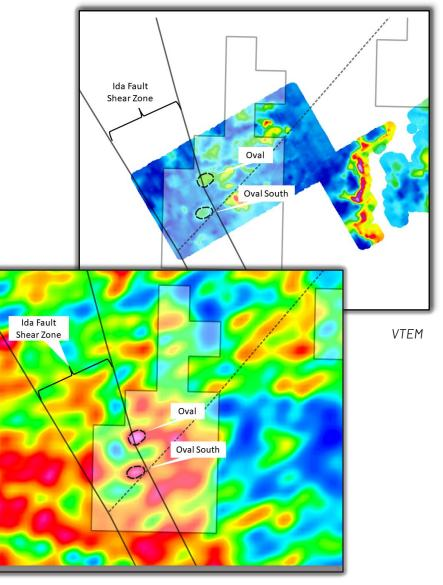
## YERRIDA NORTH - OVAL AND OVAL SOUTH

### WINU/HAVERION STYLE INTRUSIVE RELATED COPPER-GOLD MINERALISATION INTERPRETED TARGETS



- **Co-incident gravity and EM anomalies** potentially representing obscured metal rich sulphide mineralisation.
- **Co-incident magnetic anomalism** representing a deep intrusive providing mineralised fluids and heat source heat and fluid "engine" for mineral system.
- **Favourable stratigraphy** for intrusive related copper-gold mineral systems.
- **Proximity to the crustal scale Ida Fault** a proven fertile conduit for metal rich mantle fluids and **position of Oval and Oval South** within an east-west intrusive corridor – potential zone of weakened crust makes an **ideal trap site for metal accumulation**.
- Potential colossal discovery to be made.





G R E

 $\triangleright$ 

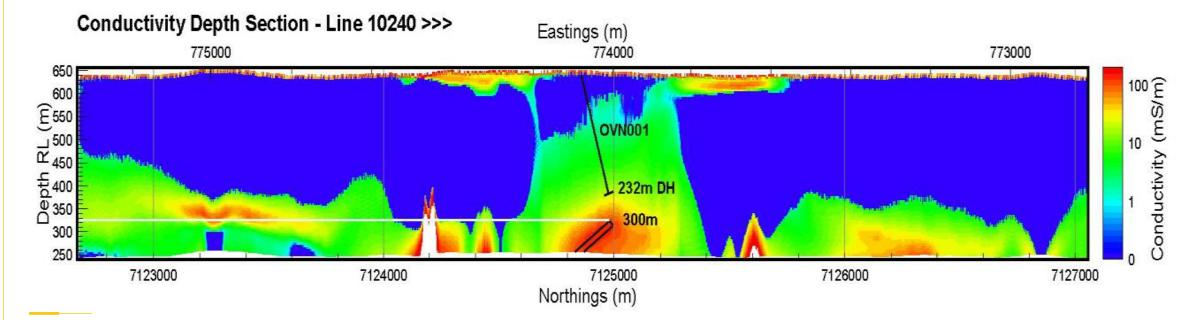
≶

### YERRIDA NORTH - OVAL AND OVAL SOUTH



#### LARGE MODELLED CONDUCTOR - TO BE EFFECTIVELY DRILL TESTED

- Oval target originally defined by Rio Tinto TEMPEST electromagnetic (EM) 1990s survey; drilling failed to intersect the conductor.
- 2010 VTEM survey defined the top of target at 300m (below previous drill-hole).
- VTEM represents a compelling discovery target.
- Great Western is in the process of completing access approvals for drilling.



### FAIRBAIRN COPPER PROJECT



#### THREE LARGE DEGRUSSA-STYLE COPPER TARGETS DEFINED

100% owned, large 960km<sup>2</sup> strategic land position within the Yilgarn Craton



ר היי א

#### THREE LARGE BEDROCK CONDUCTORS IDENTIFIED

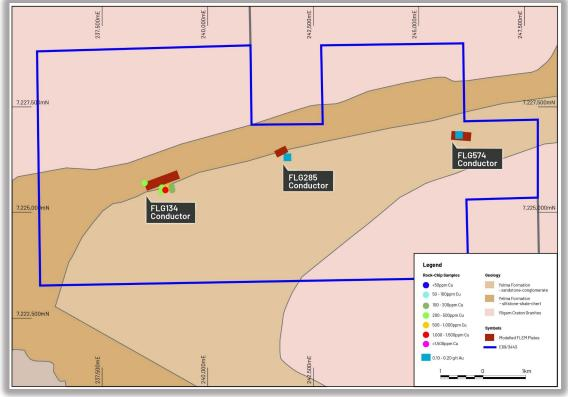
Modelling of a Fixed- Loop Electromagnetic (FLEM) survey identified three isolated and discrete bedrock conductors.

#### DEGRUSSA-STYLE COPPER DRILL TARGETS

Analysis of geological and anomalous surface sample results interprets conductors represent blind De Grussa Style VHMS mineralisation targets.

#### **DRILLING TO COMMENCE IN Q1 2024**

Great Western plans to drill test these targets in March 2024, once final access approvals are in place.



Plan location of modelled FLEM conductors FLG134, FLG285, and FLG574.

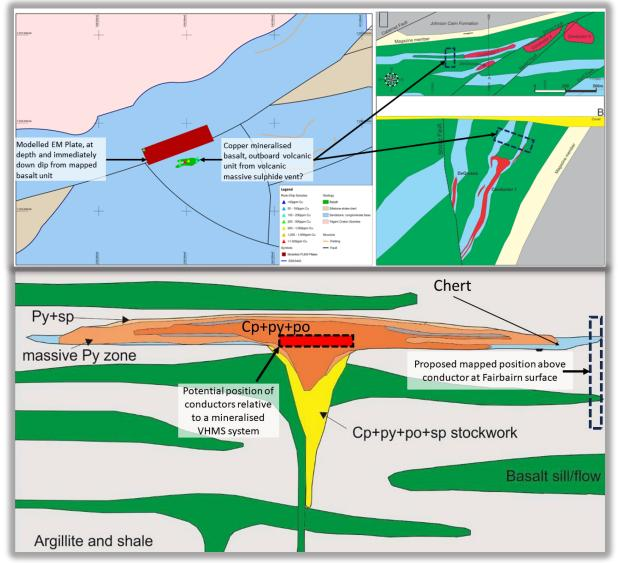
G

### FAIRBAIRN COPPER PROJECT



# **3 BEDROCK CONDUCTORS IDENTIFIED**

- Conductors were modelled between 80 190m below surface.
- The FLEM data displayed exponential conductivity decay; interpreted to be potential sulphide mineralisation.
- Rock-chip sampling of the up-dip projection of conductors returned anomalous copper (peak result 0.19% Cu) and gold assays (0.15g/t and 0.12g/t)
- Geological mapping concluded stratigraphic position of conductors represent a De Grussa style VHMS copper-gold targets.



Proposed position of mapped units at Fairbairn and defined EM conductor relative to schematic VHMS mineralised system (after Hawke, 2016)

Refer to GTE ASX Announcement 26 September 2023: LINK

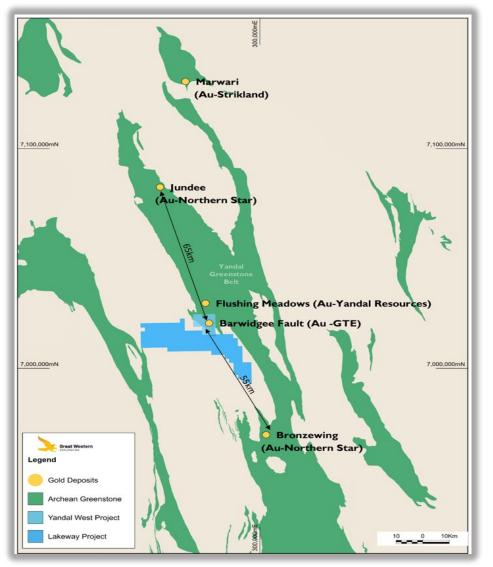
# **BARWIDGEE FAULT – YANDAL WEST GOLD PROJECT**



#### PROOF OF CONCEPT DRILLING RETURNED HIGH-GRADE ASSAYS - RESULTS OPEN UP TO 2 KILOMETRES

#### **OVERVIEW**

- Proof of concept drilling of four holes completed testing fertility of Barwidgee Fault.
- Significant results returned from drill-hole 23YWRC023 :
  - 4m @ 9.00g/t Au from 39m, and
  - 7m @ 1.02g/t Au from 23m.
- Barwidgee Fault: hosted by the Yandal Greenstone Belt and situated halfway between multi-million-ounce deposits Bronzewing and Jundee.
- Results confirm the fault's potential to host major gold mineralisation.
- Significant results open up to two kilometres to the south and 650m to the north.



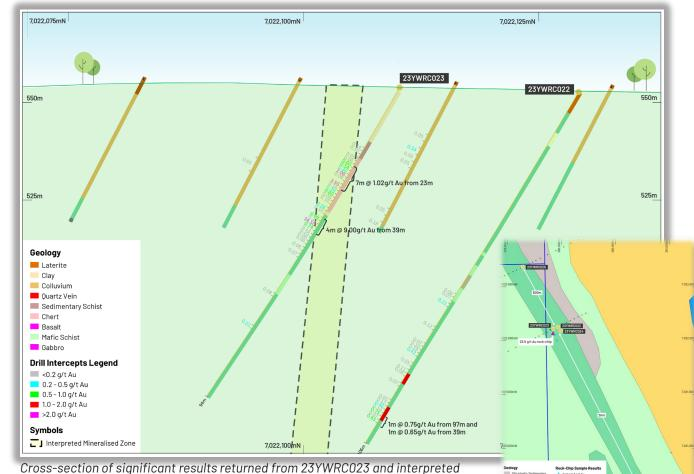
Location of the Yandal West Project in relation to the Jundee and Bronzewing Gold Deposits

## **BARWIDGEE FAULT – YANDAL WEST GOLD PROJECT**



#### **DRILLING PLANNED TO FOLLOW UP HIGH-GRADE GOLD RESULTS**

- Mineralisation interpreted to dip steeply to the west.
- Orientation of mineralisation not effectively tested by legacy RAB holes.
- Three of the four proof of concept holes likely missed mineralised zone.
- Significant results open up to two kilometres.
- Further drilling to test the southern and north extents of structure planned early 2024.



mineralised zone



Location of significant assays from 23YWRC023 and high-grade rockchip sample.

## FIREBIRD GOLD PROJECT

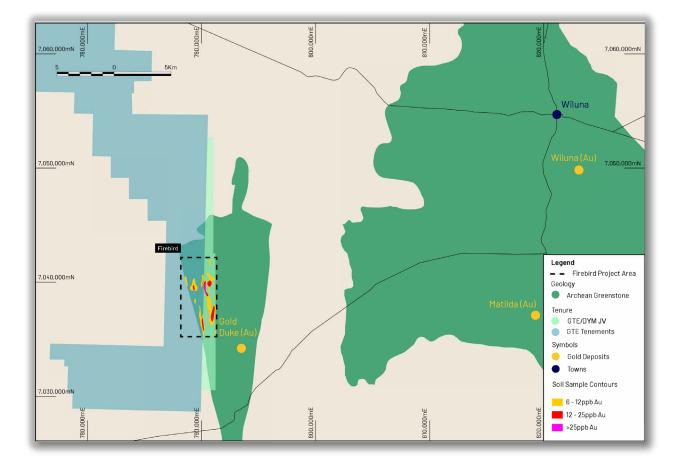
(GTE 100% and 80%\*)





#### MAIDEN RC PROGRAMME RETURNED SIGNFICANT ASSAYS: RESULTS OPEN UP TO 2KM

- Extensive 3.7km x 450m soil anomalism, 2.5km west of Western Gold's multiple mineral resources reported to the JORC 2012 Code.
- Hosted by Archean Greenstone.
- Aircore drilling through shallow cover and oxidation confirmed anomalism insitu.
- Maiden RC Programme returned significant results, interpreted to have tested fringes of mineralised gold system.
- Very broad spaced drilling, results open up to two kilometres.



Location of the Firebird Project, with the location of the Gold Juke JORC 2012 standard resources located east of the Firebird Project.

Refer to GTE ASX Announcement 19 September 2023: <u>LINK</u>

## FIREBIRD GOLD PROJECT

(GTE 100% and 80%\*)

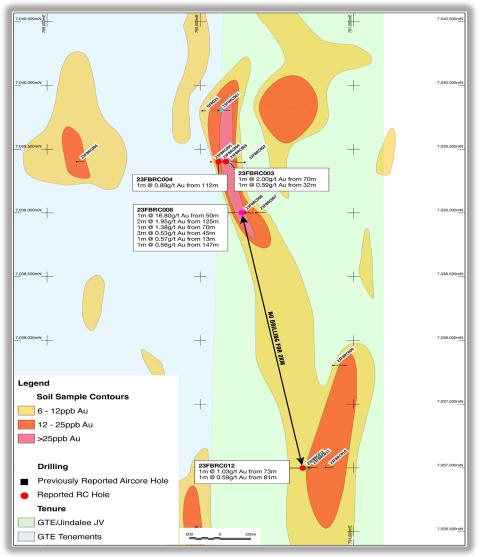
### DRILLING INTERPRETED TO HAVE BEEN HIT THE FRINGES OF A POTENTIALLY LARGE GOLD MINERALISED SYSTEM

- RC drill assay results received included: **1m @ 16.8g/t Au** from 50m (23FBRC008), **1m @ 2.00g/t Au** from 70m (23GBRC003), and **2m @ 1.95g/t Au** from 125m.
- Highest assay results clustered on the southern end of highest soil anomalism; open two kilometres south.
- Multiple intercepts received for 23FCRC008 are are interpreted to have drilled the fringes of a potentially large gold mineralised system.



### FOLLOW UP AIRCORE DRILLING NOW UNDERWAY





Location of reported drill-holes relative to previously reported aircore drilling, overlaid on previously reported extensive soil anomalism. Note the significant gap in drilling between the significant intercepts of drillholes 23FBRC008 and 012.

### **INVESTMENT SUMMARY**

#### DRILLING GIANT TRANSFORMATIONAL TARGETS



G

RΕΑ

T W

ш

 $\neg$ 

E R

z

Ρ

0

R

Þ

z

### WORLD CLASS TENURE PRIMED FOR DISCOVERY

Large land position within prolific regions of Western Australia

### 4 HIGHLY PROSPECTIVE TARGETS TO BE DRILLED IMMINENTLY

- Yerrida North Oval & Oval South
- Firebird
- Fairbairn
- Yandal West Barwidgee Fault

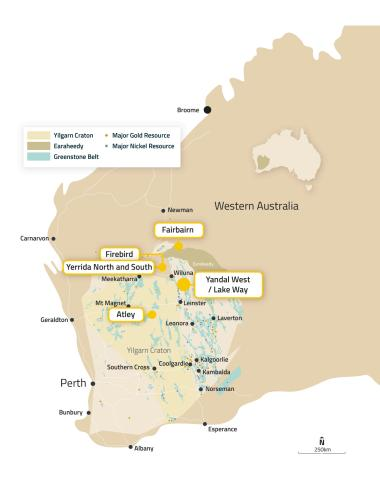
### OUTSTANDING SHARE REGISTER

Board, management, and cornerstone shareholders >50%



Disciplined expenditure ensures majority of funds allocated to inground exploration







#### GREATWESTERNEXPLORATION.COM.AU

# CONTACT

Shane Pike Managing Director shane@greatwestern.net.au

Investor & Media Enquiries: dannika@investability.com.au

Level 2, 160 St Georges Terrace, Perth WA +61 8 6311-2852 enquiries@greatwestern.net.au greatwestern.net.au

### ASX:GTE DISCLAIMER



This presentation has been prepared by Great Western Exploration Ltd ("GTE" or the "Company"). It should not be considered as an offer or invitation to subscribe for or purchase any securities in the Company or as an inducement to make an offer or invitation with respect to those securities. No agreement to subscribe for securities in the Company will be entered into on the basis of this presentation. It is not to be distributed to third parties without the consent of GTE.

This presentation contains forward-looking statements and projected drilling schedules that are not based on historical fact, including those identified by the use of forward-looking terminology containing such words as "believes", "may", "will", "estimates", "continue", "anticipates", "intends", "expects", "schedule", "program", "potential" or the negatives thereof and words of similar import.

Management of GTE cautions that these forward-looking statements are subject to risks and uncertainties that could cause actual events or results to differ materially from those expressed or implied by the statements. Management believes that the estimates are reasonable but should not unduly be relied upon.

GTE makes no representation, warranty (express or implied), or assurance as to the completeness or accuracy of these projections and, accordingly, expresses no opinion or any other form of assurance regarding them. Management does not intend to publish updates or revisions of any forward-looking statements included in this document to reflect GTE's circumstances after the date hereof or to reflect subsequent market analysis.

By its very nature mineral exploration is a high-risk business and is not suitable for certain investors. GTE securities are speculative. Potential investors should consult their stockbroker or financial advisor. There are a number of risks, both specific to GTE and of a general nature which may affect the future operating and financial performance of GTE and the value of an investment in GTE including and not limited to economic conditions, stock market fluctuations, gold, copper and silver price movements, regional infrastructure constrains, securing drilling rigs, timing of approvals from relevant authorities, regulatory risks, risks to title, operational risks, reliance on key personnel and foreign currency fluctuations.

You should not act or refrain from acting in reliance on this presentation material. This overview of GTE does not purport to be all inclusive or to contain all information which its recipients may require in order to make an informed assessment of the Company's prospects. You should conduct your own investigation and perform your own analysis in order to satisfy yourself as to the accuracy and completeness of the information, statements and opinions contained in this presentation before making any investment decision.

#### **COMPETENT PERSONS STATEMENT**

The information in this report that relates to Exploration Results, Mineral Resources or Ore Reserves is based on information compiled by Mr. Shane Pike who is a member of the Australian Institute of Mining and Metallurgy. Mr. Pike is an employee of Great Western Exploration Limited and has sufficient experience which is relevant to the style of mineralisation and type of deposit under consideration and to the activity which he is undertaking to qualify as a Competent Person as defined in the 2012 Edition of the 'Australasian Code for Reporting of Exploration Results, Mineral Resources and Ore Reserves'. Mr. Pike consents to the inclusion in the report of the matters based on his information in the form and context in which it appears.

The information in this report that relates to the Company's Exploration Results is a compilation of Results previously released to ASX by Great Western Exploration (22/05/2023, 19/09/2023, 26/09/2023, 5/10/2023, and 4/11/2023) Mr. Shane Pike consents to the inclusion of these Results in this report. Mr. Pike has advised that this consent remains in place for subsequent releases by the Company of the same information in the same form and context, until the consent is withdrawn or replaced by a subsequent report and accompanying consent. The Company confirms that it is not aware of any new information or data that materially affects the information included in the original market announcements continue to apply and have not materially changed. The Company confirms that the form and context in which the Competent Person's findings are presented have not been materially modified from the original market announcements.

#### **IMPORTANT NOTICE**

This Presentation does not constitute an offer to acquire or sell or a solicitation of an offer to sell or purchase any securities in any jurisdiction. In particular, this ASX Presentation does not constitute an offer, solicitation or sale to any U.S. person or in the United States or any state or jurisdiction in which such an offer, tender offer, solicitation or sale would be unlawful. The securities referred to herein have not been and will not be registered under the United States Securities Act of 1933, as amended (the "Securities Act"), and neither such securities nor any interest or participation therein may not be offered, or sold, pledged or otherwise transferred, directly or indirectly, in the United States or to any U.S. person absent registration or an available exemption from, or a transaction not subject to, registration under the United States Securities Act of 1933.